AGENDA

A regular meeting of the Mayor and City Council of the City of Waxahachie, Texas to be held in the Council Chamber at City Hall, 401 S. Rogers on *Monday, March 1, 2021 at 7:00 p.m.*

Council Members: David Hill, Mayor, Council Member Place 1 Mary Lou Shipley, Mayor Pro Tem Chuck Beatty, Council Member Melissa Olson, Council Member Place 3 Doug Barnes, Council Member Place 2

- 1. Call to Order
- 2. Invocation
- 3. Pledge of Allegiance and Texas Pledge of Allegiance
- 4. *Public Comments:* Persons may address the City Council on any issues. This is the appropriate time for citizens to address the Council on any concern whether on this agenda or not. In accordance with the State of Texas Open Meetings Act, the Council may not comment or deliberate such statements during this period, except as authorized by Section 551.042, Texas Government Code.

5. Consent Agenda

All matters listed under Item 5, Consent Agenda, are considered to be routine by the City Council and will be enacted by one motion. There will not be separate discussion of these items. Approval of the Consent Agenda authorizes the Mayor/City Manager to execute all matters necessary to implement each item. Any item may be removed from the Consent Agenda for separate discussion and consideration by any member of the City Council.

- a. Minutes of the City Council meeting of February 15, 2021
- b. Minutes of the City Council briefing of February 15, 2021
- c. Minutes of the City Council meeting of February 18, 2021
- d. Minutes of the City Council briefing of February 18, 2021
- e. Minutes of the City Council meeting of February 22, 2021
- f. Minutes of the City Council briefing of February 22, 2021
- g. Event application for St. Jude Car Show on October 2, 2021
- h. Event application for 2021 Junk in the Trunk dates
- i. Authorizing Funding from Park Dedication Fees for Additional Costs Associated with Chapman Park and Lions Park Restrooms
- j. Ratify funding recommendations from TIRZ meeting of February 23, 2021
- Consider request by Marshall Patton, KFM Engineering & Design, for a Plat of Buffalo Ridge, Phase 6, for 177 lots, being 55.5859 acres situated in the W Dunn Survey, Abstract 303, and the W Calder Survey, Abstract 235 (Property ID 264869) – Owner: GRBK EDGEWOOD LLC (SUB-4-2021)
- 7. *Consider* request by Chad Crawford, Brittain and Crawford, for a Plat of Garden Valley Addition for 1 lot, being 11.871 acres situated in the JB & Ann Adams Survey, Abstract 5 (Property ID 242239) – Owner: GARDEN VALLEY APARTMENTS LLC (SUB-5-2021)

- 8. *Public Hearing* on a request by Michael Head, Kosmos Solar, for a Specific Use Permit for Rooftop Solar Panel System use within a Single Family-2 zoning district, located at 203 Shetland Court (Property ID 267630) – Owner: MATTHEW J & NICHOLE L CANUTE (ZDC-6-2021)
- 9. *Consider* proposed Ordinance approving ZDC-6-2021
- 10. *Public Hearing* on a request by Islam Diab, ADTM Engineering & Construction Corp., for a Zoning Change from a General Retail and Planned Development-Single Family Residential-3 zoning district to Planned Development-General Retail, located at the SW corner of Farley Street at Highway 287 (Property ID 181802) - Owner: KSAM LLC (ZDC-186-2021)
- 11. *Consider* proposed Ordinance approving ZDC-186-2021
- 12. *Public Hearing* on a request by Ed Fleming, Walton Global Holdings, LTD, for a Zoning Change from a Future Development and Planned Development (Ordinance #2330) zoning district to a Planned Development-Mixed Use Residential (MUR) with Concept Plan, located South of FM 875, West of I-35, North of FM 1446, and East of Lone Elm Road (Property IDs 182520, 264568, 263786, 192306, 234203, 179534, 187960, 179468) Owner: WALTON TEXAS LP (ZDC-7-2021)
- 13. *Consider* proposed Ordinance approving ZDC-7-2021
- 14. *Public Hearing* on amending the guidelines and criteria (policy) for governing Economic Development
- 15. *Consider* proposed Resolution amending the guidelines and criteria (policy) for governing Economic Development
- 16. *Consider* proposed Resolution approving submission of a Staffing for Adequate Fire & Emergency Response (SAFER) Grant
- 17. *Consider* proposed Ordinance amending Chapter 9, Section 9-3 and adding Section 9-27 Establishing a Fee Schedule for Cemetery Plots and Related Cemetery Fees, and Establishing Columbarium Niche Prices and approving Addition of Permanent Marker Rule
- 18. *Consider* authorizing professional engineering services with Plumber Associates, Inc. for the Howard Road Water Treatment Plant High Service Pump Number 5 Capital Improvement Project
- 19. Comments by Mayor, City Council, City Attorney and City Manager
- 20. Adjourn

The City Council reserves the right to go into Executive Session on any posted item. This meeting location is wheelchair-accessible. Parking for mobility-impaired persons is available. Any request for sign interpretive services must be made forty- eight hours ahead of the meeting. To make arrangements, call the City Secretary at 469-309-4005 or (TDD) 1-800-RELAY TX

City Council February 15, 2021

A regular meeting of the Mayor and City Council of the City of Waxahachie, Texas to be held in the Council Chamber at City Hall, 401 S. Rogers on Monday, February 15, 2021 at 7:00 p.m.

150

Meeting was postponed due to inclement weather.

Respectfully submitted,



City Council February 15, 2021

A briefing session of the Mayor and City Council of the City of Waxahachie, Texas to be held in the City Council Conference Room at City Hall, 401 S. Rogers, Waxahachie, Texas, on Monday, February 15, 2021 at 6:00 p.m.

Meeting was postponed due to inclement weather.

Respectfully submitted,

City Council February 18, 2021

A regular meeting of the Mayor and City Council of the City of Waxahachie, Texas to be held in the Council Chamber at City Hall, 401 S. Rogers on Thursday, February 18, 2021 at 7:00 p.m.

6C)

Meeting was postponed due to inclement weather.

Respectfully submitted,

City Council February 18, 2021



A briefing session of the Mayor and City Council of the City of Waxahachie, Texas to be held in the City Council Conference Room at City Hall, 401 S. Rogers, Waxahachie, Texas, on Thursday, February 18, 2021 at 6:00 p.m.

Meeting was postponed due to inclement weather.

Respectfully submitted,

City Council February 22, 2021

A regular meeting of the Mayor and City Council of the City of Waxahachie, Texas was held in the Council Chamber at City Hall, 401 S. Rogers on Monday, February 22, 2021 at 7:00 p.m.

Council Members Present:	David Hill, Mayor, Council Member Place 1 Mary Lou Shipley, Mayor Pro Tem Chuck Beatty, Council Member Melissa Olson, Council Member Place 3 Doug Barnes, Council Member Place 2
Others Present:	Michael Scott, City Manager Albert Lawrence, Assistant City Manager Tommy Ludwig, Assistant City Manager Robert Brown, City Attorney Amber Villarreal, Assistant City Secretary

1. Call to Order

Mayor David Hill called the meeting to order.

2. Invocation

3. Pledge of Allegiance and Texas Pledge of Allegiance

Mayor Hill gave the invocation and led the Pledge of Allegiance and the Texas Pledge of Allegiance.

4. **Public Comments**

None

5. Consent Agenda

- a. Minutes of the City Council meeting of February 1, 2021
- b. Minutes of the City Council briefing of February 1, 2021
- c. Budget amendment for Emergency Management
- d. Budget amendment for Midyear salary adjustments
- e. Budget amendment for professional services within the Finance Department
- f. Receive Fiscal Year 2021 1st Quarter Financial Report
- g. Event application for Spring Fling Barrel Race Rodeo to be held March 14, 2021

Action:

Council Member Doug Barnes moved to approve items a. through g. on the Consent Agenda. Mayor Pro Tem Mary Lou Shipley seconded, All Ayes.

6. Continue Public Hearing on a request by Joseph Ray, D&R Solutions LLC, for a Zoning Change from a Single-Family Residential-3 zoning district to Two-Family Residential-Duplex (2F), located at 200 Peters Street (Property ID 283063) - Owner: D & R SOLUTIONS LLC (ZDC-182-2020)

Mayor Hill continued the Public Hearing.



City Council February 22, 2021 Page 2

Planning Director Shon Brooks presented the case noting the applicant is requesting a zoning change from Single Family-3 to Two-Family Residential to allow a duplex. He explained the Planning & Zoning Commission voted 6-0 to deny the request due to the proposed use not being consistent with the current zoning. However, after receiving new information, staff determined that the use of a duplex was allowed per the 1961 City of Waxahachie Zoning Ordinance (Ordinance 0726). Due to this information, the subject property is considered "existing legal non-conforming", and staff is updating the recommendation from "Denial" to "Approval, per staff comments."

Staff Comments:

- 1. Before the duplex is occupied by any tenants, the applicant shall receive all required building permits from the Building Inspections Department, as well as pass all necessary inspections.
- 2. If 50% or more of the structure is destroyed in any way, or if the use of a duplex ceases to exist for 6 months or more, then the property shall revert to the use of a single family residence.

There being no others to speak for or against ZDC-182-2020, Mayor Hill closed the Public Hearing.

7. Consider proposed Ordinance approving ZDC-182-2020

ORDINANCE NO. 3255

AN ORDINANCE AUTHORIZING A ZONING CHANGE FROM SINGLE FAMILY-3 (SF3) TO PLANNED DEVELOPMENT-SINGLE FAMILY-3 (PD-SF3), TO ALLOW A DUPLEX RESIDENTIAL DEVELOPMENT, LOCATED AT 200 PETERS STREET, IN THE CITY OF WAXAHACHIE, ELLIS COUNTY, TEXAS, BEING 0.292 ACRES, KNOWN AS PROPERTY ID 283063, AND ORDERING THE CHANGING OF THE ZONING MAP THEREOF IN ACCORDANCE WITH SAID CHANGE.

Action:

Council Member Chuck Beatty moved to approve Ordinance No. 3255 per Staff Comments. Mayor Pro Tem Mary Lou Shipley seconded, All Ayes.

8. Continue Public Hearing on a request by George Salvador, Lilian Custom Homes, for a Zoning Change from a Single Family Residential-1 zoning district to Planned Development-Single Family Residential-3, located at 401 Ovilla Road (Property ID 180391) - Owner: WAXAHACHIE ONE DEVELOPMENT (ZDC-179-2020)

Mayor Hill announced the case was withdrawn by the applicant.

9. Consider proposed Ordinance approving ZDC-179-2020

Mayor Hill announced the case was withdrawn by the applicant.

10. Consider Development Agreement for ZDC-179-2020



Mayor Hill announced the case was withdrawn by the applicant.

11. Consider ratification of emergency purchase of odor abatement equipment for the Grove Creek Lift Station

Utilities Director David Bailey requested approval to authorize the emergency purchase of a passive odor abatement system for the Grove Creek Lift Station in the amount of \$71,350.00. He explained this purchase will utilize project savings from the Grove Creek Lift Station Expansion Project.

Action:

Mayor Pro Tem Mary Lou Shipley moved to approve ratification of emergency purchase of odor abatement equipment for the Grove Creek Lift Station in the amount of \$71,350.00. Council Member Chuck Beatty seconded, All Ayes.

12. Consider proposed Resolution of Candidate Nomination for the Ellis Appraisal District Board of Directors Vacancy for the year 2021

City Manager Michael Scott explained Ellis Appraisal District asked for a nomination from the City of Waxahachie to fill the unexpired term of Tom Abram.

RESOLUTION NO. 1303

A RESOLUTION OF THE CITY COUNCIL OF THE CITY OF WAXAHACHIE, TEXAS ('CITY') IN SUPPORT OF CANDIDATE NOMINATION FOR THE ELLIS APPRAISAL DISTRICT BOARD OF DIRECTORS VACANCY FOR THE YEAR 2021

Action:

Mayor Pro Tem Mary Lou Shipley moved to approve Resolution No. 1303 nominating Kevin Strength. Council Member Doug Barnes seconded, the vote was as follows: Ayes: David Hill, Mary Lou Shipley, Chuck Beatty, and Doug Barnes. Noes: Melissa Olson.

The motion carried.

13. Consider proposed Resolution amending the guidelines and criteria (policy) for governing Economic Development Incentives

Mayor Hill announced the Resolution will be moved to the next City Council agenda for consideration.

14. Consider recommendation to engage Verdunity to complete the City's Comprehensive and Thoroughfare Plans

Mr. Brooks requested approval of proposal for professional consulting services by Verdunity for preparation of a Comprehensive and Thoroughfare Plan in the amount of \$249,925.00. He explained the projected timeline for this project is 12-18 months, involving City Council, Planning and Zoning Commission, and citizen input.

City Council February 22, 2021 Page 4



Action:

Council Member Melissa Olson moved to approve Verdunity to complete the City's Comprehensive and Thoroughfare Plans in the amount of \$249,925.00. Council Member Chuck Beatty seconded, All Ayes.

15. Consider approval of Construction Manager At Risk (CMAR) for City Hall Annex Project

Mr. Scott requested approval of Construction Manager At Risk for City Hall Annex to Steele & Freeman, Inc. He explained five proposals were received and the City's project team reviewed each firm's experience on similar projects, project team experience, staffing model, approach to project and post-construction services.

Action:

Council Member Doug Barnes moved to approve Steele & Freeman, Inc. for Construction Manager At Risk for City Hall Annex Project. Mayor Pro Tem Mary Lou Shipley seconded, All Ayes.

16. Convene into Executive Session for consultation with attorney regarding pending or contemplated litigation as permitted under Section 551.071, Texas Government Code

Mayor Hill announced at 7:11 p.m. the City Council would convene into Executive Session for consultation with attorney regarding pending or contemplated litigation as permitted under Section 551.071, Texas Government Code.

17. Reconvene and take any necessary action

The meeting reconvened at 7:44 p.m.

No action taken.

18. Comments by Mayor, City Council, City Attorney and City Manager

Assistant City Manager Tommy Ludwig thanked Public Works and Utilities Departments for their work during last week's snowstorm.

Assistant City Manager Albert Lawrence echoed Mr. Ludwig and additionally thanked Civic Center staff and Parks and Recreation Department for their work during the snowstorm.

Council Member Doug Barnes echoed the sentiments and additionally thanked Utilities Director David Bailey and Public Works and Engineering Director James Gaertner.

Council Member Chuck Beatty thanked all city departments for their work during the inclement weather.

City Manager Michael Scott thanked city employees, local churches, and the community for joining efforts during the extreme winter weather to help citizens.

City Council February 22, 2021 Page 5

Mayor Pro Tem Mary Lou Shipley echoed Council Member sentiments and additionally acknowledged the joint coordination with other entities to keep water supply in place for Waxahachie.

Council Member Melissa Olson echoed Council Member sentiments by thanking first responders and city employees for their work throughout the winter storm noting she is proud and grateful to call Waxahachie home.

City Attorney Robert Brown echoed Council Member comments.

Mayor David Hill echoed all comments noting the great leadership from City Manager Michael Scott. He reported the Ellis County Vaccine Hub has distributed over 10,000 vaccines to date and he has received positive feedback from those who have visited the hub.

19. Adjourn

There being no further business, the meeting adjourned at 7:53 p.m.

Respectfully submitted,

City Council February 22, 2021

A briefing session of the Mayor and City Council of the City of Waxahachie, Texas was held in the City Council Conference Room at City Hall, 401 S. Rogers, Waxahachie, Texas, on Monday, February 22, 2021 at 6:00 p.m.

Council Members Present:	David Hill, Mayor, Council Member Place 1 Mary Lou Shipley, Mayor Pro Tem Chuck Beatty, Council Member Melissa Olson, Council Member Place 3 Doug Barnes, Council Member Place 2
Others Present:	Michael Scott, City Manager Albert Lawrence, Assistant City Manager Tommy Ludwig, Assistant City Manager Robert Brown, City Attorney Amber Villarreal, Assistant City Secretary

1. Call to Order

Mayor David Hill called the meeting to order.

2. Conduct a briefing to discuss items for the 7:00 p.m. regular meeting

City Manager Michael Scott reviewed the following items:

- 5c. Budget amendment for Emergency Management Budget for an additional \$110,000 in Supplies & Equipment and \$131,144 in Overtime in Multiple Departments due to operating COVID-19 Vaccine Hub. The additional funds would come from the General Fund unrestrictive reserve balance originally, but should ultimately be reimbursed by available federal funding.
- 5d. Budget amendment for Midyear salary adjustments to allow for merit based increases for city employees based on annual employee evaluations for non-civil service employees and a one-time salary structure adjustment for civil service personnel.
- 5g. Event application for Spring Fling Barrel Race Rodeo to be held March 14, 2021 keeping in line with social distance requirements.
- Item 12. Reviewed Candidate nomination for the Ellis Appraisal District Board of Directors Vacancy by Tom Abram. He explained Waxahachie ISD was going to nominate Kevin Strength and it was the consensus of the Council Members present at the last meeting to nominate Mr. Strength as well. Council Member Melissa Olson noted Paula Anz expressed interest in serving.
- Item 15. Reviewed recommendation from City's project team for Steele & Freeman, Inc. to service as Construction Manager At Risk for the City Hall Annex Project.

Finance Director Chad Tustison reviewed the following items:

- 5e. Budget amendment for professional services in the amount of \$45,000 for sales tax recovery services, sales tax analysis software, and a federally mandated single audit.
- 5f. Fiscal Year 2021 First Quarter Financial Report. General Fund revenues have performed better than anticipated and expenses are within budget. Property taxes in the

City's General Fund amount to \$6.7 million and are in line with prior year collections. Sales Tax collections in the General Fund total \$4.2 million and represent an increase of 10% over the prior year. Franchise fees will lag significantly since the majority of utilities make payment following the close of their fiscal quarter. Building inspections and permits are trending higher than budget while street inspection fees, court fines, and interest income are lagging through the first three months of the fiscal year. Water and Wastewater funds revenues are in line with the budget and expenses are lower than budget for both funds due to the timing of the annual debt service payments. WCDC revenues and expenditures are within budget. Hotel/Motel Tax Fund revenues and expenditures are lagging slightly due to the timing of the annual transfer to the Arts Council, which represents 25% of hotel revenue.

Planning Director Shon Brooks reviewed the following:

- Items 6 and 7. ZDC-182-2020; The applicant is requesting a zoning change from Single Family-3 to Two-Family Residential to allow a duplex. He explained the Planning & Zoning Commission voted 6-0 to deny the request due to the proposed use not being consistent with the current zoning. However, after receiving new information, staff determined that the use of a duplex was allowed per the 1961 City of Waxahachie Zoning Ordinance (Ordinance 0726). Due to this information, the subject property is considered "existing legal non-conforming", and staff is updating the recommendation from "Denial" to "Approval, per staff comments" to include if 50% or more of the structure is destroyed in any way, or if the use of a duplex ceases to exist for 6 months or more, then the property shall revert to the use of a single family residence.
- Items 8, 9, 10. ZDC-179-2020 was withdrawn by the applicant.
- Item 14. Reviewed proposal from Verdunity for preparation of a Comprehensive and Thoroughfare Plan.

Utilities Director David Bailey reviewed the following:

• Item 11. Reviewed emergency purchase of a passive odor abatement system for the Grove Creek Lift Station.

Economic Development Director Warren Ketteman presented the proposed Resolution amending the guidelines and criteria (policy) for governing Economic Development Incentives. Council Member Olson noted a grammatical error under Section III. A. and suggested changing Economic Development Commission approval of two-thirds in Section VII. It was the consensus to change it to "majority" in place of "two-thirds." He noted the item will need to be considered at the next meeting as the law requires a Public Hearing before adoption.

3. Adjourn

There being no further business, the meeting adjourned at 6:36 p.m.

Respectfully submitted,



Application for a Festival or Event Permit

69

Event Name and Description:	St.	Jude	Car	Show
-----------------------------	-----	------	-----	------

Applicant Info	rmation Bill F		dina	I			
Name:							
Address:	2010) cle	arv	iew d	r		
City, State, Zip	: [midle	othia	in, tx 🛛	76065	_ Phone:	972-977-3289
E-mail Address	5: _	clea	rvie	w200	7@hc	otmail	.com
Organization I							
Organization N	Name:	Midl	othi	an Cl	assic	Whee	els
Address:		177	5 Br	yson	Ln, M	idloth	ian Tx 76065
Authorized He	ad of Or	ganizat	ion:	Bill F	Reddin	g	
Phone: 972	-977	-328	39	_ E·	-mail Addre	ess:	clearview2007@hotmail.com
Event Chairpe	rson/Co	ntact					
Name:	Bill F	Red	ding				
Address:	2010	0 cle	earv	iew d	r		
City, State, Zip	1:	midl	othia	an tx 7	6065	Phone:	972-977-3289
E-mail Address	cleanview2007@hotmail.com						
Event Informa	ition						
Event Location	n/Addres	is:	Get	zenda	aner F	Park	
Purpose:	car s	shov	V				
Event Start Da	te and T	ime:	Oct	2, 202	21 11ar	n	

	0	
Event End Date and Time:	Oct 2, 2021 3pm	
Approximate Number of Pers	sons Attending Event Per Day: 75-100	
	Date and Time: Oct 2, 2021 8am	
Clean-Up Completion Date an	nd Time: Oct 2, 2021 4pm	_

159

List all activities that will be conducted as a part of this event including street closures, traffic control, vendor booths, etc. Include any requests for city services.

car show .. city open gate at 8am

Will food and/or beverages be available and/or sold? YES //NO //
*Will alcohol be available and/or sold? YES /NO
If yes, will the event be in the Historic Overlay District? YES 🚺 /NO 🖌
If food will be prepared on-site, a Temporary Food Permit must be obtained by the Environmental Health Department.
Will dumpsters be needed?
Will an Unmanned Aircraft Systems Unit (drone) be used? YES, NO f so, provide a copy of the current FAA License.
Please submit a site plan showing the layout of the event including equipment, stages, and street locations
I THE UNDERSIGNED APPLICANT, AGREE TO INDEMNIFY AND HOLD HARMLESS THE CITY OF WAXAHACHIE, ITS OFFICERS, EMPLOYEES, AGENTS, AND REPRESENTATIVES AGAINST ALL CLAIMS OF LIABILITY AND CAUSES OF ACTION RESULTING FROM INJURY OR DAMAGE TO PERSONS OR PROPERTY ARISING OUT OF THE SPECIAL EVENT.
Signature of Applicant

* Please note that approval of this permit does not replace/modify compliance with all applicable state laws as specified by the Texas Alcoholic Beverage Commission (TABC).

From:
Sent:
To:
Subject:

Wade Goolsby <wgoolsby@waxahachiepd.org> Tuesday, February 16, 2021 2:11 PM Villarreal, Amber RE: Gathering App REDDING

I have no objections. COVID concerns would be the only issue from my perspective.

Wade G. Goolsby Chief of Police Waxahachie Police Department 630 Farley St. Waxahachie, TX 75165 469-309-4414

From: Villarreal, Amber <avillarreal@waxahachie.com> Sent: Friday, February 12, 2021 5:55 PM To: Ricky Boyd <rboyd@waxahachiefire.org>; Wade Goolsby <wgoolsby@waxahachiepd.org>; Gumaro Martinez <gmartinez@waxahachie.com>; Drewry, Michaela <michaela.drewry@waxahachie.com>; Mosley, Laurie <lmosley@waxahachiecvb.com>; Griffith, Thomas <john.griffith@waxahachie.com> Cc: Cartwright, Lori <lcartwright@waxahachie.com>; Crocker, Clarice <ccrocker@waxahachie.com>; Michael Scott <mscott@waxahachie.com>; Albert Lawrence <alawrence@waxahachie.com>; Tommy Ludwig <tludwig@waxahachie.com> Subject: FW: Gathering App REDDING

For your review/comments.

Thank you,

Amber Villarreal, TRMC, CMC Assistant City Secretary City of Waxahachie Direct (469) 309-4006 | Fax (469) 309-4003 | PO Box 757, Waxahachie, Texas 75168 www.waxahachie.com

This e-mail is intended solely for the person or entity to which it is addressed and may contain confidential and/or privileged information. Any review, dissemination, copying, printing or other use of this e-mail by persons or entities other than the addressee is prohibited. If you have received this e-mail in error, please contact the sender immediately and delete the material.

Attention Public Officials: A "Reply to All" of this email message could lead to violations of the Texas Open Meetings Act. If replying, please reply only to the sender.

From: Drewry, Michaela <<u>michaela.drewry@waxahachie.com</u>> Sent: Thursday, February 11, 2021 4:23 PM To: Villarreal, Amber <<u>avillarreal@waxahachie.com</u>>

From:Martinez, GumaroSent:Monday, February 22, 2021 5:01 PMTo:Villarreal, Amber; Ricky Boyd; Drewry, Michaela; Mosley, Laurie; Griffith, ThomasCc:Crocker, Clarice; Scott, Michael; Lawrence, Albert; Ludwig, TommySubject:RE: Gathering App REDDING

No concerns noted with this event.

Gumaro Martinez, CGFO City of Waxahachie Director of Parks & Recreation 401 S. Elm Waxahachie, TX 75165 469.309.4271 direct 214-903-3676 work cell gmartinez@waxahachie.com

This e-mail is intended solely for the person or entity to which it is addressed and may contain confidential and/or privileged information. Any review, dissemination, copying, printing or other use of this e-mail by persons or entities other than the addressee is prohibited. If you have received this e-mail in error, please contact the sender immediately and delete the material.

From: Villarreal, Amber

Sent: Monday, February 22, 2021 4:14 PM

To: Ricky Boyd <rboyd@waxahachiefire.org>; Martinez, Gumaro <gmartinez@waxahachie.com>; Drewry, Michaela <michaela.drewry@waxahachie.com>; Mosley, Laurie <lmosley@waxahachiecvb.com>; Griffith, Thomas <john.griffith@waxahachie.com>

Cc: Crocker, Clarice <ccrocker@waxahachie.com>; Scott, Michael <mscott@waxahachie.com>; Lawrence, Albert <alawrence@waxahachie.com>; Ludwig, Tommy <tludwig@waxahachie.com> Subject: RE: Gathering App REDDING

Reminder: For your review/comments.

Thank you,

Amber Villarreal, TRMC, CMC Assistant City Secretary City of Waxahachie Direct (469) 309-4006 | Fax (469) 309-4003 | PO Box 757, Waxahachie, Texas 75168 www.waxahachie.com

This e-mail is intended solely for the person or entity to which it is addressed and may contain confidential and/or privileged information. Any review, dissemination, copying, printing or other use of this e-mail by persons or entities other than the addressee is prohibited. If you have received this e-mail in error, please contact the sender immediately and delete the material.

Attention Public Officials: A "Reply to All" of this email message could lead to violations of the Texas Open Meetings Act. If replying, please reply only to the sender.

From: Villarreal, Amber Sent: Friday, February 12, 2021 5:55 PM To: Ricky Boyd <<u>RBoyd@waxahachiefire.org</u>>; Wade Goolsbey <<u>wgoolsby@waxahachiepd.org</u>>; Martinez, Gumaro <<u>gmartinez@waxahachie.com</u>>; Drewry, Michaela <<u>michaela.drewry@waxahachie.com</u>>; Mosley, Laurie

From: Sent: To: Subject: Boyd, Ricky <RBoyd@waxahachiefire.org> Monday, February 22, 2021 7:17 PM Villarreal, Amber Re: Gathering App REDDING

No concerns other than those related to Covid.

Sent from my iPhone

On Feb 22, 2021, at 16:16, Villarreal, Amber <avillarreal@waxahachie.com> wrote:

Reminder: For your review/comments.

Thank you,

Amber Villarreal, TRMC, CMC Assistant City Secretary City of Waxahachie Direct (469) 309-4006 | Fax (469) 309-4003 | PO Box 757, Waxahachie, Texas 75168 www.waxahachie.com

This e-mail is intended solely for the person or entity to which it is addressed and may contain confidential and/or privileged information. Any review, dissemination, copying, printing or other use of this e-mail by persons or entities other than the addressee is prohibiled. If you have received this e-mail in error, please contact the sender immediately and delete the material. Attention Public Officials: A "Reply to All" of this email message could lead to violations of the Texas Open Meetings Act. If replying, please reply only to the sender.

From: Villarreal, Amber Sent: Friday, February 12, 2021 5:55 PM To: Ricky Boyd <RBoyd@waxahachiefire.org>; Wade Goolsbey <wgoolsby@waxahachiepd.org>; Martinez, Gumaro <gmartinez@waxahachie.com>; Drewry, Michaela <michaela.drewry@waxahachie.com>; Mosley, Laurie <lmosley@waxahachiecvb.com>; Griffith, Thomas <john.griffith@waxahachie.com> Cc: Cartwright, Lori <lcartwright@waxahachie.com>; Crocker, Clarice <ccrocker@waxahachie.com>; Scott, Michael <mscott@waxahachie.com>; Lawrence, Albert <alawrence@waxahachie.com>; Ludwig, Tommy <tludwig@waxahachie.com> Subject: FW: Gathering App REDDING

For your review/comments.

Thank you,

Amber Villarreal, TRMC, CMC Assistant City Secretary City of Waxahachie Direct (469) 309-4006 | Fax (469) 309-4003 | PO Box 757, Waxahachie, Texas 75168 www.waxahachie.com

Crocker, Clarice

From:	Lawrence, Albert
Sent:	Tuesday, February 23, 2021 9:02 AM
То:	Villarreal, Amber; Ricky Boyd; Martinez, Gumaro; Drewry, Michaela; Mosley, Laurie; Griffith, Thomas
Cc:	Crocker, Clarice; Scott, Michael; Ludwig, Tommy
Subject:	RE: Gathering App REDDING

I don't have a problem for the event, but they will have to follow the COVID-19 requirements/protocols in place at the time and we would need this documented someway. I think they need to wait until closer to the event date to get the Mayor's approval for the outdoor gathering application. It may not even be needed by then or have some other requirements set by the state.

Albert Lawrence Assistant City Manager

City of Waxahachie 401 S. Rogers PO Box 757 Waxahachie, TX 75165 Direct Line: 469-309-4001

From: Villarreal, Amber <avillarreal@waxahachie.com> Sent: Monday, February 22, 2021 4:14 PM To: Ricky Boyd <rboyd@waxahachiefire.org>; Martinez, Gumaro <gmartinez@waxahachie.com>; Drewry, Michaela <michaela.drewry@waxahachie.com>; Mosley, Laurie <lmosley@waxahachiecvb.com>; Griffith, Thomas <john.griffith@waxahachie.com> Cc: Crocker, Clarice <ccrocker@waxahachie.com>; Scott, Michael <mscott@waxahachie.com>; Lawrence, Albert <alawrence@waxahachie.com> Subject: RE: Gathering App REDDING

Reminder: For your review/comments.

Thank you,

Amber Villarreal, TRMC, CMC Assistant City Secretary City of Waxahachie Direct (469) 309-4006 | Fax (469) 309-4003 | PO Box 757, Waxahachie, Texas 75168 www.waxahachie.com

This e-mail is intended solely for the person or entity to which it is eddressed and may contain confidential and/or privileged information. Any review, dissemination, copying, printing or other use of this e-mail by persons or entities other than the addressee is prohibited. If you have received this e-mail in error, please contact the sender immediately and delete the material.

Attention Public Officials: A "Reply to All" of this email message could lead to violations of the Texas Open Meetings Act. If replying, please reply only to the sender.



Application for a Festival or Event Permit

(5h)

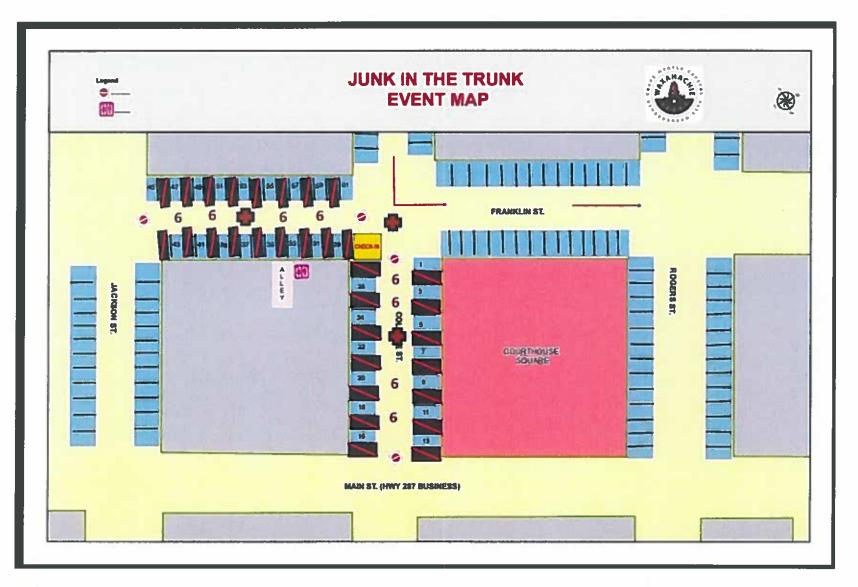
Event Name and Description: WDMA Quarterly Junk in the Trunk			
Applicant Information			
Name: Waxahachie Downtown Merchants Association, Shane Henry, Ales.			
Address: 501 S. Rogers (Fresh Market)			
City, State, Zip: Waxahachie, TX 75165 Phone: 404-643-8827			
E-mail Address: <u>Shenry 308@gmail.com</u>			
Organization Information			
Organization Name: Waxahachie Downtown Merchants Association			
Address: Downtown Waxahachie			
Authorized Head of Organization: Shane Henry, President			
Phone: 404-643-8827 E-mail Address: Shenry 308 @ gmail. com			
Event Chairperson/Contact			
Name: Any Waters			
Address: 308 S. College			
City, State, Zip: Wakahachie, TX 75/65 Phone: 972-938-9090			
E-mail Address: farmhouse 308@ gmail, com			
Event Information			
Event Location/Address: 100 block of S. College + 100 block of E. Franklin			
Purpose: Connunity wide resale event benefitting the WOMA			
Event Start Date and Time: April 17 from 8 mm - 5 pm; June 19 from 8 mm - 2 pm; Revised 11-4-2020 September 18 from 8 am - 5 pm; November 20 from 8 m - 2 pm			
Revised 11-4-2020 September 18 from 8 am - 5 pm; November 20 from 8 n - 2 pm			

Event End Date and Time:	
Approximate Number of Persons Attending Event Per Day:	
Site Preparation and Set-Up Date and Time: 6 Am Setup for all dates	
Clean-Up Completion Date and Time: <u>lopm clean up for April + September dates</u> Bom chean up for June + November date List all activities that will be conducted as a part of this event including street closures, traffic control, vendor booths, etc. Include any requests for city services.	\$
Merchants are requesting street closures for 100 block of S, Coll	lere
Merchants are requesting street closures for 100 block of S. Coll and 100 block of E. Franklin; spaces will be rented to vender	
to will all the thing the out is of he is	2
BUT WIN Set to the public; this creat is atundralser	~1
the will sell to the public; this event is extendraiser- for the WDMA; only services requested are barricades for sti closures	reet
Will food and/or beverages be available and/or sold? YES NO	
*Will alcohol be available and/or sold? YES/NO	
If yes, will the event be in the Historic Overlay District? KES NO	
if food will be prepared on-site, a Temporary Food Permit must be obtained by the Environmental Health Department.	
Will dumpsters be needed?	
Will an Unmanned Aircraft Systems Unit (drone) be used? YES NO If so, provide a copy of the current FAA License.	
Please submit a site plan showing the layout of the event including equipment, stages, and street locations.	
I, THE UNDERSIGNED APPLICANT, AGREE TO INDEMNIFY AND HOLD HARMLESS THE CITY OF WAXAHACHIE, ITS OFFICERS, EMPLOYEES, AGENTS, AND REPRESENTATIVES AGAINST ALL CLAIMS OF LIABILITY AND CAUSES OF ACTION RESULTING FROM INJURY OR DAMAGE TO PERSONS OR PROPERTY ARISING OUT OF THE SPECIAL EVENT. DUE TO COVID-19, I ALSO UNDERSTAND APPROVAL OF MY EVENT IS SUBJECT TO THE THEN CURRENT NECESSARY PRECAUTIONS RESULTING FROM COVID CASE TRENDS AS WELL AS ANY CHANGE IN ACCORDANCE WITH FEDERAL, STATE, OR LOCAL ORDERS.	
Signature of Applicant Date	

(5h)

* Please note that approval of this permit does not replace/modify compliance with all applicable state laws as specified by the Texas Alcoholic Beverage Commission (TABC). Revised 11-4-2020

Junk in the Trunk Site Plan—2021



6 Designates Floor Reminders on Mandatory 6' Distancing

Designates Spaces Not Available for 2021



Designates Hand Sanitizer Locations

(51)

From: Sent: To: Subject: Wade Goolsby <wgoolsby@waxahachiepd.org> Tuesday, February 09, 2021 9:59 AM Villarreal, Amber RE: WDMA Event application for Junk in the Trunk

No issues.

Wade G. Goolsby Chief of Police Waxahachie Police Department 630 Farley St. Waxahachie, TX 75165 469-309-4414

From: Villarreal, Amber <avillarreal@waxahachie.com> Sent: Tuesday, February 9, 2021 8:50 AM To: Ricky Boyd <rboyd@waxahachiefire.org>; Wade Goolsby <wgoolsby@waxahachiepd.org>; Simpson, Anita <asimpson@waxahachie.com>; Griffith, Thomas <john.griffith@waxahachie.com> Cc: Michael Scott <mscott@waxahachie.com>; Albert Lawrence <alawrence@waxahachie.com>; Tommy Ludwig <tludwig@waxahachie.com>; Cartwright, Lori <lcartwright@waxahachie.com>; Crocker, Clarice <ccrocker@waxahachie.com> Subject: FW: WDMA Event application for Junk in the Trunk

For your review/comments.

Thank you,

Amber Villarreal, TRMC, CMC Assistant City Secretary City of Waxahachie Direct (469) 309-4006 | Fax (469) 309-4003 | PO Box 757, Waxahachie, Texas 75168 www.waxahachie.com

This e-mail is intended solely for the person or entity to which it is addressed and may contain confidential and/or privileged information. Any review, dissemination, copying, printing or other use of this e-mail by persons or entities other than the addressee is prohibited. If you have received this e-mail in error, please contact the sender immediately and delete the material.

Attention Public Officials: A "Reply to All" of this email message could lead to violations of the Texas Open Meetings Act. If replying, please reply only to the sender.

From: Simpson, Anita <<u>asimpson@waxahachie.com</u>> Sent: Monday, February 08, 2021 2:38 PM To: Villarreal, Amber <<u>avillarreal@waxahachie.com</u>> Subject: WDMA Event application for Junk in the Trunk

Amber,

From: Sent: To: Subject: Boyd, Ricky <RBoyd@waxahachiefire.org> Monday, February 22, 2021 7:17 PM Villarreal, Amber Re: WDMA Event application for Junk in the Trunk

No concerns other than those related to Covid.

Sent from my iPhone

On Feb 22, 2021, at 16:17, Villarreal, Amber <avillarreal@waxahachie.com> wrote:

Reminder: For your review/comments.

Thank you,

Amber Villarreal, TRMC, CMC Assistant City Secretary City of Waxahachie Direct (469) 309-4006 | Fax (469) 309-4003 | PO Box 757, Waxahachie, Texas 75168 www.waxahachie.com

This e-mail is intended solely for the person or entity to which it is addressed and may contain confidential and/or privileged information. Any review, dissemination, copying, printing or other use of this e-mail by persons or entities other than the addressee is prohibited. If you have received this e-mail in error, please contact the sender immediately and delete the material. Attention Public Officials: A "Reply to All" of this email message could lead to violations of the Texas Open Meetings Act. If replying, please reply only to the sender.

From: Villarreal, Amber Sent: Tuesday, February 09, 2021 8:50 AM To: Ricky Boyd <RBoyd@waxahachiefire.org>; Wade Goolsbey <wgoolsby@waxahachiepd.org>; Simpson, Anita <asimpson@waxahachie.com>; Griffith, Thomas <john.griffith@waxahachie.com> Cc: Scott, Michael <mscott@waxahachie.com>; Lawrence, Albert <alawrence@waxahachie.com>; Ludwig, Tommy <tludwig@waxahachie.com>; Cartwright, Lori <lcartwright@waxahachie.com>; Crocker, Clarice <ccrocker@waxahachie.com> Subject: FW: WDMA Event application for Junk in the Trunk

For your review/comments.

Thank you,

Amber Villarreal, TRMC, CMC Assistant City Secretary City of Waxahachie Direct (469) 309-4006 | Fax (469) 309-4003 | PO Box 757, Waxahachie, Texas 75168 www.waxahachie.com

From:	Scott, Michael
Sent:	Thursday, February 25, 2021 2:55 PM
То:	Lawrence, Albert; Villarreal, Amber; Ricky Boyd; Simpson, Anita; Griffith, Thomas
Cc:	Ludwig, Tommy; Crocker, Clarice
Subject:	RE: WDMA Event application for Junk in the Trunk

I am good with this as long as our only role is dropping off some barricades on Friday afternoon for the organizers to set up for the event.

From: Lawrence, Albert <alawrence@waxahachie.com> Sent: Thursday, February 25, 2021 2:17 PM To: Villarreal, Amber <avillarreal@waxahachie.com>; Ricky Boyd <rboyd@waxahachiefire.org>; Simpson, Anita <asimpson@waxahachie.com>; Griffith, Thomas <john.griffith@waxahachie.com> Cc: Scott, Michael <mscott@waxahachie.com>; Ludwig, Tommy <tludwig@waxahachie.com>; Crocker, Clarice <ccrocker@waxahachie.com> Subject: RE: WDMA Event application for Junk in the Trunk

This is a site plan showing how the applicant will promote social distancing and other COVID-19 precautions.

Albert Lawrence Assistant City Manager

City of Waxahachie 401 S. Rogers PO Box 757 Waxahachie, TX 75165 Direct Line: 469-309-4001

From: Villarreal, Amber <<u>avillarreal@waxahachie.com</u>> Sent: Monday, February 22, 2021 4:15 PM To: Ricky Boyd <<u>rboyd@waxahachiefire.org</u>>; Simpson, Anita <<u>asimpson@waxahachie.com</u>>; Griffith, Thomas <<u>john.griffith@waxahachie.com</u>> Cc: Scott, Michael <<u>mscott@waxahachie.com</u>>; Lawrence, Albert <<u>alawrence@waxahachie.com</u>>; Ludwig, Tommy <<u>tludwig@waxahachie.com</u>>; Crocker, Clarice <<u>ccrocker@waxahachie.com</u>> Subject: RE: WDMA Event application for Junk in the Trunk

Reminder: For your review/comments.

Thank you,

Amber Villarreal, TRMC, CMC Assistant City Secretary City of Waxahachie Direct (469) 309-4006 | Fax (469) 309-4003 | PO Box 757, Waxahachie, Texas 75168 www.waxahachie.com

From:	Simpson, Anita
Sent:	Thursday, February 25, 2021 2:56 PM
То:	Scott, Michael; Lawrence, Albert; Villarreal, Amber; Ricky Boyd; Griffith, Thomas
Cc:	Ludwig, Tommy; Crocker, Clarice
Subject:	RE: WDMA Event application for Junk in the Trunk

That will be the extent of our involvement.



From: Scott, Michael <mscott@waxahachie.com>

Sent: Thursday, February 25, 2021 2:55 PM

To: Lawrence, Albert <alawrence@waxahachie.com>; Villarreal, Amber <avillarreal@waxahachie.com>; Ricky Boyd <rboyd@waxahachiefire.org>; Simpson, Anita <asimpson@waxahachie.com>; Griffith, Thomas <john.griffith@waxahachie.com> Cri Ludwig.Tommy.ctudwig@wayahachie.com>; Crocker, Clarice.corrector@wayahachie.com>

Cc: Ludwig, Tommy <tludwig@waxahachie.com>; Crocker, Clarice <ccrocker@waxahachie.com> Subject: RE: WDMA Event application for Junk in the Trunk

I am good with this as long as our only role is dropping off some barricades on Friday afternoon for the organizers to set up for the event.

From: Lawrence, Albert <<u>alawrence@waxahachie.com</u>> Sent: Thursday, February 25, 2021 2:17 PM To: Villarreal, Amber <<u>avillarreal@waxahachie.com</u>>; Ricky Boyd <<u>rboyd@waxahachiefire.org</u>>; Simpson, Anita <<u>asimpson@waxahachie.com</u>>; Griffith, Thomas <<u>john.griffith@waxahachie.com</u>> Cc: Scott, Michael <<u>mscott@waxahachie.com</u>>; Ludwig, Tommy <<u>tludwig@waxahachie.com</u>>; Crocker, Clarice <<u>ccrocker@waxahachie.com</u>> Subject: RE: WDMA Event application for Junk in the Trunk

This is a site plan showing how the applicant will promote social distancing and other COVID-19 precautions.

Albert Lawrence Assistant City Manager

City of Waxahachie 401 S. Rogers PO Box 757 Waxahachie, TX 75165 Direct Line: 469-309-4001



Memorandum

- To: Honorable Mayor and City Council
- From: Gumaro Martinez, Director Parks & Recreation
- Thru: Michael Scott, City Manager
- Date: February 22, 2021
- Re: Consider Authorizing Funding from Park Dedication Fees for Additional Costs Associated with Chapman Park and Lions Park Restrooms

Item Description: Consider authorizing funding from the Park Dedication Fee Fund for the additional costs associated with the restrooms at both Chapman Park and Lions Park in the amount of \$48,000 plus up to 10% in contingency costs.

Item Summary: As part of the FY2021 Parks departmental budget, restrooms for Chapman Park and Lions Park were approved by City Council. The addition of a restroom at Chapman Park is a great compliment to the recent trail and landscape improvements as part of Little Creek Trail and Chapman Family tree planting joint venture. Additionally, the new restroom at Lions Park will also be a compliment to the soccer field lights and irrigation approved by Council in previous years.

There were some additional, unexpected costs with the implementation and infrastructure of the setting the restrooms at these parks. When staff considered the size of the restroom to put at Chapman, a decision was made to install a larger unit that would better serve the playground, practice field users, as well as the trail goers. This is one main drivers for the additional costs for Chapman Park restroom. The total estimated cost of Chapman Park restroom is \$173,000, with a budget of \$150,000 there is a deficit of \$23,000.

The additional costs for the Lions Park restroom are attributed mainly to size of the restroom and establishing utilities. The total estimated cost of Lions Park restroom is \$221,000, with a budget of \$150,000 there is a deficit of \$71,000. In total, there is a budget deficit for both restrooms of \$94,000. Staff was able to find some costs savings in other capital items totaling \$46,000. Thus the unfunded budget deficit is \$48,000. Staff is asking Council to consider funding the unfunded budget deficit of \$48,000, plus an additional 10% (\$4,800) from the available Park Dedication Fees balance.

Fiscal Impact: The additional costs associated with these two restroom projects will be funded by the Park Dedication Fees – Fund 227. The fund balance is adequate to absorb this request (totaling up to \$52,800).



Memorandum

To: City Council

From: Anita Simpson, Downtown Dy opment Director/Heritage Preservation Officer

Thru: Michael Scott, City Manager

Date: February 25, 2021

Re: Consider TIRZ Board Recommendation for Funding for Ellis County Museum and new Farmers Market location

Item Description: Consider TIRZ Board recommendation for funding for Ellis County Museum capital improvement project and for the rehabilitation of the new location for Farmers Market

TIRZ Board Recommendation: On February 23rd, the TIRZ Board approved funding requests of \$105,000 from the Ellis County Museum and \$64,238.88 from the downtown department to rehabilitate the new Farmers Market location.

Item Summary: The Ellis County Museum is currently undergoing a major building rehabilitation that will put the unused 2nd and 3rd floors back into service and renovate the current museum space. The project is expected to cost \$2.1 million dollars; \$1.5 million dollars has been raised to date. The city's general fund participated with a donation of \$100,000 and the TIRZ has approved and is recommending funding of another \$105,000 from its funds to further assist in this important downtown initiative.

The Waxahachie Downtown Farmers Market will be moving to a new location for the 2021 season as the previous location is scheduled for demolition as part of the new city hall annex project. The former agriculture barn on Howard Road was identified as an appropriate location for the Market, but there are a number of improvements needed to prepare the site and building for this use. The TIRZ board has approved and is recommending funding of \$64,238.88 to make-ready the larger barn structure located at 701 Howard Road for the 2021 season of the Farmers Market.

Planning & Zoning Department

Plat Staff Report

Case: SUB-4-2021

MEETING DATE(S)

Planning & Zoning Commission:

February 23, 2021

City Council:

March 1, 2021

ACTION SINCE INITIAL STAFF REPORT

At the Planning & Zoning Commission meeting, held February 23, 2021, the Commission voted 5-0 to recommend approval of plat no. SUB-4-2021, as presented.

The Commission also voted 5-0 to recommend approval of the Petition of Relief Waiver for a 10' utility easement instead of a 15' utility easement as required by the City Subdivision Ordinance.

CAPTION

Consider request by Joshua Millsap, KFM Engineering & Design, for a Plat of Buffalo Ridge Phase 6 for 178 lots, being 55.586 acres situated in the W. Calder Survey, Abstract 235 and the W. Dunn Survey, Abstract 303 (Property ID 264869) – Owner: Bobby Samuel, GRBK Edgewood, LLC (SUB-4-2021)

APPLICANT REQUEST

The applicant is requesting to plat the subject property into a sixth phase of the Buffalo Ridge subdivision. The applicant is also requesting a petition of relief waiver from City Council to allow for 10-foot utility easement setbacks instead of the 15-foot utility easement setbacks required in the Waxahachie Subdivision Ordinance.

Property Owner(s):Bobby Samuel, GRBK Edgewood, LLCSite Acreage:55.586 acresNumber of Lots:178 lotsNumber of Dwelling Units:177 unitsPark Land Dedication:The cash in lieu of park land dedication for this case is \$70,800.00 (\$400.00 per residential lot at 177 residential lots).Adequate Public Facilities:Adequate public facilities are available for the subject property.SUBJECT PROPERTY General Location:Adjacent to and south of Broadhead Rd. and located just east of the previously approve Buffalo Ridge Ph. 5.	<u>CASE INFORMATION</u> Applicant:	Joshua Millsap, KFM Engineering & Design
Number of Lots:178 lotsNumber of Dwelling Units:177 unitsPark Land Dedication:The cash in lieu of park land dedication for this case is \$70,800.00 (\$400.00 per residential lot at 177 residential lots).Adequate Public Facilities:Adequate public facilities are available for the subject property.SUBJECT PROPERTY General Location:Adjacent to and south of Broadhead Rd. and located just east of	Property Owner(s):	Bobby Samuel, GRBK Edgewood, LLC
Number of Dwelling Units:177 unitsPark Land Dedication:The cash in lieu of park land dedication for this case is \$70,800.00 (\$400.00 per residential lot at 177 residential lots).Adequate Public Facilities:Adequate public facilities are available for the subject property.SUBJECT PROPERTY General Location:Adjacent to and south of Broadhead Rd. and located just east of	Site Acreage:	55.586 acres
Park Land Dedication: The cash in lieu of park land dedication for this case is \$70,800.00 (\$400.00 per residential lot at 177 residential lots). Adequate Public Facilities: Adequate public facilities are available for the subject property. SUBJECT PROPERTY Adjacent to and south of Broadhead Rd. and located just east of	Number of Lots:	178 lots
Adequate Public Facilities: Adequate public facilities are available for the subject property. SUBJECT PROPERTY General Location: Adjacent to and south of Broadhead Rd. and located just east of	Number of Dwelling Units:	177 units
SUBJECT PROPERTY General Location: Adjacent to and south of Broadhead Rd. and located just east of	Park Land Dedication:	
General Location: Adjacent to and south of Broadhead Rd. and located just east of	Adequate Public Facilities:	Adequate public facilities are available for the subject property.



Parcel ID Number(s):	264869
Current Zoning:	PD-SF
Existing Use:	Undeveloped

Platting History:

Site Aerial:

The subject property is located in the W. Calder Survey, Abstract 235 and the W. Dunn Survey, Abstract 303.



PETITION OF RELIEF WAIVER REQUEST

<u>Background</u>

This plat, along with the already approved Buffalo Ridge Phase 5, were included in the preliminary plat for Buffalo Ridge Phase 5 (PP-17-0029). When the applicant brought the plat for Buffalo Ridge Phase 5 (SUB-51-2020) through P&Z and City Council, they had requested a petition of relief waiver be granted to allow a 10' utility easement. The applicant provided staff with documentation from franchise utility companies stating they would be okay with the 10' utility easement. This request was approved by City Council on May 18, 2020.

Waiver Request

The applicant is again requesting a petition of relief from the 15' utility easement to be reduced down to 10'. Officially speaking, the already approved Buffalo Ridge Phase 5 must be viewed as an altogether different case, and therefore staff cannot automatically extend the waiver to Buffalo Ridge Phase 6 and will need City Council to grant or deny the waiver.

Required City Council Action

Due to this case having a petition for relief waiver associated with it, City Council must vote on two separate items:

- 1. Either a vote for approval or disapproval of the plat.
 - Bear in mind that since this is a plat case, approval with comment will not be an option.
- 2. Either vote of approval or denial of the petition of relief waiver.

PLAT RECOMMENDATION

Based on the details provided in this Staff Report and the present status of the documents subject to the request, the Planning and Zoning Department recommends:

- Disapproval
- Approval, as presented.

PETITION OF RELIEF WAIVER RECOMMENDATION

Based on the details provided in this Staff Report and the present status of the documents subject to the request, the Planning and Zoning Department recommends:

- Disapproval
- Approval, as presented.
 - 1. Given that Buffalo Ridge Phase 5 was granted this request, and that the franchise utility companies are okay with the 10' utility easement, staff is supportive of this request.

ATTACHED EXHIBITS

1. Plat Drawing

APPLICANT REQUIREMENTS

1. If approved by City Council, within 30 days the applicant shall provide the Planning Department one revised electronic plan set that incorporates all comments.

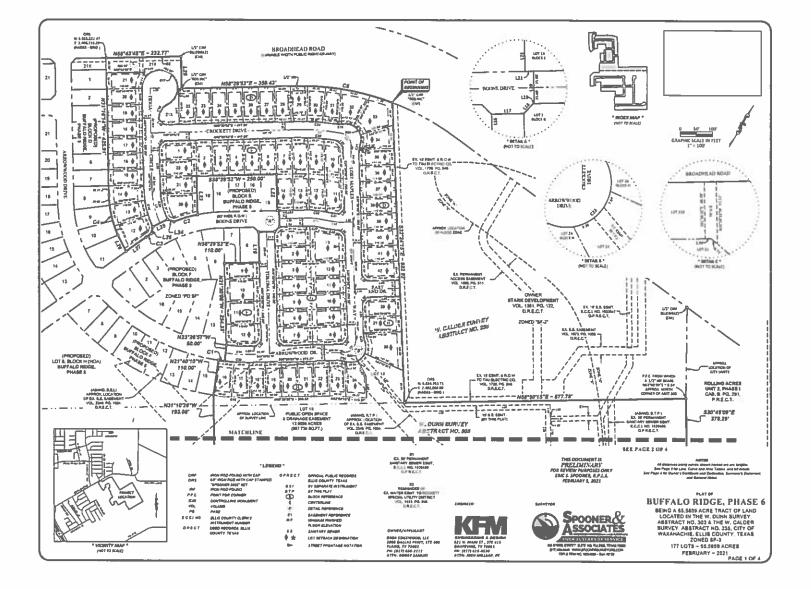
CITY REQUIREMENTS FOR PLAT RECORDING AND FILING

A plat shall not be filed with the Ellis County Clerk until:

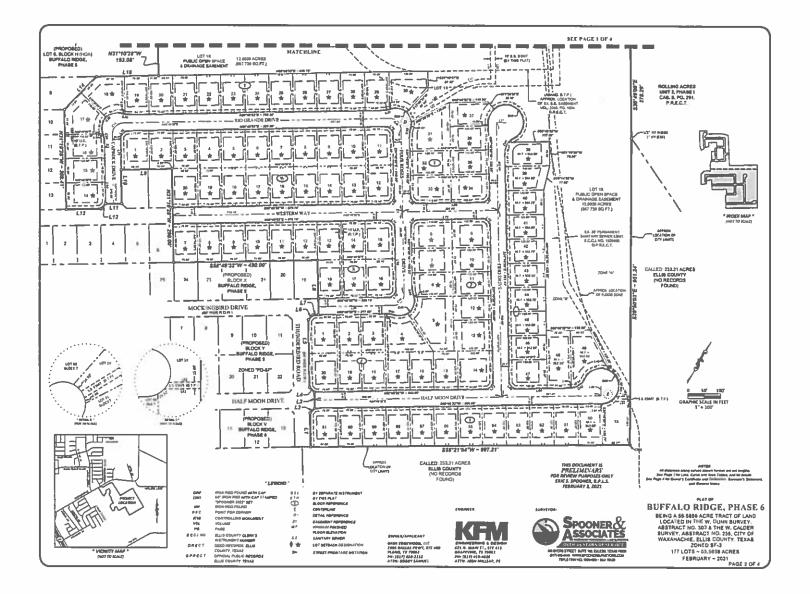
- 1. All utilities, infrastructure, and other required improvements have been installed and a letter of acceptance associated with the utilities and infrastructure installation has been received from the Public Works Department;
- 2. A drainage study has been conducted and/or a traffic impact analysis has been conducted as required by the City's subdivision ordinance.

STAFF CONTACT INFORMATION

Prepared by: Chris Webb Planner <u>cwebb@waxahachie.com</u> Reviewed by: Shon Brooks, AICP Director of Planning sbrooks@waxahachie.com



(6)



							· · · · · ·	
	Date of Table	A DEL TARLE	A STEEL TALKLE	AREA TABLE - IN CONT.	And A TARLE & BLOCK P.	Adda Talmit - microsoft 2	ADDA TADA E - Dr. Color at	
	CUIVE AVOUS LONGTH CHISEARING CHUENOTH	LINE BEAMING CHITANCE	LINE BLANING DISTANCE	LOT BO.PT. ACRES	LOT STAFF. ACRES	LOT #0. PT. (ACNER)	LOT BO FT ACRES	
	and the second second second second second	A 4 Ante inclusion and an	141 4000 1024 20 21 20					
	G1 425.00 18.42 NO7 29.29 E 15.47			12 7004 0.1797	9 000 0.1203	I S I GAD LTIME	14 8880 6.2006	
	C2 475-08 25-47 6427607901 25-77	13 01747371 3127	LAL 064/385210 101.00	12 2347 8 1482	10 7700 411700	30 A 101 A 101 A	17 0000 0.0000	i est sunt in
		and the second second	and a second second second second		10 1100 10.1100	The second second	11 0000 0.3000	COI LEINE
	C3 436.607 15.37 4207.307.477W 16.67	1 101 10 10 10 10 10	100 000 2012 10 00	10 9000 0.1064	11 7758 0.1766	30 12570 0.2047	14 1998 5,2004	
		14 1071110100 21.27	Lin Attractive 71.5r					La tree states a a a state a s
	C0 336.00 127.00 042'40'00'94 127.2Y			10 0000 0.1303	11 7438 8.1787	31 10017 B.3447	16 0000 6,3006	
	and a second second second second second	T0 001.0030.00 320100	131 BAY 2010 BAY 2010					- おうちささなどさささささざめ、ひ.
	Lo BOLDE JOB SE HER JE JOR 71	In Interaction Address		16 1000 0.1363		22 0005 1.2304 F	20 0000 6.2354	
	CA THE C SINGER BATTERIN SHEETS		LIF HH 2012 16 0F	17 3444 4 7341	add a Zada B - in conv.d.	33 (1054 0.001)		WILL WILL TO WILL TO
		LT Descention 1 star 1	133 B17201278 21.27			40 11000 110001		다 갔다 갔다 갔다. !
	. C7 105.00 136.30 1661'20 OFTE 136.07			10 0000 0.1263	107 40.07 40.000	MA 10027 0 0 7371	Add a Tame R - month of T	
		10 001100301W 115.00	Life HH 201278 41 107			the second second		- [제 집 제 집 집 집 집 집 집 집 집 집 집 집 집 집 집 집 집
	CA 34.667 47.66 070/30/11/8 44.667	10 000 00000 101 00	The second second second second	10 9000 0.1363	1 0000 0.0000	34 [mms] 1,2000]	LOT BOJ PT ACRES	
		TH 1004-0035-00 100-04	The managed to be					- Lucia M. and M. and L. 印刷品 L
	CI N.W N.W 1127712W 40W	110 007102010 100.00	LM 21172012W 21.217	30 0000 0.000	2 1000 0.1202		7 0 000 0 0,000	· [2] '말하는 '??? 나는 '??? 김 ([] *]
	with any ter as the improvement of the			47 4345 444		In A sum A sum		
		L11 BMP6F32W 16.3P	LIZ 000'20'52'W 100.00		7 9999 91700	and here and		
	C11 206.07 46.37 00610751W 46.17	141 ANY ANY ANY ANY ANY	a did autobr primburbar has been	213 95141 0.3700	A 1000 0 1303	36 16273 8.2341	b 0000 6 1004	the section and the section of the s
Image: Normal state								
	C12 ZHONE HEAT HIMPITY TO THE	113 007-03237 106-00	100 301101010 167.32	21 9009 0.1303	4 1000 4.1203	a (ene (1.224)	10 0000 0.2000	
	and have been been been been been been been be							비소 성태가 소 기뻐가 소 가 만나는 !
	C13 N.W. 10.00 111.00.75.00 40.00.	L14 Ret4-851821E 141.77	190 #12.36.75.76	23 1900 0.1363	6 1000 0.1303		11 0000 A300A	내 후 승규는 후 승규는 후 승규가에서 다
	the second second second second	111 Automatication in the str	104 200-30-0478 23.44	34 Amm 4 3397		and an in the second	and an and a second	
Image: Normal state						0000 c.3000	10 0000 0.20000	ENVEL MEL MEL 29
Name Name <th< td=""><td>C10 TAKAR 125.17 HAT245/TE 126.08</td><td>110 001 0090 0 06.00</td><td>142 attraction 20.12</td><td>21 1000 0.1953</td><td>4 4144 8.1444</td><td>42 8888 87944</td><td>11 000 0.000</td><td></td></th<>	C10 TAKAR 125.17 HAT245/TE 126.08	110 001 0090 0 06.00	142 attraction 20.12	21 1000 0.1953	4 4144 8.1444	42 8888 87944	11 000 0.000	
Image: Normal state								F5=474E=4===30X3.
Image: Normal state in the state in	C10 200,17 120,07 042707078 124,007		T05 1001.20.73.0 05.16.	20 0000 0.1303		4 000 1,000	14 0000 0.3000	
Normal Name		114 1012 20101 21.27	144 HOP WORK 106 AT					A DAM PROF. RIFFEL
				27 1900 0.0363	1 10 1 1000 10.1303	mm [1.3000]	10 11000 6.2041	
	C10 06.07 06.07 001927790 45.46	T11 1004.36254 0735	LAN 470-1920/10 21.211	to them a prove	11 000 0.000	4. 0.00. 0.000	14 11000 4 1000	
1 1			144 144 147 198					
Normal n	EIN 16.07 17.07 10.07 47.67% 17.77			21 1005 0.100	0 13 0 000 0.1203	4 100 1000	17 4000 6.3000	
1 1		LH INP39127W 1.37	LA7 H13-49327E 21,22					
in a math i	G30 47.09 100.01 070°33'32'8 42.19			30 5772 0.1329	13 0000 0.2534	47 10007 0.2464	10 0000 0.3000	
	COL BASE ISSUE FORTHONIS IN THE	122 00110001W 10540	146 477 1928 21.21	74 000 000				
in an interview inter		123 Apr Strand Link Av	146 0001073700 128 00					
 	C22 16.07 16.17 16.727070 16.00			22 2019 0.101	ANEA TABLE - BLOCK H	40 13407 0.2000	ABLA TABLE - BLOCK 7	
		124 89938147W 22.8V	LT0 M11 0F127E 25/27					
Image: Constrained by the series of	C23 47.09 100.76 817/20/02'W 06.46	124 837774434	174 June construct And the	33 9977 0.2367	1.07 80.PT. ACRES	60 6633 6.2211	LOT BO. FT ACKED	
	014 05.00 (44.10) 000/1000000 14.000		-	41	and the second			
Image: Normal base in the intervention of th	C24 00.00 16.17 300/2012/00 10.00	138 8147479878 32.87	172 0701902018 21.21	34 9578 U.6417	16 6408 6.1931	61 0070 L2100	1 10000 0.3420	
Image: Normal base in the intervention of th	COL 103-07 07-07 002312730 07-77			34 4648 8.2777	11 1 1000 10000	87 0070 0 1017	1 1 1 1 1 1 1 1 1 1 1 1 1 1 1 1 1 1 1 1	*
		The intervention of the	173 018-0P12W [21.3T				2 900 6000	LOT DETAIL
	C21 175 07 06.42 M62'3127'E 06.79	the entertainty of an	174 878-14736-97 10.77	36 9879 0.1361	10 0004 0.1277	63 6673 8,2175	3 8000 8.2000	
								a 7 ten fund STREPT
	C27 228.007 40.007 200700707 04.017	120 0311101478 100-002	L75 03119301E 216-00	37 5010 0.0306	19 0600 0.1203	64 6436 8.2142	4 18199 0.3000	
	[75] 103.00 Jan 10 Jan 10 Jan 10 Jan 17	111 Allerite Man	a fiel of a star star starting of the start	Se Anto Artem			1 1 1 1 1 1 1 1 1 1 1 1 1 1 1 1 1 1 1	
							0 1000 GA127	11-1X9 21
	C21 240.17 102.07 0427484811 101.80	134 897201219 142.80	L77 B31:1070110 100.007	36 8097 0.1308	21 0408 4,1293	10 1014 0.7120	8 9947 82588	
	C36 640.00 136.01 064*1922'W 126.00		L75 (112-0232-W) 31.2T	40 5737 0.3317	. 22 NOON 4.1243	67 6281 8.2126	7 0100 0.2304	내는 관련된 것 이번과 도 왜 집에 다
	The second second second second second	110 0000000 0000	1 Th. Letter statement in the for-					非常的(法定)(法定者) 없는다.
	COL 22776 21.26 21.26 101.00.00.00			41 5776 6.1526	23 0000 0.1202	00 1000 102114	E 11200 E2000	
	C11 770 072 770 17 000707040700 770 97	LAT HER OF STATE SAME	Lat werenerare i gage i	41 4110 A110	34 J 4734 A 444	and a sum is a sum		
					24 4731 4,1088	THE PARE LEAVE	0 10000 0.3420	[[]];]]][]][]]][]]]
	C33 000.007 139.77 000.747907E 139.007	[34] (min.et.25.44) 512.16	TOULING MATLE LETIN.		20 19530 42494	et 2152 1.7000	10 0000 0.7000	
		Line and relation to the state	Lat Land Street Later					
	CH 10.07 (1.11) HI210730'W 19.00			AREA TABLE + BLOCK #	27 8 1040 8,1300	81 10376 8.2343	11 1000 0.2005	
	Phi at the and be beth server at an ar	L40 004*49117E 9 877	1.03 0.00 100 176 1 100 407					
		1111 ann an 111						
			and had make my house of	LOT EBU. PT. ACRES	20 0070 4.1001		12 0000 0.3000	
	Cas Balan Hall Hall Harderard Halan	Let 079727971E 36.007	LM N011212W 106.0F		20 0070 0.1001	AND A TABLE - IN COMM.		
				1 8761 0.1960			13 11920 0.3646	비교회 영고 회사님 고려 이 한다.
		L42 834'36'86'B 8814	UN INFERIMENTAL	1 8761 0.1960			13 11920 0.3646	골랐(:::: 속 밝(:! ~ 광 <u>의 ^</u> -
	C37 90.00 90.10 MITS231E 15.00	L42 834'36'86'B 8814	UN INFERIMENTAL	1 0761 0.1960 2 5000 0.1396	ANDA TABLE - BLOCK T	LOT SG. PT. ACRES	13 11620 8.3646 14 13840 6.2986	골랐(:::: 속 밝(:! ~ 광 <u>의 ^</u> -
	C37 90.00 90.17 0475237E 15.07	142 837'36'36'8 10 14 143 837'36'36'8 13 14 145 837'36'37'8 13 147	100 00012170 01220	1 0761 0.1960 2 5000 0.1396	ANDA TABLE - BLOCK T	LOT SG. PT. ACRES	13 11620 8.3646 14 13840 6.2986	
	C37 90.00 14.11 1475231% 15.00 C34 47.00 100.20 870116287 46.40	142 031'34'84'8 0614 143 007'94'37'8 5547 144 831'35997'9 118.07	100 000*1150*00 043.20* 100 000*3210*00 015.00* 100 000*3210*00 016.00* 100 000*3230*00 000.00*	1 0761 0.1940 2 5000 0.1306 1 5000 0.1306	ANDA TABLE - BLOCK T	LOT SIG PT. ACHES 1 10007 82412	13 11520 0.2046 14 11840 0.2066 16 0000 0.3086	
	C37 60.0F 90.1* Multiszárie 15.0* C38 47.00 108.76 67/mráziné 68.4* C30 66.4# 11.1* 62/mráziné 19.8*	142 031'34'84'8 0614 143 007'94'37'8 5547 144 831'35997'9 118.07	100 000*1150*00 043.20* 100 000*3210*00 015.00* 100 000*3210*00 016.00* 100 000*3230*00 000.00*	1 0701 0.1960 2 0000 0.1206 1 10000 0.1206 4 0000 0.1206	A48A TABLE - 6LOCK T LOT 80.47. AC488 16 8073 4.2298	LOT 85, PT, ADRES + 1007 82,412 2 899 8,200	13 11120 0.3846 14 138.40 0.2966 15 0000 0.2066 16 6000 0.2066	+ dlid + dlid + dlid real (real) (real) (real) trai (real) (r
 	C37 00.0F 90.1* M4TS23TE 15.0* C36 47.00 100.76 67er3d1m2 68.6* C30 04.6# 14.1* 62er3g2m2 19.8#	142 837'34'84'8 6614 143 667'94'8' 8542 144 837'34'84'9 1114 146 663'34'92'9 1124	100 004*1154/w 442.37 1.00 004*5217/w 215.04* 1.07 004*5217/w 206.04* 1.00 004*9219/w 401.04*	1 0701 0.1960 2 0000 0.1206 1 10000 0.1206 4 0000 0.1206	A48A TABLE - 6LOCK T LOT 80.47. AC488 16 8073 4.2298	LOT 85, PT, ADRES + 1007 82,412 2 899 8,200	13 11120 0.3846 14 138.40 0.2966 15 0000 0.2066 16 6000 0.2066	+ dlid + dlid + dlid real (real) (real) (real) trai (real) (r
1 1	C37 90.05 91.17 M4752372 75.05 C34 47.05 100.75 8797162872 36.47 C30 66.667 91.17 0097172872 19.697 C40 66.667 224.62 66697147287 19.87	142 837'34'84'8 6614 143 667'94'8' 8542 144 837'34'84'9 1114 146 663'34'92'9 1124	UB D0F113FW 442.3F UA M0F123FW 343.4F UA M0F114FW 343.4F	1 67.61 0.1164 2 56708 0.1306 1 8608 0.1306 4 0000 0.1306 0 6908 0.1206	A48A TAINE - 04.00X T LOT 00.47 AC488 16 8033 4.2298 16 8228 8.2(10)	LOT 95, P1, ADRES + 1007 83, 412 2 9999 8,2001 3 9989 6,2004	1 1162D 8,3944 14 13840 8,2306 19 8000 8,3086 14 13840 8,2306 17 wmm 8,2066	+ d la + d la + d la real (real) (real) (real) ±====================================
	C37 00.00 90.11 M1752372 75.00 C34 47.00 100.70 8797452872 36.44 C30 66.667 91.17 000*172872 10.667 C40 96.667 224.42 046*371472 53.37	142 837'34'84'8 6614 143 667'94'8' 8542 144 837'34'84'9 1114 146 663'34'92'9 1124	UB D0F113FW 442.3F UA M0F123FW 343.4F UA M0F114FW 343.4F	1 67.61 0.1164 2 56708 0.1306 1 8608 0.1306 4 0000 0.1306 0 6908 0.1206	A48A TAINE - 04.00X T LOT 00.47 AC488 16 8033 4.2298 16 8228 8.2(10)	LOT 95, P1, ADRES + 1007 83, 412 2 9999 8,2001 3 9989 6,2004	1 1162D 8,3944 14 13840 8,2306 19 8000 8,3086 14 13840 8,2306 17 wmm 8,2066	+ d la + d la + d la real (real) (real) (real) ±====================================
	C37 00.007 44.17 M/T62372 19.07 C34 47.00 100.79 879*1072 68.47 C30 04.007 110.79 879*1072 10.847 C30 04.007 111.7 409*1072 10.87 C40 04.007 234.42 64.971478 10.87 C41 05.007 46.307 601*10*15 58.47	142 837'34'84'8 6614 143 667'94'8' 8542 144 837'34'84'9 1114 146 663'34'92'9 1124	UB D47% 1387W 445.20" UA 10075237W 215.00" UA 0075237W 205.00" UA 0075237W 206.00" UA 007527W 6.35"	1 8741 8.1944 2 6408 6.1366 1 8608 0.1386 4 0000 6.1366 0 6400 6.1266 4 8608 6.1286	MBA TABLE BLOCK T LOT BGL FT ACREA 16 1073 BL2210 16 R228 BL2110 10 6306 BL213	LOT 95, P1, AD965 + 1007 83, 412 2 9999 8,200 3 9909 6,2004 4 9000 6,2004	13 11920 8,3544 14 12848 6,2006 19 6000 6,2006 19 6000 6,2006 10 6000 6,2006 10 6000 6,2006 10 6000 6,2006	
	C37 60.687 64.17 MJTS25772 75.697 C84 47.09 107.97 67.9712762 68.497 C80 66.697 19.17 69.9712762 69.897 C60 95.697 19.472 69.47147762 69.877 C41 60.697 64.267 69.6714776 63.47 C42 66.697 59.297 107.9714776 63.47	142 837'34'84'8 6614 143 667'94'8' 8542 144 837'34'84'9 1114 146 663'34'92'9 1124	UB D47% 1387W 445.20" UA 10075237W 215.00" UA 0075237W 205.00" UA 0075237W 206.00" UA 007527W 6.35"	4 67.41 0.1944 2 6408 0.1206 3 8628 0.1206 4 6000 0.1206 6 6600 0.1206 4 8000 0.1266 7 8000 0.1286	MBA TABLE BLOCK T LOT BGL FT ACREA 16 1073 BL2210 16 R228 BL2110 10 6306 BL213	LOT 95, P1, AD965 + 1007 83, 412 2 9999 8,200 3 9909 6,2004 4 9000 6,2004	13 11920 8,3544 14 12848 6,2006 19 6000 6,2006 19 6000 6,2006 10 6000 6,2006 10 6000 6,2006 10 6000 6,2006	
10 10 <td< td=""><td>C37 60.687 64.17 MJTS25772 75.697 C84 47.09 107.97 67.9712762 68.497 C80 66.697 19.17 69.9712762 69.897 C60 95.697 19.472 69.47147762 69.877 C41 60.697 64.267 69.6714776 63.47 C42 66.697 59.297 107.9714776 63.47</td><td>142 837'34'84'8 6614 143 667'94'8' 8542 144 837'34'84'9 1114 146 663'34'92'9 1124</td><td>UB B4F1134W 443.27 UB M6F1217W 315.87 US M6F1217W 316.87 US M6F1217W 316.87 UB M6F1217W 316.87 UB M6F127W 316.87 UB M6F127W 316.87 UB M6F127W 41.67 UB M6F1719W 41.87 UB M6F1717W 65.7 UB M6F1717W 15.87 UB M6F1717W 15.87 UB M6F1717W 15.87</td><td>4 67.41 0.1944 2 6408 0.1206 3 8628 0.1206 4 6000 0.1206 6 6600 0.1206 4 8000 0.1266 7 8000 0.1286</td><td>A48A TABLE - 0LOCKY LOT 0G.FT ACREA 16 1073 8.2236 16 1073 8.2110 16 6206 8.2110 19 6206 8.2110 17 11474 8.2736</td><td>LUT 95,97, ACRES 1 1987 82,97, ACRES 2 1999 82,000 3 9880 82,000 4 9990 8,2000 6 7988 8,2001</td><td>13 11320 8.3964 14 13848 8.2965 19 8000 8.2065 16 6000 8.2065 17 WEM 8.2065 16 9000 8.2065 16 9000 8.2065 17 WEM 8.2065 16 9000 8.2065</td><td></td></td<>	C37 60.687 64.17 MJTS25772 75.697 C84 47.09 107.97 67.9712762 68.497 C80 66.697 19.17 69.9712762 69.897 C60 95.697 19.472 69.47147762 69.877 C41 60.697 64.267 69.6714776 63.47 C42 66.697 59.297 107.9714776 63.47	142 837'34'84'8 6614 143 667'94'8' 8542 144 837'34'84'9 1114 146 663'34'92'9 1124	UB B4F1134W 443.27 UB M6F1217W 315.87 US M6F1217W 316.87 US M6F1217W 316.87 UB M6F1217W 316.87 UB M6F127W 316.87 UB M6F127W 316.87 UB M6F127W 41.67 UB M6F1719W 41.87 UB M6F1717W 65.7 UB M6F1717W 15.87 UB M6F1717W 15.87 UB M6F1717W 15.87	4 67.41 0.1944 2 6408 0.1206 3 8628 0.1206 4 6000 0.1206 6 6600 0.1206 4 8000 0.1266 7 8000 0.1286	A48A TABLE - 0LOCKY LOT 0G.FT ACREA 16 1073 8.2236 16 1073 8.2110 16 6206 8.2110 19 6206 8.2110 17 11474 8.2736	LUT 95,97, ACRES 1 1987 82,97, ACRES 2 1999 82,000 3 9880 82,000 4 9990 8,2000 6 7988 8,2001	13 11320 8.3964 14 13848 8.2965 19 8000 8.2065 16 6000 8.2065 17 WEM 8.2065 16 9000 8.2065 16 9000 8.2065 17 WEM 8.2065 16 9000 8.2065	
 	C27 00.07 14.17 MrR237T 19.07 C34 47.00 160.76 69.97 69.97 69.47 C36 47.00 160.77 69.97 69.47 69.47 C36 69.07 19.17 69.97 19.87 69.47 C46 69.07 224.42 69.471.47 19.37 69.47 C41 0.049 69.397 69.471.47 10.437 69.47 C42 0.0497 69.397 69.977.977 19.87 69.27	142 837'34'84'8 6614 143 667'94'8' 8542 144 837'34'84'9 1114 146 663'34'92'9 1124	100 864° 128'00 442.30' 640 866° 528'00 916.81' 167 866° 528'00 916.81' 168 866° 528'00 916.81' 168 866° 528'00 916.81' 168 866° 528'00 81.64' 168 866° 527'00 63.87' 168 866° 627'00' 63.87' 161 810' 867'00' 91.82' 161 806' 867'00' 93.87'	1 0741 0.1540 2 6400 0.1396 1 8400 0.1396 4 8400 0.1396 0 6400 0.1396 4 8400 0.1396 0 6400 0.1396 4 8400 0.1396 0 6400 0.1396 0 8400 0.1396 0 8400 0.1396	ANDA TABLE - 01.0001 Y LOT 00.472 ACREE 14 0073 0.2301 19 0208 0.2110 19 0208 0.2110 17 11614 0.2726 19 12620 0.2012	LUT 95, 17, ACHES + 10017 8,2413 2 9990 8,2000 3 9860 6,3000 4 9900 6,3000 6 9988 6,3000 0 9988 6,3000	13 11320 8.3964 14 13848 8.2965 19 8000 8.2065 16 6000 8.2065 17 WEM 8.2065 16 9000 8.2065 16 9000 8.2065 17 WEM 8.2065 16 9000 8.2065	
 	C27 00.07 14.17 MrR237T 19.07 C34 47.00 160.76 69.97 69.97 69.47 C36 47.00 160.77 69.97 69.47 69.47 C36 69.07 19.17 69.97 19.87 69.47 C46 69.07 224.42 69.471.47 19.37 69.47 C41 0.049 69.397 69.471.47 10.437 69.47 C42 0.0497 69.397 69.977.977 19.87 69.27	142 837'34'84'8 6614 143 667'94'8' 8542 144 837'34'84'9 1114 146 663'34'92'9 1124	100 864° 128'00 442.30' 640 866° 528'00 916.81' 167 866° 528'00 916.81' 168 866° 528'00 916.81' 168 866° 528'00 916.81' 168 866° 528'00 81.64' 168 866° 527'00 63.87' 168 866° 627'00' 63.87' 161 810' 867'00' 91.82' 161 806' 867'00' 93.87'	1 0741 0.1540 2 6400 0.1396 1 8400 0.1396 4 8400 0.1396 0 6400 0.1396 4 8400 0.1396 0 6400 0.1396 4 8400 0.1396 0 6400 0.1396 0 8400 0.1396 0 8400 0.1396	ANDA TABLE - 01.0001 Y LOT 00.472 ACREE 14 0073 0.2301 19 0208 0.2110 19 0208 0.2110 17 11614 0.2726 19 12620 0.2012	LUT 95, 17, ACHES + 10017 8,2413 2 9990 8,2000 3 9860 6,3000 4 9900 6,3000 6 9988 6,3000 0 9988 6,3000	13 11320 8.3964 14 13848 8.2965 19 8000 8.2065 16 6000 8.2065 17 WEM 8.2065 16 9000 8.2065 16 9000 8.2065 17 WEM 8.2065 16 9000 8.2065	.15.000 Co. 11.07.1 .15.000 C
¹	127 0.067 0.471 0.17122172 13.067 C34 0.100 100.71 0.07112172 13.067 C34 0.067 11.17 0.0711272 13.067 C40 0.067 13.147 0.06711272 13.067 C40 0.067 13.147 0.0671127 13.067 C41 0.067 0.3427 0.0671127 13.067 C41 0.067 0.3427 0.0771077 13.067 C41 0.067 0.3427 0.0771077 13.067 C424 0.067 0.147 0.167 0.167	142 837'34'84'8 6614 143 667'94'8' 8542 144 837'34'84'9 1114 146 663'34'92'9 1124	IDB BAPE INPRO 6412.07 640 MOPE SET VIC 941.08 647 MOPE SET VIC 941.08 648 MOPE SET VIC 643.04 649 MOPE SET VIC 643.04 640 MOPE SET VIC 643.04 640 MOPE SET VIC 643.04 640 MOPE SET VIC 643.04 641 MOPE SET VIC 643.04 643 MOPE MERT VIC 644.04 644 MOPE SET VIC 643.04 645 MOPE SET VIC 643.04 646 MOPE SET VIC 644.04	1 0741 6.954 2 6600 6.1366 4 0600 6.1366 4 0600 6.1366 4 0600 6.1366 4 0600 6.1366 4 0600 6.1366 4 0600 6.1366 6 6000 6.1366 6 6000 6.1366 6 6022 6.1362	ARBA TABLE - BLOCK Y LOT BG, CT ACRES 19 803 8.228 19 8228 8.2110 19 8056 4.2113 17 11874 8.2729 19 0665 8.200	LUT (PG.PT. ALDRES) (0077 E.24(3) 2 J999 E.2004 3 5500 6.2004 4 5000 6.2004 6 5999 6.2004 7 6900 6.2004 7 6900 6.2004	11 1120 8,2564 14 1380 6,2506 19 0000 6,2006 19 9000 6,2006 19 0000 6,2006 19 9000 6,2006 19 9000 6,2006 19 9000 6,2006 19 9000 6,2006	
¹	C37 60.07 94.07 MarkS237E 19.07 C48 47.00 100.76 Structures 40.47 C48 47.00 100.77 Structures 40.47 C49 60.07 100.77 Structures 10.87 C40 64.07 50.47 50.37 50.47 C41 60.07 64.37 60.07 51.47 C42 64.07 64.397 60.1707 51.47 C43 64.07 63.377 61.37 61.37 C44 64.07 63.37 69.07 61.07 61.07 C44 64.07 70.77 10.07 10.07 10.07 10.07 C44 64.07 70.77 10.07 10.07 10.07 10.07	142 837'34'84'8 6614 143 667'94'8' 8542 144 837'34'84'9 1114 146 663'34'92'9 1124	IDB BAPE INPRO 6412.07 640 MOPE SET VIC 941.08 647 MOPE SET VIC 941.08 648 MOPE SET VIC 643.04 649 MOPE SET VIC 643.04 640 MOPE SET VIC 643.04 640 MOPE SET VIC 643.04 640 MOPE SET VIC 643.04 641 MOPE SET VIC 643.04 643 MOPE MERT VIC 644.04 644 MOPE SET VIC 643.04 645 MOPE SET VIC 643.04 646 MOPE SET VIC 644.04	1 6741 6.1964 2 6600 6.1966 3 6000 6.1366 4 6000 6.1366 6 6000 6.1366 6 6000 6.1366 7 6000 6.1366 8 6002 6.1366 9 6002 6.1366 9 6002 4.1366 9 6622 4.1366 9 6423 4.1366	ARGA TABLE - BLOCK T LOT BG. CT ACREE 16 8973 4.2988 19 8278 4.2110 19 8278 4.2110 19 8278 4.2110 19 1242 4.2000 10 72424 4.2000 10 72424 4.2000 10 8208 4.2000 10 8208 4.2000	LUT (4C_17) ALDRES 1 (1987) ALDRES 2 1999 ALDRES 4 1990 ALDRES 4 1990 ALDRES 6 1989 ALDRES 6 1989 ALDRES 6 1990 ALDRES 6 1990 ALDRES	11 1120 8,2544 14 1380 6,2006 19 0000 5,006 17 NUM 6,2006 16 9000 6,2006 17 NUM 6,2006 16 9000 6,2006 16 9000 6,2006 16 9000 6,2006 10 10007 6,3105	
¹¹ / _{14.84} ^{12.247} ^{14.847} ^{12.847} ^{14.847} ^{16.847} ^{16.847} ^{16.847} ^{16.847} ^{16.847}	C37 60.07 94.07 MarkS237E 19.07 C48 47.00 100.76 Structures 40.47 C48 47.00 100.77 Structures 40.47 C49 60.07 100.77 Structures 10.87 C40 64.07 50.47 50.37 50.47 C41 60.07 64.37 60.07 51.47 C42 64.07 64.397 60.1707 51.47 C43 64.07 63.377 61.37 61.37 C44 64.07 63.37 69.07 61.07 61.07 C44 64.07 70.77 10.07 10.07 10.07 10.07 C44 64.07 70.77 10.07 10.07 10.07 10.07	142 837'34'84'8 6614 143 667'94'8' 8542 144 837'34'84'9 1114 146 663'34'92'9 1124	IDB BAPE INPRO 6412.07 640 MOPE SET VIC 941.08 647 MOPE SET VIC 941.08 648 MOPE SET VIC 643.04 649 MOPE SET VIC 643.04 640 MOPE SET VIC 643.04 640 MOPE SET VIC 643.04 640 MOPE SET VIC 643.04 641 MOPE SET VIC 643.04 643 MOPE MERT VIC 644.04 644 MOPE SET VIC 643.04 645 MOPE SET VIC 643.04 646 MOPE SET VIC 644.04	1 6741 6.1964 2 6600 6.1966 3 6000 6.1366 4 6000 6.1366 6 6000 6.1366 6 6000 6.1366 7 6000 6.1366 8 6002 6.1366 9 6002 6.1366 9 6002 4.1366 9 6622 4.1366 9 6423 4.1366	ARGA TABLE - BLOCK T LOT BG. CT ACREE 16 8973 4.2988 19 8278 4.2110 19 8278 4.2110 19 8278 4.2110 19 1242 4.2000 10 72424 4.2000 10 72424 4.2000 10 8208 4.2000 10 8208 4.2000	LUT (4C_17) ALDRES 1 (1987) ALDRES 2 1999 ALDRES 4 1990 ALDRES 4 1990 ALDRES 6 1989 ALDRES 6 1989 ALDRES 6 1990 ALDRES 6 1990 ALDRES	11 1120 8,2544 14 1380 6,2006 19 0000 5,006 17 NUM 6,2006 16 9000 6,2006 17 NUM 6,2006 16 9000 6,2006 16 9000 6,2006 16 9000 6,2006 10 10007 6,3105	
¹¹ / ₂	C.7 00.07 14.17 M/15237E 19.07 CM 47.00 100.70 20.74 20.97 40.47 CM 47.00 100.77 20.97 40.47 20.97 20.97 CM 60.07 101.77 20.97 10.807 20.97	142 837'34'84'8 6614 143 667'94'8' 8542 144 837'34'84'9 1114 146 663'34'92'9 1124	IDB BAPE INPRO 6412.07 640 MOPE SET VIC 941.08 647 MOPE SET VIC 941.08 648 MOPE SET VIC 643.04 649 MOPE SET VIC 643.04 640 MOPE SET VIC 643.04 640 MOPE SET VIC 643.04 640 MOPE SET VIC 643.04 641 MOPE SET VIC 643.04 643 MOPE MERT VIC 644.04 644 MOPE SET VIC 643.04 645 MOPE SET VIC 643.04 646 MOPE SET VIC 644.04	1 9741 6.1544 2 6600 4.1566 3 8600 4.1566 4 6600 4.1366 4 6600 4.1266 7 8600 4.1266 7 8600 4.1266 7 8600 4.1266 9 6621 4.1326 9 6622 4.1326 10 6724 4.1326 10 6726 4.1326	Angla T Anali, E - (B, Ocir, Y) LOT BO, 477 Ac/R82 14 BOT3 6,2296 19 C206 6,2736 10 D426 6,2396 30 0000 6,2096 31 BOR6 6,2096	LUT 45, 17, ALDRES 1 10027 8,2413 2 10007 8,2413 3 5600 6,3004 4 1000 6,3004 6 9880 6,3004 7 6000 6,3004 7 6000 6,3004 9 9880 6,3004 9 9880 6,3004 9 9880 6,3004 9 9880 6,3004	11 1100 8,2564 14 1386 6,2506 19 0000 6,3066 19 0000 6,3066 10 0000 6,3066 10 0000 6,3066 10 0000 6,3066 10 0000 6,3066 10 0000 6,3066 10 10000 6,3066 10 10000 6,3066 10 10000 6,3066 10 10000 6,3066 10 10000 6,3066 10 10000 6,3066 10 10000 6,3066 10 10000 6,3066 10 10000 6,3066 10 10000 6,3066 10 10000 6,3066 10 10000 6,3066 10 10000 6,3066 10 10000 10000 10 10000 10000	A MUREMY A MURE
	C.7 00.07 14.17 M/15237E 19.07 CM 47.00 100.70 20.74 20.97 40.47 CM 47.00 100.77 20.97 40.47 20.97 20.97 CM 60.07 101.77 20.97 10.807 20.97	142 837'34'84'8 6614 143 667'94'8' 8542 144 837'34'84'9 1114 146 663'34'92'9 1124	IDB BAPE INPRO 6412.07 640 MOPE SET VIC 941.08 647 MOPE SET VIC 941.08 648 MOPE SET VIC 643.04 649 MOPE SET VIC 643.04 640 MOPE SET VIC 643.04 640 MOPE SET VIC 643.04 640 MOPE SET VIC 643.04 641 MOPE SET VIC 643.04 643 MOPE MERT VIC 644.04 644 MOPE SET VIC 643.04 645 MOPE SET VIC 643.04 646 MOPE SET VIC 644.04	1 9741 6.1544 2 6600 4.1566 3 8600 4.1566 4 6600 4.1366 4 6600 4.1266 7 8600 4.1266 7 8600 4.1266 7 8600 4.1266 9 6621 4.1326 9 6622 4.1326 10 6724 4.1326 10 6726 4.1326	Angla T Anali, E - (B, Ocir, Y) LOT BO, 477 Ac/R82 14 BOT3 6,2296 19 C206 6,2736 10 D426 6,2396 30 0000 6,2096 31 BOR6 6,2096	LUT 45, 17, ALDRES 1 10027 8,2413 2 10007 8,2413 3 5600 6,3004 4 1000 6,3004 6 9880 6,3004 7 6000 6,3004 7 6000 6,3004 9 9880 6,3004 9 9880 6,3004 9 9880 6,3004 9 9880 6,3004	11 1100 8,2564 14 1386 6,2506 19 0000 6,3066 19 0000 6,3066 10 0000 6,3066 10 0000 6,3066 10 0000 6,3066 10 0000 6,3066 10 0000 6,3066 10 10000 6,3066 10 10000 6,3066 10 10000 6,3066 10 10000 6,3066 10 10000 6,3066 10 10000 6,3066 10 10000 6,3066 10 10000 6,3066 10 10000 6,3066 10 10000 6,3066 10 10000 6,3066 10 10000 6,3066 10 10000 6,3066 10 10000 10000 10 10000 10000	A MUREMAN A MUREMAN
Image:	C27 00.07 14.17 MirS297E 19.07 C34 47.00 100.70 Mirst Card A.47 C30 64.07 Mirst Card A.47 C30 64.07 Mirst Card A.47 C40 91.07 Right Card A.47 C40 91.07 Right Card A.47 C41 94.07 S.43.07 Mirst Card C41 94.07 S.43.07 Mirst Card C42 64.07 64.397 Mirst Card Mirst Card C43 94.07 S.43.07 Mirst Card Mirst Card C44 94.07 19.17 Mirst Card Mirst Card C45 94.07 19.17 Mirst Card Mirst Card C44 94.07 19.07 19.07 Mirst Card C45 94.07 19.17 Mirst Card Mirst Card C46 94.07 19.267 19.27 19.07	142 837'34'84'8 6614 143 667'94'8' 8542 144 837'34'84'9 1114 146 663'34'92'9 1124	IDB BAPE INPRO 6412.07 640 MOPE SET VIC 941.08 647 MOPE SET VIC 941.08 648 MOPE SET VIC 643.04 649 MOPE SET VIC 643.04 640 MOPE SET VIC 643.04 640 MOPE SET VIC 643.04 640 MOPE SET VIC 643.04 641 MOPE SET VIC 643.04 643 MOPE MERT VIC 644.04 644 MOPE SET VIC 643.04 645 MOPE SET VIC 643.04 646 MOPE SET VIC 644.04	1 0741 0.4144 2 6400 0.1364 1 6600 0.1364 4 6400 0.1364 4 6400 0.1364 4 6400 0.1364 4 6400 0.1364 6 6400 0.1364 7 9600 0.1364 0 6452 0.1362 10 6728 0.1362 11 6.1324 0.1322 10 6728 0.1362 11 0.132 0.1322	AABJA TAMEE G, OCX Y LOTY BA, FT AABJA TAMEE G, OCX Y LOTY BA, FT AABBA TAMEE G, OCX Y 14 19973 15 82218 16 89973 17 11814 18 82704 19 9065 30 0000 21 BABBA 22 6080	L27 45 77. 42.065 1 (6027) 2.341 2.301 2 9990 6.2011 3.001 4 9900 5.2004 6 4 9900 5.2004 6 6 9990 5.2004 6 7 9900 6.2004 6 9 9990 6.2004 6 9 9990 6.2004 6 9 9990 6.2004 6 9 9990 6.2004 6 9 9990 6.2004 6 9 9990 6.2004 6	11 1120 8.2564 14 1380 6.2906 19 0000 6.3006 19 0000 6.3006 19 0000 6.3006 19 0000 6.3006 19 0000 6.3006 19 0000 6.3006 19 0000 6.3006 10 0000 6.3006 10 1000 6.2006 20 4.3006 6.2006 20 1007 6.271 Vieture 1.071 16	A MUREMY A MURE
Image:	C27 00.07 14.17 MirS297 19.07 C48 47.00 100.76 Strint Carry 1 19.07 C48 47.00 100.77 Strint Carry 1 19.07 C49 69.07 101.77 Strint Carry 1 19.07 C41 00.07 60.20 Mir 107 (11V) 53.47 C41 00.07 60.20 Mir 107 (11V) 53.47 C41 00.07 60.20 Mir 107 (11V) 53.47 C41 00.07 60.20 Mir 207 (11V) 53.47 C43 60.07 10.17 Mir 207 (11V) 53.47 C44 60.47 10.17 Mir 207 (11V) 53.47 C45 10.47 10.17 Mir 207 (11V) 53.47 C46 10.47 10.17 Mir 207 (11V) 53.47 C46 10.47 10.47 10.47 10.47 C47 10.44 12.347 Auge (11V) 12.377	142 837'34'84'8 6614 143 667'94'8' 8542 144 837'34'84'9 1114 146 663'34'92'9 1124	IDB BAPE INPRO 6412.07 640 MOPE SET VIC 941.08 647 MOPE SET VIC 941.08 648 MOPE SET VIC 643.04 649 MOPE SET VIC 643.04 640 MOPE SET VIC 643.04 640 MOPE SET VIC 643.04 640 MOPE SET VIC 643.04 641 MOPE SET VIC 643.04 643 MOPE MERT VIC 644.04 644 MOPE SET VIC 643.04 645 MOPE SET VIC 643.04 646 MOPE SET VIC 644.04	1 0741 0.4144 2 6400 0.1364 1 6600 0.1364 4 6400 0.1364 4 6400 0.1364 4 6400 0.1364 4 6400 0.1364 6 6400 0.1364 7 9600 0.1364 0 6452 0.1362 10 6728 0.1362 11 6.1324 0.1322 10 6728 0.1362 11 0.132 0.1322	AABJA TAMEE G, OCX Y LOTY BA, FT AABJA TAMEE G, OCX Y LOTY BA, FT AABBA TAMEE G, OCX Y 14 19973 15 82218 16 89973 17 11814 18 82704 19 9065 30 0000 21 BABBA 22 6080	L27 45 77. 42.065 1 (6027) 2.341 2.301 2 9990 6.2011 3.001 4 9900 5.2004 6 4 9900 5.2004 6 6 9990 5.2004 6 7 9900 6.2004 6 9 9990 6.2004 6 9 9990 6.2004 6 9 9990 6.2004 6 9 9990 6.2004 6 9 9990 6.2004 6 9 9990 6.2004 6	11 1120 8.2564 14 1380 6.2906 19 0000 6.3006 19 0000 6.3006 19 0000 6.3006 19 0000 6.3006 19 0000 6.3006 19 0000 6.3006 19 0000 6.3006 10 0000 6.3006 10 1000 6.2006 20 4.3006 6.2006 20 1007 6.271 Vieture 1.071 16	A MUREMY A MURE
Image: Displayed biology Image: Displaye	C27 00.07 14.17 MirS297 19.07 C48 47.00 100.76 Strint Carry 1 19.07 C48 47.00 100.77 Strint Carry 1 19.07 C49 69.07 101.77 Strint Carry 1 19.07 C41 00.07 60.20 Mir 107 (11V) 53.47 C41 00.07 60.20 Mir 107 (11V) 53.47 C41 00.07 60.20 Mir 107 (11V) 53.47 C41 00.07 60.20 Mir 207 (11V) 53.47 C43 60.07 10.17 Mir 207 (11V) 53.47 C44 60.47 10.17 Mir 207 (11V) 53.47 C45 10.47 10.17 Mir 207 (11V) 53.47 C46 10.47 10.17 Mir 207 (11V) 53.47 C46 10.47 10.47 10.47 10.47 C47 10.44 12.347 Auge (11V) 12.377	142 837'34'84'8 6614 143 667'94'8' 8542 144 837'34'84'9 1114 146 663'34'92'9 1124	IDB BAPE INPRO 6412.07 640 MOPE SET VIC 941.08 647 MOPE SET VIC 941.08 648 MOPE SET VIC 643.04 649 MOPE SET VIC 643.04 640 MOPE SET VIC 643.04 640 MOPE SET VIC 643.04 640 MOPE SET VIC 643.04 641 MOPE SET VIC 643.04 643 MOPE MERT VIC 644.04 644 MOPE SET VIC 643.04 645 MOPE SET VIC 643.04 646 MOPE SET VIC 644.04	1 6741 6746 2 6601 4.196 3 6602 4.196 4 6020 4.196 6 6020 4.196 6 6020 4.196 6 6020 4.196 6 6020 4.196 7 6068 4.196 6 6020 4.196 6 6020 4.196 6 6020 4.196 6 6020 4.196 6 6020 4.196 0 6727 4.196 0 6728 4.192 10 6728 4.192 12 6.642 4.198	Añg.a Tanitz, e G. Cock Y L077 BA, FZ AccReg 16 B973 6,2296 16 B973 6,2296 16 B973 6,2296 17 11816 6,2773 19 13428 6,2396 19 13428 6,2006 30 0006 6,2006 31 80,000 6,2006 31 80,000 6,2006 23 6066 6,2000	LOT 45,37 ACM05 1 0007 8,2101 2 0000 8,2001 2 0000 8,2001 4 0000 8,2001 6 0000 8,2001 9 0000 8,2001 9 0000 8,2001 9 0000 8,2001 9 0000 8,2001 9 0000 8,2001 10 0000 4,2000 11 16640 8,4003	11 1120 8.2564 14 1380 6.2506 19 0000 6.3006 19 0000 6.3006 19 0000 6.3006 19 0000 6.3006 19 0000 6.3006 19 0000 6.3006 19 0000 6.3006 10 0000 6.3006 10 1000 6.2006 20 4.3006 6.2006 20 1007 6.271 Vieture 1.071 16	A MUREMY A MURE
Image: Displayed biology Image: Displaye	C27 00.07 14.17 MirS297 19.07 C48 47.00 100.76 Strint Carry 1 19.07 C48 47.00 100.77 Strint Carry 1 19.07 C49 69.07 101.77 Strint Carry 1 19.07 C41 00.07 60.20 Mir 107 (11V) 53.47 C41 00.07 60.20 Mir 107 (11V) 53.47 C41 00.07 60.20 Mir 107 (11V) 53.47 C41 00.07 60.20 Mir 207 (11V) 53.47 C43 60.07 10.17 Mir 207 (11V) 53.47 C44 60.47 10.17 Mir 207 (11V) 53.47 C45 10.47 10.17 Mir 207 (11V) 53.47 C46 10.47 10.17 Mir 207 (11V) 53.47 C46 10.47 10.47 10.47 10.47 C47 10.44 12.347 Auge (11V) 12.377	142 837'34'84'8 6614 143 667'94'8' 8542 144 837'34'84'9 1114 146 663'34'92'9 1124	IDB BAPE INPRO 6412.07 640 MOPE SET VIC 941.08 647 MOPE SET VIC 941.08 648 MOPE SET VIC 643.04 649 MOPE SET VIC 643.04 640 MOPE SET VIC 643.04 640 MOPE SET VIC 643.04 640 MOPE SET VIC 643.04 641 MOPE SET VIC 643.04 643 MOPE MERT VIC 644.04 644 MOPE SET VIC 643.04 645 MOPE SET VIC 643.04 646 MOPE SET VIC 644.04	1 6741 64444 2 6600 4.1964 3 6600 4.196 4 0600 4.196 4 6000 4.196 6 6000 4.196 6 6000 4.196 6 6000 4.196 6 6000 4.196 0 6201 4.196 0 622 4.1262 10 6.276 4.196 0 622 4.1262 11 6.776 4.196 12 6.452 4.1262 14 6.196 4.196 12 6.477 4.196 12 6.442 4.196 14 846 4.197	AABJA TAABLE - GLOCK 7 LOT BA.77 ACREE 14 9973 AL2116 14 9974 AL2116 14 8095 AL2116 19 1968 AL2113 19 1116 AL2000 38 4000 L2000 31 B000 L2000 22 8486 L2000 23 A000 L2000 24 C000 L3000 25 A000 L3000	L27 6% 3% 7% A2465 1 0007 L2413 2 460 L2461 3 460 L2661 4 900 L2061 6 689 L2061 7 9000 L2061 6 689 L2061 7 9000 L2061 8 9000 L2061 9 9000 L2061	11 1120 8.2564 14 1380 6.2506 19 0000 6.3006 19 0000 6.3006 19 0000 6.3006 19 0000 6.3006 19 0000 6.3006 19 0000 6.3006 19 0000 6.3006 10 0000 6.3006 10 1000 6.2006 20 4.3006 6.2006 20 1007 6.271 Vieture 1.071 16	A MUREMY A MURE
Image: Transmit and the state of the sta	C27 00.07 14.17 MirS297 19.07 C48 47.00 100.76 Strint Carry 1 19.07 C48 47.00 100.77 Strint Carry 1 19.07 C49 69.07 101.77 Strint Carry 1 19.07 C41 00.07 60.20 Mir 107 (11V) 53.47 C41 00.07 60.20 Mir 107 (11V) 53.47 C41 00.07 60.20 Mir 107 (11V) 53.47 C41 00.07 60.20 Mir 207 (11V) 53.47 C43 60.07 10.17 Mir 207 (11V) 53.47 C44 60.47 10.17 Mir 207 (11V) 53.47 C45 10.47 10.17 Mir 207 (11V) 53.47 C46 10.47 10.17 Mir 207 (11V) 53.47 C46 10.47 10.47 10.47 10.47 C47 10.44 12.347 Auge (11V) 12.377	142 837'34'84'8 6614 143 667'94'8' 8542 144 837'34'84'9 1114 146 663'34'92'9 1124	IDB BAPE INFO 6412.0F 640 MOPE SET VM 941.0F 647 MOPE SET VM 941.0F 648 MOPE SET VM 941.0F 649 MOPE SET VM 941.0F 640 MOPE SET VM 641.0F 640 MOPE SET VM 643.0F 641 MOPE SET VM 643.0F 643 MOPE SET VM 643.0F 644 MOPE SET VM 643.0F 645 MOPE SET VM 643.0F 645 MOPE SET VM 643.0F	1 6741 64444 2 6600 4.1964 3 6600 4.196 4 0600 4.196 4 6000 4.196 6 6000 4.196 6 6000 4.196 6 6000 4.196 6 6000 4.196 0 6201 4.196 0 622 4.1262 10 6.276 4.196 0 622 4.1262 11 6.776 4.196 12 6.452 4.1262 14 6.196 4.196 12 6.477 4.196 12 6.442 4.196 14 846 4.197	AABJA TAABLE - GLOCK 7 LOT BA.77 ACREE 14 9973 AL2116 14 9974 AL2116 14 8095 AL2116 19 1968 AL2113 19 1116 AL2000 38 4000 L2000 31 B000 L2000 22 8486 L2000 23 A000 L2000 24 C000 L3000 25 A000 L3000	L27 6% 3% 7% A2465 1 0007 L2413 2 460 L2461 3 460 L2661 4 900 L2061 6 689 L2061 7 9000 L2061 6 689 L2061 7 9000 L2061 8 9000 L2061 9 9000 L2061	11 11/100 B.2564 14 1380 6.2506 19 0000 6.2006 19 0000 6.2006 10 10000 6.2006 10 9000 6.2006 10 9000 6.2006 10 9000 6.2006 10 9000 6.2006 10 9000 6.2006 10 9000 6.2006 10 9000 6.2006 10 9000 6.2006 10 9000 6.2006 10 9000 6.2006 10 9000 6.2006 10 9000 6.2006 10 9000 6.2006 10 9000 6.2006 10 9000 6.2006 10 9000 6.2006 10 10 10 10 10 10 10 10 10	A MUREMY A MURE
2 200 4.1311 27 000 1.306 1 000 6.306 EXCL SPORTER AFLE 1 100 1.306 1 000 1.306 1 000 6.306 1 100 1.306 1 000 1.306 1 000 1.306 1 000 1.306 1 000 1.306 1 000 1.306 1 000 1.306 1 1 000 1 000 1 000 1 000 1.306 1 1 000 1 000 1 000 1 1 000 1.306 1 1 1 000 1 000 1 000 1 1 000 1.306 1 1 1 000 1 000 1 000 1 1 000 1.306 1	C27 00.07 14.17 MirS297 19.07 C48 47.00 100.76 Strint Carry 1 19.07 C48 47.00 100.77 Strint Carry 1 19.07 C49 69.07 101.77 Strint Carry 1 19.07 C41 00.07 60.20 Mir 107 (11V) 53.47 C41 00.07 60.20 Mir 107 (11V) 53.47 C41 00.07 60.20 Mir 107 (11V) 53.47 C41 00.07 60.20 Mir 207 (11V) 53.47 C43 60.07 10.17 Mir 207 (11V) 53.47 C44 60.47 10.17 Mir 207 (11V) 53.47 C45 10.47 10.17 Mir 207 (11V) 53.47 C46 10.47 10.17 Mir 207 (11V) 53.47 C46 10.47 10.47 10.47 10.47 C47 10.44 12.347 Auge (11V) 12.377	142 837'34'84'8 6614 143 667'94'8' 8542 144 837'34'84'9 1114 146 663'34'92'9 1124	IDB BAPE INFO 6412.0F 640 MOPE SET VM 941.0F 647 MOPE SET VM 941.0F 648 MOPE SET VM 941.0F 649 MOPE SET VM 941.0F 640 MOPE SET VM 641.0F 640 MOPE SET VM 643.0F 641 MOPE SET VM 643.0F 643 MOPE SET VM 643.0F 644 MOPE SET VM 643.0F 645 MOPE SET VM 643.0F 645 MOPE SET VM 643.0F	1 0741 0,4144 2 6600 0,196 4 6600 0,196 4 6600 0,196 4 6600 0,196 4 6600 0,196 4 6600 0,196 4 6600 0,196 4 6600 0,196 4 6600 0,196 4 6600 0,196 4 6600 0,196 4 6602 0,196 4 6602 0,196 4 6602 0,196 4 6602 0,196 4 6602 0,196 4 6602 0,196 4 6602 0,196 4 6404 0,196 1 6474 0,196 1 6423 0,196 1 6423 0,196 1 6427 0,190	Andja Tamilji - Go, Ocix T LOT BA, FZ Achea 14 1973 4.2216 14 1973 4.216 14 1973 4.216 14 1973 4.216 15 4.216 2102 16 6306 4.2196 19 0405 6.2106 30 0000 4.2966 31 Bolling 6.2000 23 0006 4.2966 24 0006 4.2966	LOT BQ F1 ACMR5 V 0007 L2413 V 0007 L2413 V 0000 L2061 V 0000 L2061 V 0000 L2064 4 9000 L2064 4 9000 L2064 7 0000 L2064 9 0000 L2064 10 0000 L2064 11 Floop L2064 12 M000 L2064 13 6000 L2064	1 1120 8,254 14 1380 6,2506 19 0000 6,3006 19 0000 6,2006 19 0000 6,2006 19 0000 6,2006 19 0000 6,2006 19 0000 6,2006 19 0000 6,2006 10 1000 6,2006 10 1000 6,2006 10 1000 6,2006 10 1000 6,2006 10 1000 6,2006 10 1000 6,2006 10 1000 6,2006 10 1000 6,2006 10 1000 6,2006 10 1000 10,2006 10 10,2009 10,2009	A MUREMY A MURE
And are in the set of	C37 60.007 94.07 Mar \$25.707 19.807 C34 47.00 100.70 \$20.71 \$20.407 \$10.807 C34 64.00 100.77 \$20.717 \$10.807 \$20.407 \$10.807 C44 94.00 \$20.407 \$60.807 \$10.177 \$10.807 \$10.807 C44 94.00 \$40.307 \$60.307 \$60.307 \$10.807 \$10.807 C44 94.00 \$10.307 \$10.907 \$10.807 \$10.807 \$10.807 C44 94.007 \$10.807 \$10.907 \$10.907 \$10.807 \$10.807 C44 94.007 \$10.177 \$10.907 \$10.907 \$10.807 \$10.807 C44 \$10.407 \$10.177 \$10.9077 \$10.907 \$10.907 \$10.907 C44 \$10.847 \$10.177 \$10.90777 \$10.807 \$10.807 \$10.807 C44 \$10.844 \$12.847 \$40.9077777 \$10.807 \$10.907 \$10.9077 \$10.907 \$10.907 </td <td>142 837'34'84'8 6614 143 667'94'8' 8542 144 837'34'84'9 1114 146 663'34'92'9 1124</td> <td>IDB BAPE INFO 6412.0F 640 MOPE SET VM 941.0F 647 MOPE SET VM 941.0F 648 MOPE SET VM 941.0F 649 MOPE SET VM 941.0F 640 MOPE SET VM 641.0F 640 MOPE SET VM 643.0F 641 MOPE SET VM 643.0F 643 MOPE SET VM 643.0F 644 MOPE SET VM 643.0F 645 MOPE SET VM 643.0F 645 MOPE SET VM 643.0F</td> <td>1 0741 0,4144 2 6600 0,196 4 6600 0,196 4 6600 0,196 4 6600 0,196 4 6600 0,196 4 6600 0,196 4 6600 0,196 4 6600 0,196 4 6600 0,196 4 6600 0,196 4 6600 0,196 4 6602 0,196 4 6602 0,196 4 6602 0,196 4 6602 0,196 4 6602 0,196 4 6602 0,196 4 6602 0,196 4 6404 0,196 1 6474 0,196 1 6423 0,196 1 6423 0,196 1 6427 0,190</td> <td>Andja Tamilji - Go, Ocix T LOT BA, FZ Achea 14 1973 4.2216 14 1973 4.216 14 1973 4.216 14 1973 4.216 15 4.216 2102 16 6306 4.2196 19 0405 6.2106 30 0000 4.2966 31 Bolling 6.2000 23 0006 4.2966 24 0006 4.2966</td> <td>LOT BQ F1 ACMR5 V 0007 L2413 V 0007 L2413 V 0000 L2061 V 0000 L2061 V 0000 L2064 4 9000 L2064 4 9000 L2064 7 0000 L2064 9 0000 L2064 10 0000 L2064 11 Floop L2064 12 M000 L2064 13 6000 L2064</td> <td>1 1100 8,266 14 1380 6,290 15 000 6,000 16 0001 6,000 17 4000 6,000 18 0000 6,000 19 0000 6,000 19 0000 6,000 19 0000 6,000 19 0000 6,000 19 0000 6,000 10 0000 6,000 10 0000 6,000 10 0000 6,000 10 0000 6,000 10 0000 6,000 10 0000 6,000 10 0000 6,000 10 0000 6,000 10 0000 6,000 10 0000 6,000 10 0000 6,000 10 0000 6,000 10 0000 6,000 10</td> <td>LENGROUT A MUREURI A MUREURI A</td>	142 837'34'84'8 6614 143 667'94'8' 8542 144 837'34'84'9 1114 146 663'34'92'9 1124	IDB BAPE INFO 6412.0F 640 MOPE SET VM 941.0F 647 MOPE SET VM 941.0F 648 MOPE SET VM 941.0F 649 MOPE SET VM 941.0F 640 MOPE SET VM 641.0F 640 MOPE SET VM 643.0F 641 MOPE SET VM 643.0F 643 MOPE SET VM 643.0F 644 MOPE SET VM 643.0F 645 MOPE SET VM 643.0F 645 MOPE SET VM 643.0F	1 0741 0,4144 2 6600 0,196 4 6600 0,196 4 6600 0,196 4 6600 0,196 4 6600 0,196 4 6600 0,196 4 6600 0,196 4 6600 0,196 4 6600 0,196 4 6600 0,196 4 6600 0,196 4 6602 0,196 4 6602 0,196 4 6602 0,196 4 6602 0,196 4 6602 0,196 4 6602 0,196 4 6602 0,196 4 6404 0,196 1 6474 0,196 1 6423 0,196 1 6423 0,196 1 6427 0,190	Andja Tamilji - Go, Ocix T LOT BA, FZ Achea 14 1973 4.2216 14 1973 4.216 14 1973 4.216 14 1973 4.216 15 4.216 2102 16 6306 4.2196 19 0405 6.2106 30 0000 4.2966 31 Bolling 6.2000 23 0006 4.2966 24 0006 4.2966	LOT BQ F1 ACMR5 V 0007 L2413 V 0007 L2413 V 0000 L2061 V 0000 L2061 V 0000 L2064 4 9000 L2064 4 9000 L2064 7 0000 L2064 9 0000 L2064 10 0000 L2064 11 Floop L2064 12 M000 L2064 13 6000 L2064	1 1100 8,266 14 1380 6,290 15 000 6,000 16 0001 6,000 17 4000 6,000 18 0000 6,000 19 0000 6,000 19 0000 6,000 19 0000 6,000 19 0000 6,000 19 0000 6,000 10 0000 6,000 10 0000 6,000 10 0000 6,000 10 0000 6,000 10 0000 6,000 10 0000 6,000 10 0000 6,000 10 0000 6,000 10 0000 6,000 10 0000 6,000 10 0000 6,000 10 0000 6,000 10 0000 6,000 10	LENGROUT A MUREURI A
And arriver and the second sec	C37 60.007 94.07 Mar \$25.707 19.807 C34 47.00 100.70 \$20.71 \$20.407 \$10.807 C34 64.00 100.77 \$20.717 \$10.807 \$20.407 \$10.807 C44 94.00 \$20.407 \$60.807 \$10.177 \$10.807 \$10.807 C44 94.00 \$40.307 \$60.307 \$60.307 \$10.807 \$10.807 C44 94.00 \$10.307 \$10.907 \$10.807 \$10.807 \$10.807 C44 94.007 \$10.807 \$10.907 \$10.907 \$10.807 \$10.807 C44 94.007 \$10.177 \$10.907 \$10.907 \$10.807 \$10.807 C44 \$10.407 \$10.177 \$10.9077 \$10.907 \$10.907 \$10.907 C44 \$10.847 \$10.177 \$10.90777 \$10.807 \$10.807 \$10.807 C44 \$10.844 \$12.847 \$40.9077777 \$10.807 \$10.907 \$10.9077 \$10.907 \$10.907 </td <td>142 837'34'84'8 6614 143 667'94'8' 8542 144 837'34'84'9 1114 146 663'34'92'9 1124</td> <td>IDB BAPE INFO 6412.0F 640 MOPE SET VM 941.0F 647 MOPE SET VM 941.0F 648 MOPE SET VM 941.0F 649 MOPE SET VM 941.0F 640 MOPE SET VM 641.0F 640 MOPE SET VM 643.0F 641 MOPE SET VM 643.0F 643 MOPE SET VM 643.0F 644 MOPE SET VM 643.0F 645 MOPE SET VM 643.0F 645 MOPE SET VM 643.0F</td> <td>1 6741 6746 2 6661 4.196 2 6661 4.196 4 0.000 6.136 4 0.600 4.196 4 0.600 4.196 7 0.600 4.196 8 6.600 4.196 7 0.600 4.196 6 6.600 4.196 7 0.600 4.196 14 6.197 4.196 14 6.197 4.196 14 6.197 4.196 14 6.197 4.196 14 6.197 4.196 14 6.198 4.197 20 6.277 4.196</td> <td>Adja T Malli, E. GLOCK 7 LOT BG, 47 ACRE2 14 1973 AL296 19 8274 ACRE2 19 8274 AL216 19 8274 AL216 19 8274 AL216 19 8264 AL213 19 0406 AL206 10 14324 AL206 11 8006 L2006 12 8066 L2066 12 8066 L2066</td> <td>LOT 6% 3 7% Actes 1 1007 8.2301 2.3001 2 6400 8.2006 4.2006 4 1000 8.2006 6.2006 4 9000 8.2006 6.2006 6 6000 8.2006 6.2006 7 6000 8.2006 7 7 6000 8.2006 10 6.2006 7 6000 8.2006 10 6.2006 9 6000 8.2006 10 6.000 10 6000 8.2006 10 6.000 10 6000 8.4001 10 10.001 12 64-600 8.4002 8.4002 12 84-600 8.2006 14 6.2006</td> <td>11 1120 2,256 14 1280 2,256 19 0000 2,006 19 0000 2,006 10 0000 2,006 10 0000 2,006 10 0000 2,006 10 0000 2,006 10 0000 2,006 10 0000 2,006 10 0000 2,006 10 0000 2,006 10 0000 2,006 10 0000 2,006 10 0000 2,006 10 0000 2,006 10 0000 2,006 10 0000 2,006 10 0000 2,006 10 0000 2,006 10 0000 2,006 10 000 1,000 10 000 1,000 10 000 1,000 10</td> <td>LENGROUT A MUREURI A MUREURI A</td>	142 837'34'84'8 6614 143 667'94'8' 8542 144 837'34'84'9 1114 146 663'34'92'9 1124	IDB BAPE INFO 6412.0F 640 MOPE SET VM 941.0F 647 MOPE SET VM 941.0F 648 MOPE SET VM 941.0F 649 MOPE SET VM 941.0F 640 MOPE SET VM 641.0F 640 MOPE SET VM 643.0F 641 MOPE SET VM 643.0F 643 MOPE SET VM 643.0F 644 MOPE SET VM 643.0F 645 MOPE SET VM 643.0F 645 MOPE SET VM 643.0F	1 6741 6746 2 6661 4.196 2 6661 4.196 4 0.000 6.136 4 0.600 4.196 4 0.600 4.196 7 0.600 4.196 8 6.600 4.196 7 0.600 4.196 6 6.600 4.196 7 0.600 4.196 14 6.197 4.196 14 6.197 4.196 14 6.197 4.196 14 6.197 4.196 14 6.197 4.196 14 6.198 4.197 20 6.277 4.196	Adja T Malli, E. GLOCK 7 LOT BG, 47 ACRE2 14 1973 AL296 19 8274 ACRE2 19 8274 AL216 19 8274 AL216 19 8274 AL216 19 8264 AL213 19 0406 AL206 10 14324 AL206 11 8006 L2006 12 8066 L2066	LOT 6% 3 7% Actes 1 1007 8.2301 2.3001 2 6400 8.2006 4.2006 4 1000 8.2006 6.2006 4 9000 8.2006 6.2006 6 6000 8.2006 6.2006 7 6000 8.2006 7 7 6000 8.2006 10 6.2006 7 6000 8.2006 10 6.2006 9 6000 8.2006 10 6.000 10 6000 8.2006 10 6.000 10 6000 8.4001 10 10.001 12 64-600 8.4002 8.4002 12 84-600 8.2006 14 6.2006	11 1120 2,256 14 1280 2,256 19 0000 2,006 19 0000 2,006 10 0000 2,006 10 0000 2,006 10 0000 2,006 10 0000 2,006 10 0000 2,006 10 0000 2,006 10 0000 2,006 10 0000 2,006 10 0000 2,006 10 0000 2,006 10 0000 2,006 10 0000 2,006 10 0000 2,006 10 0000 2,006 10 0000 2,006 10 0000 2,006 10 0000 2,006 10 000 1,000 10 000 1,000 10 000 1,000 10	LENGROUT A MUREURI A
Address of the second lice Address of the second lice Ad	C37 60.607 141.17 MaTAZ2172 19.607 C38 47.007 100.79 670.7162/m21 68.47 C38 66.007 10.79 670.712/m21 68.47 C38 66.007 10.20.00 69.171.47 53.97 C41 60.007 65.200 69.770.170 53.47 C42 56.007 65.200 69.770.170 54.47 C43 56.96 59.327 10.972 10.277 C44 60.607 10.177 100.727.117 10.67 C44 60.607 13.177 100.727.117 10.67 C44 60.607 13.177 100.727.11 10.67 C44 60.607 13.177 100.727 10.67 C44 10.807 13.267 60.407 12.767 C44 10.847 13.267 64.407 12.776 C44 10.847 13.267 64.607/4774 12.867	142 837'34'84'8 6614 143 667'94'8' 8542 144 837'34'84'9 1114 146 663'34'92'9 1124	IDB BAPE INFO 6412.0F 640 MOPE SET VM 941.0F 647 MOPE SET VM 941.0F 648 MOPE SET VM 941.0F 649 MOPE SET VM 941.0F 640 MOPE SET VM 641.0F 640 MOPE SET VM 643.0F 641 MOPE SET VM 643.0F 643 MOPE SET VM 643.0F 644 MOPE SET VM 643.0F 645 MOPE SET VM 643.0F 645 MOPE SET VM 643.0F	1 6741 6746 2 6661 4.196 2 6661 4.196 4 0.000 6.136 4 0.600 4.196 4 0.600 4.196 7 0.600 4.196 8 6.600 4.196 7 0.600 4.196 6 6.600 4.196 7 0.600 4.196 14 6.197 4.196 14 6.197 4.196 14 6.197 4.196 14 6.197 4.196 14 6.197 4.196 14 6.198 4.197 20 6.277 4.196	Adja T Malli, E. GLOCK 7 LOT BG, 47 ACRE2 14 1973 AL296 19 8274 ACRE2 19 8274 AL216 19 8274 AL216 19 8274 AL216 19 8264 AL213 19 0406 AL206 10 14324 AL206 11 8006 L2006 12 8066 L2066	LOT 6% 3 7% Actes 1 1007 8.2301 2.3001 2 6400 8.2006 4.2006 4 1000 8.2006 6.2006 4 9000 8.2006 6.2006 6 6000 8.2006 6.2006 7 6000 8.2006 7 7 6000 8.2006 10 6.2006 7 6000 8.2006 10 6.2006 9 6000 8.2006 10 6.000 10 6000 8.2006 10 6.000 10 6000 8.4001 10 10.001 12 64-600 8.4002 8.4002 12 84-600 8.2006 14 6.2006	1 1120 2,264 14 1380 6,296 19 0000 6,206 19 0000 6,206 19 0000 6,206 19 0000 6,206 19 0000 6,206 10 1000 6,206 10 1000 6,206 10 1000 6,206 10 1000 6,206 10 1000 6,206 10 1000 6,206 10 1000 6,206 10 1000 6,206 10 1000 6,206 20 1000 6,206 20 1000 6,206 20 1000 6,206 20 1000 71 20 111 1000 101 1000 1000 111 1000 1000 111 1000 1000 111	A MUREMY A MURE
Address of the second lice Address of the second lice Ad	C37 60.607 141.17 MaTAZ2172 19.607 C38 47.007 100.79 670.7162/m21 68.47 C38 66.007 10.79 670.712/m21 68.47 C38 66.007 10.20.00 69.171.47 53.97 C41 60.007 65.200 69.770.170 53.47 C42 56.007 65.200 69.770.170 54.47 C43 56.96 59.327 10.972 10.277 C44 60.607 10.177 100.727.117 10.67 C44 60.607 13.177 100.727.117 10.67 C44 60.607 13.177 100.727.11 10.67 C44 60.607 13.177 100.727 10.67 C44 10.807 13.267 60.407 12.767 C44 10.847 13.267 64.407 12.776 C44 10.847 13.267 64.607/4774 12.867	142 837'34'84'8 6614 143 667'94'8' 8542 144 837'34'84'9 1114 146 663'34'92'9 1124	IDB BAPE INFO 6412.0F 640 MOPE SET VM 941.0F 647 MOPE SET VM 941.0F 648 MOPE SET VM 941.0F 649 MOPE SET VM 941.0F 640 MOPE SET VM 641.0F 640 MOPE SET VM 643.0F 641 MOPE SET VM 643.0F 643 MOPE SET VM 643.0F 644 MOPE SET VM 643.0F 645 MOPE SET VM 643.0F 645 MOPE SET VM 643.0F	1 6741 6746 2 6661 4.196 2 6661 4.196 4 0.000 6.136 4 0.600 4.196 4 0.600 4.196 7 0.600 4.196 8 6.600 4.196 7 0.600 4.196 6 6.600 4.196 7 0.600 4.196 14 6.197 4.196 14 6.197 4.196 14 6.197 4.196 14 6.197 4.196 14 6.197 4.196 14 6.198 4.197 20 6.277 4.196	Adja T Malli, E. GLOCK 7 LOT BG, 47 ACRE2 14 1973 AL296 19 8274 ACRE2 19 8274 AL216 19 8274 AL216 19 8274 AL216 19 8264 AL213 19 0406 AL206 10 14324 AL206 11 8006 L2006 12 8066 L2066	LOT 6% 3 7% Actes 1 1007 8.2301 2.3001 2 6400 8.2006 4.2006 4 1000 8.2006 6.2006 4 9000 8.2006 6.2006 6 6000 8.2006 6.2006 7 6000 8.2006 7 7 6000 8.2006 10 6.2006 7 6000 8.2006 10 6.2006 9 6000 8.2006 10 6.000 10 6000 8.2006 10 6.000 10 6000 8.4001 10 10.001 12 64-600 8.4002 8.4002 12 84-600 8.2006 14 6.2006	1 1120 2,264 14 1380 6,296 19 0000 6,206 19 0000 6,206 19 0000 6,206 19 0000 6,206 19 0000 6,206 10 1000 6,206 10 1000 6,206 10 1000 6,206 10 1000 6,206 10 1000 6,206 10 1000 6,206 10 1000 6,206 10 1000 6,206 10 1000 6,206 20 1000 6,206 20 1000 6,206 20 1000 6,206 20 1000 71 20 111 1000 101 1000 1000 111 1000 1000 111 1000 1000 111	A MUREMAN A MUREMAN
Address of the second lice Address of the second lice Ad	C37 60.007 94.07 Mar \$25.707 19.807 C34 47.00 100.70 \$20.71 \$20.407 \$10.807 C34 64.00 100.77 \$20.717 \$10.807 \$20.407 \$10.807 C44 94.00 \$20.407 \$60.807 \$10.177 \$10.807 \$10.807 C44 94.00 \$40.307 \$60.307 \$60.307 \$10.807 \$10.807 C44 94.00 \$10.307 \$10.907 \$10.807 \$10.807 \$10.807 C44 94.007 \$10.807 \$10.907 \$10.907 \$10.807 \$10.807 C44 94.007 \$10.177 \$10.907 \$10.907 \$10.807 \$10.807 C44 \$10.407 \$10.177 \$10.9077 \$10.907 \$10.907 \$10.907 C44 \$10.847 \$10.177 \$10.90777 \$10.807 \$10.807 \$10.807 C44 \$10.844 \$12.847 \$40.9077777 \$10.807 \$10.907 \$10.9077 \$10.907 \$10.907 </td <td>142 837'34'84'8 6614 143 667'94'8' 8542 144 837'34'84'9 1114 146 663'34'92'9 1124</td> <td>IDB BAPE INFO 6412.0F 640 MOPE SET VM 941.0F 647 MOPE SET VM 941.0F 648 MOPE SET VM 941.0F 649 MOPE SET VM 941.0F 640 MOPE SET VM 641.0F 640 MOPE SET VM 643.0F 641 MOPE SET VM 643.0F 643 MOPE SET VM 643.0F 644 MOPE SET VM 643.0F 645 MOPE SET VM 643.0F 645 MOPE SET VM 643.0F</td> <td>1 6741 6746 2 6661 4.196 2 6661 4.196 4 0.000 6.136 4 0.600 4.196 4 0.600 4.196 7 0.600 4.196 8 6.600 4.196 7 0.600 4.196 6 6.600 4.196 7 0.600 4.196 14 6.197 4.196 14 6.197 4.196 14 6.197 4.196 14 6.197 4.196 14 6.197 4.196 14 6.198 4.197 20 6.277 4.196</td> <td>Adja T Malli, E. GLOCK 7 LOT BG, 47 ACRE2 14 1973 AL296 19 8274 ACRE2 19 8274 AL216 19 8274 AL216 19 8274 AL216 19 8264 AL213 19 0406 AL206 10 14324 AL206 11 8006 L2006 12 8066 L2066 12 8066 L2066</td> <td>LOT 6% 3 7% Actes 1 1007 8.2301 2.3001 2 6400 8.2006 4.2006 4 1000 8.2006 6.2006 4 9000 8.2006 6.2006 6 6000 8.2006 6.2006 7 6000 8.2006 7 7 6000 8.2006 10 6.2006 7 6000 8.2006 10 6.2006 9 6000 8.2006 10 6.000 10 6000 8.2006 10 6.000 10 6000 8.4001 10 10.001 12 64-600 8.4002 8.4002 12 84-600 8.2006 14 6.2006</td> <td>1 1120 2,264 14 1380 6,296 19 0000 6,206 19 0000 6,206 19 0000 6,206 19 0000 6,206 19 0000 6,206 10 1000 6,206 10 1000 6,206 10 1000 6,206 10 1000 6,206 10 1000 6,206 10 1000 6,206 10 1000 6,206 10 1000 6,206 10 1000 6,206 20 1000 6,206 20 1000 6,206 20 1000 6,206 20 1000 71 20 111 1000 101 1000 1000 111 1000 1000 111 1000 1000 111</td> <td>A MUREMAN A MUREMAN</td>	142 837'34'84'8 6614 143 667'94'8' 8542 144 837'34'84'9 1114 146 663'34'92'9 1124	IDB BAPE INFO 6412.0F 640 MOPE SET VM 941.0F 647 MOPE SET VM 941.0F 648 MOPE SET VM 941.0F 649 MOPE SET VM 941.0F 640 MOPE SET VM 641.0F 640 MOPE SET VM 643.0F 641 MOPE SET VM 643.0F 643 MOPE SET VM 643.0F 644 MOPE SET VM 643.0F 645 MOPE SET VM 643.0F 645 MOPE SET VM 643.0F	1 6741 6746 2 6661 4.196 2 6661 4.196 4 0.000 6.136 4 0.600 4.196 4 0.600 4.196 7 0.600 4.196 8 6.600 4.196 7 0.600 4.196 6 6.600 4.196 7 0.600 4.196 14 6.197 4.196 14 6.197 4.196 14 6.197 4.196 14 6.197 4.196 14 6.197 4.196 14 6.198 4.197 20 6.277 4.196	Adja T Malli, E. GLOCK 7 LOT BG, 47 ACRE2 14 1973 AL296 19 8274 ACRE2 19 8274 AL216 19 8274 AL216 19 8274 AL216 19 8264 AL213 19 0406 AL206 10 14324 AL206 11 8006 L2006 12 8066 L2066	LOT 6% 3 7% Actes 1 1007 8.2301 2.3001 2 6400 8.2006 4.2006 4 1000 8.2006 6.2006 4 9000 8.2006 6.2006 6 6000 8.2006 6.2006 7 6000 8.2006 7 7 6000 8.2006 10 6.2006 7 6000 8.2006 10 6.2006 9 6000 8.2006 10 6.000 10 6000 8.2006 10 6.000 10 6000 8.4001 10 10.001 12 64-600 8.4002 8.4002 12 84-600 8.2006 14 6.2006	1 1120 2,264 14 1380 6,296 19 0000 6,206 19 0000 6,206 19 0000 6,206 19 0000 6,206 19 0000 6,206 10 1000 6,206 10 1000 6,206 10 1000 6,206 10 1000 6,206 10 1000 6,206 10 1000 6,206 10 1000 6,206 10 1000 6,206 10 1000 6,206 20 1000 6,206 20 1000 6,206 20 1000 6,206 20 1000 71 20 111 1000 101 1000 1000 111 1000 1000 111 1000 1000 111	A MUREMAN A MUREMAN
GWERVAMMEANT GAR SERVEYSALLE ALMAN E TRAVEL ALMAN E TRAVEL	C27 00.07 14.17 MirS297 19.07 C48 47.00 100.76 Strint Carry 1 19.07 C48 47.00 100.77 Strint Carry 1 19.07 C49 69.07 101.77 Strint Carry 1 19.07 C41 00.07 60.20 Mir 107 (11V) 53.47 C41 00.07 60.20 Mir 107 (11V) 53.47 C41 00.07 60.20 Mir 107 (11V) 53.47 C41 00.07 60.20 Mir 207 (11V) 53.47 C43 60.07 10.17 Mir 207 (11V) 53.47 C44 60.47 10.17 Mir 207 (11V) 53.47 C45 10.47 10.17 Mir 207 (11V) 53.47 C46 10.47 10.17 Mir 207 (11V) 53.47 C46 10.47 10.47 10.47 10.47 C47 10.44 12.347 Auge (11V) 12.377	142 837'34'84'8 6614 143 667'94'8' 8542 144 837'34'84'9 1114 146 663'34'92'9 1124	IDB BAPE INFO 6412.0F 640 MOPE SET VM 941.0F 647 MOPE SET VM 941.0F 648 MOPE SET VM 941.0F 649 MOPE SET VM 941.0F 640 MOPE SET VM 641.0F 640 MOPE SET VM 643.0F 641 MOPE SET VM 643.0F 643 MOPE SET VM 643.0F 644 MOPE SET VM 643.0F 645 MOPE SET VM 643.0F 645 MOPE SET VM 643.0F	1 6741 6746 2 6661 4.196 2 6661 4.196 4 0.000 6.136 4 0.600 4.196 4 0.600 4.196 7 0.600 4.196 8 6.600 4.196 7 0.600 4.196 6 6.600 4.196 7 0.600 4.196 14 6.197 4.196 14 6.197 4.196 14 6.197 4.196 14 6.197 4.196 14 6.197 4.196 14 6.198 4.197 20 6.277 4.196	Adja T Malli, E. GLOCK 7 LOT BG, 47 ACRE2 14 1973 AL296 19 8274 ACRE2 19 8274 AL216 19 8274 AL216 19 8274 AL216 19 8264 AL2113 17 11474 6.2366 18 6000 L2306 20 6000 L2306 21 6000 L2306 22 6000 L2306 23 6000 L2306 24 6000 L2306 23 6000 L2306 24 6000 L2306	LOT 6% 3 7% Actes 1 1007 8.2301 2.3001 2 6400 8.2006 4.2006 4 1000 8.2006 6.2006 4 9000 8.2006 6.2006 6 6000 8.2006 6.2006 7 6000 8.2006 7 7 6000 8.2006 10 6.2006 7 6000 8.2006 10 6.2006 9 6000 8.2006 10 6.000 10 6000 8.2006 10 6.000 10 6000 8.4001 10 10.001 12 64-600 8.4002 8.4002 12 84-600 8.2006 14 6.2006	1 1120 2,264 14 1380 6,296 19 0000 6,206 19 0000 6,206 19 0000 6,206 19 0000 6,206 19 0000 6,206 10 1000 6,206 10 1000 6,206 10 1000 6,206 10 1000 6,206 10 1000 6,206 10 1000 6,206 10 1000 6,206 10 1000 6,206 10 1000 6,206 20 1000 6,206 20 1000 6,206 20 1000 6,206 20 1000 71 20 111 1000 101 1000 1000 111 1000 1000 111 1000 1000 111	A SUBJECT SASSACT
GWERVAMMEANT GAR SERVEYSALLE ALMAN E TRAVEL ALMAN E TRAVEL	C37 60.007 141.17 Mar \$23.707 19.007 C84 47.00 100.70 \$20.702 \$40.47 C84 47.00 100.70 \$20.702 \$40.47 C84 64.07 \$20.422 \$60.077 \$10.87 C64 60.00 \$60.20 \$60.707 \$10.87 C64 60.00 \$60.20 \$60.707 \$10.87 C64 60.00 \$10.17 \$10.9797 \$10.87 C64 60.00 \$10.17 \$10.9797 \$10.87 C64 60.00 \$10.17 \$10.97977 \$10.87 C64 10.017 \$10.9797787 \$10.87 \$10.87 C64 10.017 \$10.9797787 \$10.87 \$10.87 C64 10.017 \$10.9797787 \$10.87 \$10.97 C64 10.017 \$10.9797787 \$10.87 \$10.97 C64 10.017 \$10.977 \$10.977 \$10.97	142 837'34'84'8 6614 143 667'94'8' 8542 144 837'34'84'9 1114 146 663'34'92'9 1124	IDB BAPE INFO 6412.0F 640 MOPE SET VM 941.0F 647 MOPE SET VM 941.0F 648 MOPE SET VM 941.0F 649 MOPE SET VM 941.0F 640 MOPE SET VM 641.0F 640 MOPE SET VM 643.0F 641 MOPE SET VM 643.0F 643 MOPE SET VM 643.0F 644 MOPE SET VM 643.0F 645 MOPE SET VM 643.0F 645 MOPE SET VM 643.0F	1 6741 6746 2 6661 4.196 2 6661 4.196 4 0.000 6.136 4 0.600 4.196 4 0.600 4.196 7 0.600 4.196 8 6.600 4.196 7 0.600 4.196 6 6.600 4.196 7 0.600 4.196 14 6.197 4.196 14 6.197 4.196 14 6.197 4.196 14 6.197 4.196 14 6.197 4.196 14 6.198 4.197 20 6.277 4.196	Adja T Malli, E. GLOCK 7 LOT BG, 47 ACRE2 14 1973 AL296 19 8274 ACRE2 19 8274 AL216 19 8274 AL216 19 8274 AL216 19 8264 AL2113 17 11474 6.2366 18 6000 L2306 20 6000 L2306 21 6000 L2306 22 6000 L2306 23 6000 L2306 24 6000 L2306 23 6000 L2306 24 6000 L2306	LOT 6% 3 7% Actes 1 1007 8.2301 2.3001 2 6400 8.2006 4.2006 4 1000 8.2006 6.2006 4 9000 8.2006 6.2006 6 6000 8.2006 6.2006 7 6000 8.2006 7 7 6000 8.2006 10 6.2006 7 6000 8.2006 10 6.2006 9 6000 8.2006 10 6.000 10 6000 8.2006 10 6.000 10 6000 8.4001 10 10.001 12 64-600 8.4002 8.4002 12 84-600 8.2006 14 6.2006	1 1120 2,264 14 1380 6,296 19 0000 6,206 19 0000 6,206 19 0000 6,206 19 0000 6,206 19 0000 6,206 10 1000 6,206 10 1000 6,206 10 1000 6,206 10 1000 6,206 10 1000 6,206 10 1000 6,206 10 1000 6,206 10 1000 6,206 10 1000 6,206 20 1000 6,206 20 1000 6,206 20 1000 6,206 20 1000 71 20 111 1000 101 1000 1000 111 1000 1000 111 1000 1000 111	A BARDAL A BARD
OWING/AMP/CARF dear performance & a proper participation of the first constraints & a proper participation of the first weat participation of the first weat	C37 60.07 141.17 MITE2317E 19.07 C84 4700 100.79 Revel/Cargit a.e.dr C84 4700 100.79 Revel/Cargit a.e.dr C84 6400 23.42 Addression 53.37 C41 60.00 66.30 Addression 53.47 C42 60.00 66.30 Addression 54.347 C43 60.00 75.37 Addression 54.347 C44 60.00 75.317 Modression 10.67 C44 60.00 75.317 Modression 10.67 C44 10.01 75.317 Modression 10.67 C44 10.02 12.347 Addression 10.67 C44 10.346 12.346 Addression 12.377	142 837'34'84'8 6614 143 667'94'8' 8542 144 837'34'84'9 1114 146 663'34'92'9 1124	IDB BAPE INFO 6412.0F 640 MOPE SET VM 941.0F 647 MOPE SET VM 941.0F 648 MOPE SET VM 941.0F 649 MOPE SET VM 941.0F 640 MOPE SET VM 641.0F 640 MOPE SET VM 643.0F 641 MOPE SET VM 643.0F 643 MOPE SET VM 643.0F 644 MOPE SET VM 643.0F 645 MOPE SET VM 643.0F 645 MOPE SET VM 643.0F	1 6741 6746 2 6661 4.196 2 6661 4.196 4 0.000 6.136 4 0.600 4.196 4 0.600 4.196 7 0.600 4.196 8 6.600 4.196 7 0.600 4.196 6 6.600 4.196 7 0.600 4.196 14 6.197 4.196 14 6.197 4.196 14 6.197 4.196 14 6.197 4.196 14 6.197 4.196 14 6.198 4.197 20 6.277 4.196	Adja T Malli, E. GLOCK 7 LOT BG, 47 ACRE2 14 1973 AL296 19 8274 ACRE2 19 8274 AL216 19 8274 AL216 19 8274 AL216 19 8264 AL2113 17 11474 6.2366 18 6000 L2306 20 6000 L2306 21 6000 L2306 22 6000 L2306 23 6000 L2306 24 6000 L2306 23 6000 L2306 24 6000 L2306	LOT BQ JP ACM05 V 10072 L2413 J 10092 L2413 J 1009 L2413 J 6000 L2064 4 6000 L2064 4 6000 L2064 4 6000 L2064 6 6000 L2064 7 6000 L2060 7 6000 L2060 7 6000 L2060 7 6000 L2060 8 0000 L2061 9 0000 L2060 11 F0000 L2060 12 66-00 L3061 14 6000 L3064 14 5000 L3064	11 1120 2.264 14 1120 2.206 15 0000 6.206 16 0000 2.206 16 0000 2.206 16 0000 2.206 16 0000 2.206 16 0000 2.206 16 0000 2.206 16 0000 2.206 10 0000 2.206 10 0000 2.206 10 0000 2.206 10 0000 2.206 10 0000 2.206 10 0000 2.206 10 0000 2.206 10 0000 2.206 10 0000 2.206 10 0000 2.206 11 0007 2.007 12 000 2.008 14 000 2.008 15 000 000 16	A BARDAL A BARD
GUNERALAMACIANT GALE SERVICES LIC ALMAN IT FORM I ALMAN I	C37 60.07 141.17 MITE2317E 19.07 C84 4700 100.79 Revel/Cargit a.e.dr C84 4700 100.79 Revel/Cargit a.e.dr C84 6400 23.42 Addression 53.37 C41 60.00 66.30 Addression 53.47 C42 60.00 66.30 Addression 54.347 C43 60.00 75.37 Addression 54.347 C44 60.00 75.317 Modression 10.67 C44 60.00 75.317 Modression 10.67 C44 10.01 75.317 Modression 10.67 C44 10.02 12.347 Addression 10.67 C44 10.346 12.346 Addression 12.377	142 837'34'84'8 6614 143 667'94'8' 8542 144 837'34'84'9 1114 146 663'34'92'9 1124	IDB BAPE INPRO 6412.07 640 MOPE SET VIC 941.08 647 MOPE SET VIC 941.08 648 MOPE SET VIC 643.04 649 MOPE SET VIC 643.04 640 MOPE SET VIC 643.04 640 MOPE SET VIC 643.04 640 MOPE SET VIC 643.04 641 MOPE SET VIC 643.04 643 MOPE MERT VIC 644.04 644 MOPE SET VIC 643.04 645 MOPE SET VIC 643.04 646 MOPE SET VIC 644.04	1 6741 6746 2 6661 4.196 2 6661 4.196 4 0.000 6.136 4 0.600 4.196 4 0.600 4.196 7 0.600 4.196 8 6.600 4.196 7 0.600 4.196 6 6.600 4.196 7 0.600 4.196 14 6.197 4.196 14 6.197 4.196 14 6.197 4.196 14 6.197 4.196 14 6.197 4.196 14 6.198 4.197 20 6.277 4.196	Adja T Malli, E. GLOCK 7 LOT BG, 47 ACRE2 14 1973 AL296 19 8274 ACRE2 19 8274 AL216 19 8274 AL216 19 8274 AL216 19 8264 AL2113 17 11474 6.2366 18 6000 L2306 20 6000 L2306 21 6000 L2306 22 6000 L2306 23 6000 L2306 24 6000 L2306 23 6000 L2306 24 6000 L2306	LOT BQ JP ACM05 V 10072 L2413 J 10092 L2413 J 1009 L2413 J 6000 L2064 4 6000 L2064 4 6000 L2064 4 6000 L2064 6 6000 L2064 7 6000 L2060 7 6000 L2060 7 6000 L2060 7 6000 L2060 8 0000 L2061 9 0000 L2060 11 F0000 L2060 12 66-00 L3061 14 6000 L3064 14 5000 L3064	11 1120 2.264 14 1120 2.206 15 0000 6.206 16 0000 2.206 16 0000 2.206 16 0000 2.206 16 0000 2.206 16 0000 2.206 16 0000 2.206 16 0000 2.206 10 0000 2.206 10 0000 2.206 10 0000 2.206 10 0000 2.206 10 0000 2.206 10 0000 2.206 10 0000 2.206 10 0000 2.206 10 0000 2.206 10 0000 2.206 11 0007 2.007 12 000 2.008 14 000 2.008 15 000 000 16	Listendo
GUNERALAMACIANT GALE SERVICES LIC ALMAN IT FORM I ALMAN I	C37 60.07 141.17 MITE2317E 19.07 C84 4700 100.79 Revel/Cargit a.e.dr C84 4700 100.79 Revel/Cargit a.e.dr C84 6400 23.42 Addression 53.37 C41 60.00 66.30 Addression 53.47 C42 60.00 66.30 Addression 54.347 C43 60.00 75.37 Addression 54.347 C44 60.00 75.317 Modression 10.67 C44 60.00 75.317 Modression 10.67 C44 10.01 75.317 Modression 10.67 C44 10.02 12.347 Addression 10.67 C44 10.346 12.346 Addression 12.377	142 837'34'84'8 6614 143 667'94'8' 8542 144 837'34'84'9 1114 146 663'34'92'9 1124	IDB BAPE INPRO 6412.07 640 MOPE SET VIC 941.08 647 MOPE SET VIC 941.08 648 MOPE SET VIC 643.04 649 MOPE SET VIC 643.04 640 MOPE SET VIC 643.04 640 MOPE SET VIC 643.04 640 MOPE SET VIC 643.04 641 MOPE SET VIC 643.04 643 MOPE MERT VIC 644.04 644 MOPE SET VIC 643.04 645 MOPE SET VIC 643.04 646 MOPE SET VIC 644.04	1 6741 6746 2 6661 4.196 2 6661 4.196 4 0.000 6.136 4 0.600 4.196 4 0.600 4.196 7 0.600 4.196 8 6.600 4.196 7 0.600 4.196 6 6.600 4.196 7 0.600 4.196 14 6.197 4.196 14 6.197 4.196 14 6.197 4.196 14 6.197 4.196 14 6.197 4.196 14 6.628 4.196 14 6.627 4.196 14 6.627 4.196 14 6.628 4.197 20 6.277 4.196	Adja T Malli, E. GLOCK 7 LOT BG, 47 ACRE2 14 1973 AL296 19 8274 ACRE2 19 8274 AL216 19 8274 AL216 19 8274 AL216 19 8264 AL2113 17 11474 6.2366 18 6000 L2306 20 6000 L2306 21 6000 L2306 22 6000 L2306 23 6000 L2306 24 6000 L2306 23 6000 L2306 24 6000 L2306	LOT BQ JP ACM05 V 10072 L2413 J 10092 L2413 J 1009 L2413 J 6000 L2064 4 6000 L2064 4 6000 L2064 4 6000 L2064 6 6000 L2064 7 6000 L2060 7 6000 L2060 7 6000 L2060 7 6000 L2060 8 0000 L2061 9 0000 L2060 11 F0000 L2060 12 66-00 L3061 14 6000 L3064 14 5000 L3064	11 1120 2.264 14 1120 2.206 15 0000 6.206 16 0000 2.206 16 0000 2.206 16 0000 2.206 16 0000 2.206 16 0000 2.206 16 0000 2.206 16 0000 2.206 10 0000 2.206 10 0000 2.206 10 0000 2.206 10 0000 2.206 10 0000 2.206 10 0000 2.206 10 0000 2.206 10 0000 2.206 10 0000 2.206 10 0000 2.206 11 0007 2.007 12 000 2.008 14 000 2.008 15 000 000 16	LEMEND - 4. DELEMENT . JIELT * LEMEND - 4. DELEMENT . JIELT * LEMEND - 4. DELEMENT . DELEMENT . * DELEMENT .
OWING UAAPACLAAR dada between book Lic beed	C37 60.007 141.17 Mar \$23.707 19.007 C84 47.00 100.70 \$20.702 \$40.47 C84 47.00 100.70 \$20.702 \$40.47 C84 64.07 \$20.422 \$60.077 \$10.87 C64 60.00 \$60.20 \$60.707 \$10.87 C64 60.00 \$60.20 \$60.707 \$10.87 C64 60.00 \$10.17 \$10.9797 \$10.87 C64 60.00 \$10.17 \$10.9797 \$10.87 C64 60.00 \$10.17 \$10.97977 \$10.87 C64 10.017 \$10.9797787 \$10.87 \$10.87 C64 10.017 \$10.9797787 \$10.87 \$10.87 C64 10.017 \$10.9797787 \$10.87 \$10.97 C64 10.017 \$10.9797787 \$10.87 \$10.97 C64 10.017 \$10.977 \$10.977 \$10.97	142 837'34'84'8 6614 143 667'94'8' 8542 144 837'34'84'9 1114 146 663'34'92'9 1124	IDB BAPE INPRO 6412.07 640 MOPE SET VIC 941.08 647 MOPE SET VIC 941.08 648 MOPE SET VIC 643.04 649 MOPE SET VIC 643.04 640 MOPE SET VIC 643.04 640 MOPE SET VIC 643.04 640 MOPE SET VIC 643.04 641 MOPE SET VIC 643.04 643 MOPE MERT VIC 644.04 644 MOPE SET VIC 643.04 645 MOPE SET VIC 643.04 646 MOPE SET VIC 644.04	1 6741 6746 2 6661 4.196 2 6661 4.196 4 0.000 6.136 4 0.600 4.196 4 0.600 4.196 7 0.600 4.196 8 6.600 4.196 7 0.600 4.196 6 6.600 4.196 7 0.600 4.196 14 6.197 4.196 14 6.197 4.196 14 6.197 4.196 14 6.197 4.196 14 6.197 4.196 14 6.628 4.196 14 6.627 4.196 14 6.627 4.196 14 6.628 4.197 20 6.277 4.196	Adja T Malli, E. GLOCK 7 LOT BG, 47 ACRE2 14 1973 AL296 19 8274 ACRE2 19 8274 AL216 19 8274 AL216 19 8274 AL216 19 8264 AL2113 17 11474 6.2366 18 6000 L2306 20 6000 L2306 21 6000 L2306 22 6000 L2306 23 6000 L2306 24 6000 L2306 23 6000 L2306 24 6000 L2306	LOT BQ JP ACM05 V 10072 L2413 J 10092 L2413 J 1009 L2413 J 6000 L2064 4 6000 L2064 4 6000 L2064 4 6000 L2064 6 6000 L2064 7 6000 L2060 7 6000 L2060 7 6000 L2060 7 6000 L2060 8 0000 L2061 9 0000 L2060 11 F0000 L2060 12 66-00 L3061 14 6000 L3064 14 5000 L3064	11 112 2.564 11 112 2.564 11 1000 2.506 12 1000 2.506 13 000 2.506 14 000 2.506 15 000 2.506 16 000 2.506 16 000 2.506 16 000 2.506 16 000 2.506 16 000 2.506 16 000 2.506 17 1000 2.506 18 1.571 1.67 19 1.67 1.42.83 10 1.67 1.42.83 10 1.67 1.62.83 10 1.67 1.62.83 10 1.67 1.62.83 10 1.67 1.62.83 10 1.67 1.62.83 10 1.69.97 1.62.93 10 1.69.97 1.62.93	LEBERD - .LEBERD -
Adda (adversar), Life County, Trade Badd Badd (avers), Trade Adda, Trade) Adda, Trade) Adda, Trade) Adda, Trade) Adda, Trade) Adda, Trade) Adda, Trade)	C37 60.007 141.17 Mar \$23.707 19.007 C84 47.00 100.70 \$20.702 \$40.47 C84 47.00 100.70 \$20.702 \$40.47 C84 64.07 \$20.422 \$60.077 \$10.87 C64 60.00 \$60.20 \$60.707 \$10.87 C64 60.00 \$60.20 \$60.707 \$10.87 C64 60.00 \$10.17 \$10.9797 \$10.87 C64 60.00 \$10.17 \$10.9797 \$10.87 C64 60.00 \$10.17 \$10.97977 \$10.87 C64 10.017 \$10.9797787 \$10.87 \$10.87 C64 10.017 \$10.9797787 \$10.87 \$10.87 C64 10.017 \$10.9797787 \$10.87 \$10.97 C64 10.017 \$10.9797787 \$10.87 \$10.97 C64 10.017 \$10.977 \$10.977 \$10.97	142 837'34'84'8 6614 143 667'94'8' 8542 144 837'34'84'9 1114 146 663'34'92'9 1124	IDB BAPE INPRO 6412.07 640 MOPE SET VIC 941.08 647 MOPE SET VIC 941.08 648 MOPE SET VIC 643.04 649 MOPE SET VIC 643.04 640 MOPE SET VIC 643.04 640 MOPE SET VIC 643.04 640 MOPE SET VIC 643.04 641 MOPE SET VIC 643.04 643 MOPE MERT VIC 644.04 644 MOPE SET VIC 643.04 645 MOPE SET VIC 643.04 646 MOPE SET VIC 644.04	1 6741 6746 2 6661 4.196 2 6661 4.196 4 0.000 6.136 4 0.600 4.196 4 0.600 4.196 7 0.600 4.196 8 6.600 4.196 7 0.600 4.196 6 6.600 4.196 7 0.600 4.196 14 6.197 4.196 14 6.197 4.196 14 6.197 4.196 14 6.197 4.196 14 6.197 4.196 14 6.628 4.196 14 6.627 4.196 14 6.627 4.196 14 6.628 4.197 20 6.277 4.196	Adja T Malli, E. GLOCK 7 LOT BG, 47 ACRE2 14 1973 AL296 19 8274 ACRE2 19 8274 AL216 19 8274 AL216 19 8274 AL216 19 8264 AL2113 17 11474 6.2366 18 6000 L2306 20 6000 L2306 21 6000 L2306 22 6000 L2306 23 6000 L2306 24 6000 L2306 23 6000 L2306 24 6000 L2306	LOT BQ JP ACM05 V 10077 L2413 J 1009 L2413 J 1009 L2413 J 6000 L2064 4 6000 L2064 4 6000 L2064 - 6000 L2060 1 F0000 L2060 11 F0000 L2060 14 6000 L2060 15 6000 L2064	11 112 2.564 11 112 2.564 11 1000 2.506 12 1000 2.506 13 000 2.506 14 000 2.506 15 000 2.506 16 000 2.506 16 000 2.506 16 000 2.506 16 000 2.506 16 000 2.506 16 000 2.506 17 1000 2.506 18 1.571 1.67 19 1.67 1.42.83 10 1.67 1.42.83 10 1.67 1.62.83 10 1.67 1.62.83 10 1.67 1.62.83 10 1.67 1.62.83 10 1.67 1.62.83 10 1.69.97 1.62.93 10 1.69.97 1.62.93	LEBERD - .LEBERD -
deal seturities de angele Destande Seturities de angele Outrains de angele Contra seturities 20010 SF-3 seturities de angele autorities de angele autorities de angele autorities de angele 20010 SF-3 autorities de angele autorities de angele autorities de angele autorities de angele 177 LOTS – 55.8638 ACRES autorities de angele autorities de angele autorities de angele autorities de angele 177 LOTS – 55.8638 ACRES	C37 60.07 141.17 MITE2317E 19.07 C84 4700 100.79 Revel/Cargit a.e.dr C84 4700 100.79 Revel/Cargit a.e.dr C84 6400 23.42 Addression 53.37 C41 60.00 66.30 Addression 53.47 C42 60.00 66.30 Addression 54.347 C43 60.00 75.37 Addression 54.347 C44 60.00 75.317 Modression 10.67 C44 60.00 75.317 Modression 10.67 C44 10.01 75.317 Modression 10.67 C44 10.02 12.347 Addression 10.67 C44 10.346 12.346 Addression 12.377	142 837'34'84'8 6614 143 667'94'8' 8542 144 837'34'84'9 1114 146 663'34'92'9 1124	IDB BAPE INPRO 6412.07 640 MOPE SET VIC 941.08 647 MOPE SET VIC 941.08 648 MOPE SET VIC 643.04 649 MOPE SET VIC 643.04 640 MOPE SET VIC 643.04 640 MOPE SET VIC 643.04 640 MOPE SET VIC 643.04 641 MOPE SET VIC 643.04 643 MOPE MERT VIC 644.04 644 MOPE SET VIC 643.04 645 MOPE SET VIC 643.04 646 MOPE SET VIC 644.04	1 6741 6746 2 6661 4.196 3 6661 4.196 4 9690 6.1366 6 9690 6.1366 6 9690 6.1366 7 9668 4.396 7 9668 4.396 6 6622 4.396 7 9668 4.396 6 6623 4.396 11 9.796 4.384 12 6.497 4.396 14 8.998 4.394 15 9.79 4.394 14 9.99 4.394 12 6.497 4.396 12 6.496 4.394 22 8.796 4.111	A4QA TABLE - GLOCK T LOT 06, 47 A426 16 1973 4,298 16 1973 4,298 17 1624 4,2798 19 0506 4,2115 17 1624 4,2798 19 0605 4,2982 10 0605 4,2982 10 0605 4,2984 11 8/88 4,2984 12 0606 4,2984 12 0606 4,2984 13 8/88 4,2984 14 0000 4,2984 14 0,2984 14	LOT BQ JP ACM05 V 10077 L2413 J 1009 L2413 J 1009 L2413 J 6000 L2064 4 6000 L2064 4 6000 L2064 - 6000 L2060 1 F0000 L2060 11 F0000 L2060 14 6000 L2060 15 6000 L2064	1 1100 R.B.H.H. 1 1100 R.B.H.H. 1 1000 R.B.H. 1 1000 R.B.H. 1 1000 R.B.H. 1 1000 R.B.H. 1 RESERVENTIS RESERVENTIS RESERVENTIS RESERVENTIS RESERVENTIS	PLAT OF BUFFALO RIBGE, PHASE 6 BUFFALO RIBGE PHASE 8 BUFFALO RIBGE PHASE 9 BUFFALO RIBGE 9 BUFFALO RIBG
Sold Solution for even Sold Solution for even Solution for even<	C37 60.07 141.17 MITE2317E 19.07 C84 4700 100.79 Revel/Cargit a.e.dr C84 4700 100.79 Revel/Cargit a.e.dr C84 6400 23.42 Addression 53.37 C41 60.00 66.30 Addression 53.47 C42 60.00 66.30 Addression 54.347 C43 60.00 75.37 Addression 54.347 C44 60.00 75.317 Modression 10.67 C44 60.00 75.317 Modression 10.67 C44 10.01 75.317 Modression 10.67 C44 10.02 12.347 Addression 10.67 C44 10.346 12.346 Addression 12.377	142 837'34'84'8 6614 143 667'94'8' 8542 144 837'34'84'9 1114 146 663'34'92'9 1124	IDB BAPE INPRO 6412.07 640 MOPE SET VIC 941.08 647 MOPE SET VIC 941.08 648 MOPE SET VIC 643.04 649 MOPE SET VIC 643.04 640 MOPE SET VIC 643.04 640 MOPE SET VIC 643.04 640 MOPE SET VIC 643.04 641 MOPE SET VIC 643.04 643 MOPE MERT VIC 644.04 644 MOPE SET VIC 643.04 645 MOPE SET VIC 643.04 646 MOPE SET VIC 644.04	1 6741 6746 2 6661 4.196 3 6661 4.196 4 9690 6.1366 6 9690 6.1366 6 9690 6.1366 7 9668 4.396 7 9668 4.396 6 6622 4.396 7 9668 4.396 6 6623 4.396 11 9.796 4.384 12 6.497 4.396 14 8.998 4.394 15 9.79 4.394 14 9.99 4.394 12 6.497 4.396 12 6.496 4.394 22 8.796 4.111	A4QA TABLE - GLOCK T LOT 06, 47 A426 16 1973 4,298 16 1973 4,298 17 1624 4,2798 19 0506 4,2115 17 1624 4,2798 19 0605 4,2982 10 0605 4,2982 10 0605 4,2984 11 8/88 4,2984 12 0606 4,2984 12 0606 4,2984 13 8/88 4,2984 14 0000 4,2984 14 0,2984 14	LOT BQ JP ACM05 V 10077 L2413 J 1009 L2413 J 1009 L2413 J 6000 L2064 4 6000 L2064 4 6000 L2064 - 6000 L2060 1 F0000 L2060 11 F0000 L2060 14 6000 L2060 15 6000 L2064	1 1100 R.B.H.H. 1 1100 R.B.H.H. 1 1000 R.B.H. 1 1000 R.B.H. 1 1000 R.B.H. 1 1000 R.B.H. 1 RESERVENTIS RESERVENTIS RESERVENTIS RESERVENTIS RESERVENTIS	PLAT OF BUFFALO RIDGE, PHASE 6 BUFFALO RIDGE, PHASE 7 BUFFALO RIDGE BUFFALO RIDGE BUF
PAR 4817 684 2112 Per 2179 219-454 071 0700 0720 0720 0720 0720 0720 0720	C37 60.007 141.17 Mar \$23.707 19.007 C84 47.00 100.70 \$20.702 \$40.47 C84 47.00 100.70 \$20.702 \$40.47 C84 64.07 \$20.422 \$60.077 \$10.87 C64 60.00 \$60.20 \$60.707 \$10.87 C64 60.00 \$60.20 \$60.707 \$10.87 C64 60.00 \$10.17 \$10.9797 \$10.87 C64 60.00 \$10.17 \$10.9797 \$10.87 C64 60.00 \$10.17 \$10.97977 \$10.87 C64 10.017 \$10.9797787 \$10.87 \$10.87 C64 10.017 \$10.9797787 \$10.87 \$10.87 C64 10.017 \$10.9797787 \$10.87 \$10.97 C64 10.017 \$10.9797787 \$10.87 \$10.97 C64 10.017 \$10.977 \$10.977 \$10.97	142 837'34'84'8 6614 143 667'94'8' 8542 144 837'34'84'9 1114 146 663'34'92'9 1124	IDB BAPE INPRO 6412.07 640 MOPE SET VIC 941.08 647 MOPE SET VIC 941.08 648 MOPE SET VIC 643.04 649 MOPE SET VIC 643.04 640 MOPE SET VIC 643.04 640 MOPE SET VIC 643.04 640 MOPE SET VIC 643.04 641 MOPE SET VIC 643.04 643 MOPE MERT VIC 644.04 644 MOPE SET VIC 643.04 645 MOPE SET VIC 643.04 646 MOPE SET VIC 644.04	1 6741 6744 2 6601 6196 4 602 6136 4 602 6136 4 602 6136 6 602 6136 7 602 6136 6 602 6136 7 602 6136 6 602 6136 6 602 6136 6 602 6136 6 602 6136 7 602 6136 6 602 6136 7 602 6136 6 622 6136 7 602 6132 10 612 6132 11 613 6142 12 642 6130 12 6136 6137 13 642 6130 12 6136 6444 12 6136 6444 <td>AAQA TAMILE - GLACK 7 LOT BA.77 ACREE 14 9973 AL2116 14 9986 AL213 17 INER AL2016 19 A648 AL2016 19 INER AL2016 19 AL2016 AL206 20 A006 L2060 21 A006 L2060 22 A006 L2060 23 A006 L2060 24 A006 L2060 27 A006 L2060 28 A006 L2060 29 A006 L2060 27 A006 L2060 28 A006 L2060 29 A006 L2060 27 A008 L2060 28 A008 L2060 29 A008 L2060 29 A008 L2060</td> <td>COT Big. 27 Acades COT Big. 27 Acades Cotto Big. 2004 Acades Cotto Acades Acades Cotto Big. 2004 Acades Cotto Acades Acades</td> <td>1 1100 2.566 1 1300 6.306 1 1300 6.306 1 1300 6.306 1 1000 6.306 1 1000 6.306 1 1000 6.306 1 1000 6.306 1 1000 6.306 1 1000 6.306 1 1000 6.306 1 1000 6.306 1 1000 6.306 1 1000 6.306 1 1000 6.306 1 1000 6.306 1 1000 6.306 1 1000 6.306 1 1000 6.306 1 1000 6.306 1 1000 6.306 1 1000 6.306 1 1000 1000 1 1000 1000 1 1000</td> <td>PLAT OF BUFFALO RIBGE, PHASE 6 BUFFALO RIBGE, PHASE 6 BUFFALO RIBGE, CHANG UCATED IN THE W. DUM SUPVEY ABSTRACT NO. 2015 THE W. CALTER BUFFALO RIBGE, CHANGE ICATED IN THE W. COUNT SUPVEY ABSTRACT NO. 2015 THE W. CALTER BUFFALO RIBGE, CHANGE ICATED IN THE W. CALTER ABSTRACT NO. 2015 THE W. CALTER BUFFALT IN JUST A THE W. CALTER BUFFALT IN JUST A THE W. CALTER BUFFALT IN JUST A THE W. CALTER</td>	AAQA TAMILE - GLACK 7 LOT BA.77 ACREE 14 9973 AL2116 14 9986 AL213 17 INER AL2016 19 A648 AL2016 19 INER AL2016 19 AL2016 AL206 20 A006 L2060 21 A006 L2060 22 A006 L2060 23 A006 L2060 24 A006 L2060 27 A006 L2060 28 A006 L2060 29 A006 L2060 27 A006 L2060 28 A006 L2060 29 A006 L2060 27 A008 L2060 28 A008 L2060 29 A008 L2060 29 A008 L2060	COT Big. 27 Acades COT Big. 27 Acades Cotto Big. 2004 Acades Cotto Acades Acades Cotto Big. 2004 Acades Cotto Acades Acades	1 1100 2.566 1 1300 6.306 1 1300 6.306 1 1300 6.306 1 1000 6.306 1 1000 6.306 1 1000 6.306 1 1000 6.306 1 1000 6.306 1 1000 6.306 1 1000 6.306 1 1000 6.306 1 1000 6.306 1 1000 6.306 1 1000 6.306 1 1000 6.306 1 1000 6.306 1 1000 6.306 1 1000 6.306 1 1000 6.306 1 1000 6.306 1 1000 6.306 1 1000 1000 1 1000 1000 1 1000	PLAT OF BUFFALO RIBGE, PHASE 6 BUFFALO RIBGE, PHASE 6 BUFFALO RIBGE, CHANG UCATED IN THE W. DUM SUPVEY ABSTRACT NO. 2015 THE W. CALTER BUFFALO RIBGE, CHANGE ICATED IN THE W. COUNT SUPVEY ABSTRACT NO. 2015 THE W. CALTER BUFFALO RIBGE, CHANGE ICATED IN THE W. CALTER ABSTRACT NO. 2015 THE W. CALTER BUFFALT IN JUST A THE W. CALTER BUFFALT IN JUST A THE W. CALTER BUFFALT IN JUST A THE W. CALTER
PAR 4817 684 2112 Per 2179 219-454 071 0700 0720 0720 0720 0720 0720 0720	C37 60.007 141.17 Mar \$23.707 19.007 C84 47.00 100.70 \$20.702 \$40.47 C84 47.00 100.70 \$20.702 \$40.47 C84 64.07 \$20.422 \$60.077 \$10.87 C64 60.00 \$60.20 \$60.707 \$10.87 C64 60.00 \$60.20 \$60.707 \$10.87 C64 60.00 \$10.17 \$10.9797 \$10.87 C64 60.00 \$10.17 \$10.9797 \$10.87 C64 60.00 \$10.17 \$10.97977 \$10.87 C64 10.017 \$10.9797787 \$10.87 \$10.87 C64 10.017 \$10.9797787 \$10.87 \$10.87 C64 10.017 \$10.9797787 \$10.87 \$10.97 C64 10.017 \$10.9797787 \$10.87 \$10.97 C64 10.017 \$10.977 \$10.977 \$10.97	142 837'34'84'8 6614 143 667'94'8' 8542 144 837'34'84'9 1114 146 663'34'92'9 1124	IDB BAPE INPRO 6412.07 640 MOPE SET VIC 941.08 647 MOPE SET VIC 941.08 648 MOPE SET VIC 643.04 649 MOPE SET VIC 643.04 640 MOPE SET VIC 643.04 640 MOPE SET VIC 643.04 640 MOPE SET VIC 643.04 641 MOPE SET VIC 643.04 643 MOPE MERT VIC 644.04 644 MOPE SET VIC 643.04 645 MOPE SET VIC 643.04 646 MOPE SET VIC 644.04	1 6741 6744 2 6661 4.194 2 6661 4.194 4 6960 6.396 4 6960 4.194 4 6960 4.194 4 6960 4.196 7 6960 4.196 8 6960 4.196 9 6273 4.1964 11 6776 4.1964 12 6477 4.1964 12 6477 4.1964 14 6468 4.1977 20 6777 4.1944 12 6464 4.1944 12 6776 4.1944 12 6776 4.1341	Anija T Aniji, E - G. Col. 7 LOT BA, 77 ACRE2 14 1973 AL276 19 8273 AL276 19 8274 AL276 19 8274 AL276 19 8274 AL276 19 0006 L2000 10 0006 L2000 11 8006 L3000 22 6006 L3000 23 6006 L3000 24 6006 L3000 27 8006 L3000 77 8006 L3000	LOT Na 37, LONG 1	1 11 12 2.56 1 1.50 2.56 1 1 1.50 2.56 1 1 1.50 2.56 1 1 1.50 2.56 1 1 1.50 2.56 1 1 1.50 2.56 1 1 1.50 2.56 1 1 1.50 1.50 1 1 1.57 1 1 1.50 1.57 1.60 1 1.50 1.57 1.60 1 1.50 1.50 1.50 1 1.50 1.50 1.50 1 1.50 1.50 1.50 1 1.50 1.50 1.50 1 1.50 1.50 1.50 1 1.50 1.50 1.50 1 1.50 1.50 1.50 1 1.50 1.50 1.50 1 1.50 1.50 1.50 1 1.50 1.50	PLATOF BUFFALO RIDGE, PHASE 6 GENG ASSASS ACRE FRACT OF LAND LOCATED IN THE W. DUNN SURVEY, MARMACHIE ELLES COUNTY, TEXAS 2000 BF-3
417th: solder Justicet ATTh: solder Multiple, PF TBM-STRAMC_STRAME Sol Wat FEBRULARY - 2021 PAGE 3 OF 4	C37 60.007 141.17 Mar \$23.707 19.007 C84 47.00 100.70 \$20.702 \$40.47 C84 47.00 100.70 \$20.702 \$40.47 C84 64.07 \$20.422 \$60.077 \$10.87 C64 60.00 \$60.20 \$60.707 \$10.87 C64 60.00 \$60.20 \$60.707 \$10.87 C64 60.00 \$10.17 \$10.9797 \$10.87 C64 60.00 \$10.17 \$10.9797 \$10.87 C64 60.00 \$10.17 \$10.97977 \$10.87 C64 10.017 \$10.9797787 \$10.87 \$10.87 C64 10.017 \$10.9797787 \$10.87 \$10.87 C64 10.017 \$10.9797787 \$10.87 \$10.97 C64 10.017 \$10.9797787 \$10.87 \$10.97 C64 10.017 \$10.977 \$10.977 \$10.97	142 837'34'84'8 6614 143 667'94'8' 8542 144 837'34'84'9 1114 146 663'34'92'9 1124	IDB BAPE INPRO 6412.07 640 MOPE SET VIC 941.08 647 MOPE SET VIC 941.08 648 MOPE SET VIC 643.04 649 MOPE SET VIC 643.04 640 MOPE SET VIC 643.04 640 MOPE SET VIC 643.04 640 MOPE SET VIC 643.04 641 MOPE SET VIC 643.04 643 MOPE MERT VIC 644.04 644 MOPE SET VIC 643.04 645 MOPE SET VIC 643.04 646 MOPE SET VIC 644.04	1 6741 64444 2 6466 64396 4 6466 64396 4 6466 64396 4 6466 64396 4 6466 64396 6 6466 64396 7 9466 64396 6 6452 64286 6 6452 64382 11 6776 6456 12 6452 64327 12 6452 64327 12 6452 64327 12 6452 64327 13 6452 64382 14 6452 64392 15 6452 64393 12 6454 64394 12 6456 64397 13 64564 5456 14 6456 64397 15 64564 5456 15 64564 5456 15 <t< td=""><td>Angla T Anally E (a) Con T LOT BA, FT ACREE 14 1997.3 42298 15 82298 42116 16 82298 22116 17 11816 42798 18 8006 4.2086 19 0466 4.2086 19 0466 4.2086 20 6066 4.2086 21 6066 4.2086 22 6066 4.2086 23 6066 4.2086 24 6066 4.2086 27 6066 4.2086 38 6006 4.2086 29 6066 4.2086 27 6066 4.2086 38 6006 4.2086 27 6066 4.2086 28 6006 4.2086 29 6006 4.2086 29 6006 4.2086 20 6006 4.2086 20</td><td>COT 42 77 42005 1 4007 42 47 14005 2 4007 42 47 1306 3 400 4206 4 900 4206 4 900 4206 4 900 4206 5 400 4206 4 900 4206 5 400 4200</td><td>1 110 2.86 1 130 2.96 1 130 2.96 1 130 2.96 1 130 2.96 1 130 2.96 1 100 2.06 1 100 2.06 1 100 2.06 1 100 2.06 1 100 2.06 1 100 2.06 1 100 2.06 1 100 2.06 1 100 1.06 1 100 1.06 1 100 1.06 1 100 1.06 1 100 1.06 1 100 1.06 1 100 1.06 1 100 1.06 1 100 1.06 1 100 1.06 1 100 1.06 1 100 1.06 1 100 1.06</td><td>PLATOF BUFFALO RIDGE, PHASE 6 GENG ASSASS ACRE FRACT OF LAND LOCATED IN THE W. DUNN SURVEY, MARMACHIE ELLES COUNTY, TEXAS 2000 BF-3</td></t<>	Angla T Anally E (a) Con T LOT BA, FT ACREE 14 1997.3 42298 15 82298 42116 16 82298 22116 17 11816 42798 18 8006 4.2086 19 0466 4.2086 19 0466 4.2086 20 6066 4.2086 21 6066 4.2086 22 6066 4.2086 23 6066 4.2086 24 6066 4.2086 27 6066 4.2086 38 6006 4.2086 29 6066 4.2086 27 6066 4.2086 38 6006 4.2086 27 6066 4.2086 28 6006 4.2086 29 6006 4.2086 29 6006 4.2086 20 6006 4.2086 20	COT 42 77 42005 1 4007 42 47 14005 2 4007 42 47 1306 3 400 4206 4 900 4206 4 900 4206 4 900 4206 5 400 4206 4 900 4206 5 400 4200	1 110 2.86 1 130 2.96 1 130 2.96 1 130 2.96 1 130 2.96 1 130 2.96 1 100 2.06 1 100 2.06 1 100 2.06 1 100 2.06 1 100 2.06 1 100 2.06 1 100 2.06 1 100 2.06 1 100 1.06 1 100 1.06 1 100 1.06 1 100 1.06 1 100 1.06 1 100 1.06 1 100 1.06 1 100 1.06 1 100 1.06 1 100 1.06 1 100 1.06 1 100 1.06 1 100 1.06	PLATOF BUFFALO RIDGE, PHASE 6 GENG ASSASS ACRE FRACT OF LAND LOCATED IN THE W. DUNN SURVEY, MARMACHIE ELLES COUNTY, TEXAS 2000 BF-3
PAGE 3 OF 4	C27 00.07 14.17 MirS297 19.07 C48 47.00 100.76 Strint Carry 1 19.07 C48 47.00 100.77 Strint Carry 1 19.07 C49 69.07 101.77 Strint Carry 1 19.07 C41 00.07 60.20 Mir 107 (11V) 53.47 C41 00.07 60.20 Mir 107 (11V) 53.47 C41 00.07 60.20 Mir 107 (11V) 53.47 C41 00.07 60.20 Mir 207 (11V) 53.47 C43 60.07 10.17 Mir 207 (11V) 53.47 C44 60.47 10.17 Mir 207 (11V) 53.47 C45 10.47 10.17 Mir 207 (11V) 53.47 C46 10.47 10.17 Mir 207 (11V) 53.47 C46 10.47 10.47 10.47 10.47 C47 10.44 12.347 Auge (11V) 12.377	142 837'34'84'8 6614 143 667'94'8' 8542 144 837'34'84'9 1114 146 663'34'92'9 1124	IDB BAPE INPRO 6412.07 640 MOPE SET VIC 941.08 647 MOPE SET VIC 941.08 648 MOPE SET VIC 643.04 649 MOPE SET VIC 643.04 640 MOPE SET VIC 643.04 640 MOPE SET VIC 643.04 640 MOPE SET VIC 643.04 641 MOPE SET VIC 643.04 643 MOPE MERT VIC 644.04 644 MOPE SET VIC 643.04 645 MOPE SET VIC 643.04 646 MOPE SET VIC 644.04	1 6741 64444 2 6466 64396 4 6466 64396 4 6466 64396 4 6466 64396 4 6466 64396 6 6466 64396 7 9466 64396 6 6452 64286 6 6452 64382 11 6776 6456 12 6452 64327 12 6452 64327 12 6452 64327 12 6452 64327 13 6452 64382 14 6452 64392 15 6452 64393 12 6454 64394 12 6456 64397 13 64564 5456 14 6456 64397 15 64564 5456 15 64564 5456 15 <t< td=""><td>Angla T Anally E (a) Con T LOT BA, FT ACREE 14 1997.3 42298 15 82298 42116 16 82298 22116 17 11816 42798 18 8006 4.2086 19 0466 4.2086 19 0466 4.2086 20 6066 4.2086 21 6066 4.2086 22 6066 4.2086 23 6066 4.2086 24 6066 4.2086 27 6066 4.2086 38 6006 4.2086 29 6066 4.2086 27 6066 4.2086 38 6006 4.2086 27 6066 4.2086 28 6006 4.2086 29 6006 4.2086 29 6006 4.2086 20 6006 4.2086 20</td><td>COT BALTY ACARS COT BALTY ACARS COT BALTY ACARS COT BALTY ACARS COT BALTY ACARS COT</td><td>1 110 2.86 1 130 2.96 1 130 2.96 1 130 2.96 1 130 2.96 1 130 2.96 1 100 2.06 1 100 2.06 1 100 2.06 1 100 2.06 1 100 2.06 1 100 2.06 1 100 2.06 1 100 2.06 1 100 1.06 1 100 1.06 1 100 1.06 1 100 1.06 1 100 1.06 1 100 1.06 1 100 1.06 1 100 1.06 1 100 1.06 1 100 1.06 1 100 1.06 1 100 1.06 1 100 1.06</td><td>PLAT OF BUFFALO RIBGE: PHASE 6 BUFFALO S5.859 ACRE FRACT OF LAND REFINACT NO. 325 CITY OF WASAMACHIE, LUIS COUNTY, TEAS SUTYEY, ASSIGNAT HE W. CALDER SUTYEY, ASSIGNAT HE W. CALDER SUTYEY, SASTRACT NO. 325 CITY OF WASAMACHIE, LUIS COUNTY, TEAS SUTYEY, SASTRACT NO. 325 CITY OF WASAMACHIE, SUBJEST CITY OF WASAMACHIEST CITY OF WASAMACHIEST CITY OF WASAMACHIEST CITY OF WASAMACHIEST CITY OF WASAMACHIEST CI</td></t<>	Angla T Anally E (a) Con T LOT BA, FT ACREE 14 1997.3 42298 15 82298 42116 16 82298 22116 17 11816 42798 18 8006 4.2086 19 0466 4.2086 19 0466 4.2086 20 6066 4.2086 21 6066 4.2086 22 6066 4.2086 23 6066 4.2086 24 6066 4.2086 27 6066 4.2086 38 6006 4.2086 29 6066 4.2086 27 6066 4.2086 38 6006 4.2086 27 6066 4.2086 28 6006 4.2086 29 6006 4.2086 29 6006 4.2086 20 6006 4.2086 20	COT BALTY ACARS COT BALTY ACARS COT BALTY ACARS COT BALTY ACARS COT BALTY ACARS COT	1 110 2.86 1 130 2.96 1 130 2.96 1 130 2.96 1 130 2.96 1 130 2.96 1 100 2.06 1 100 2.06 1 100 2.06 1 100 2.06 1 100 2.06 1 100 2.06 1 100 2.06 1 100 2.06 1 100 1.06 1 100 1.06 1 100 1.06 1 100 1.06 1 100 1.06 1 100 1.06 1 100 1.06 1 100 1.06 1 100 1.06 1 100 1.06 1 100 1.06 1 100 1.06 1 100 1.06	PLAT OF BUFFALO RIBGE: PHASE 6 BUFFALO S5.859 ACRE FRACT OF LAND REFINACT NO. 325 CITY OF WASAMACHIE, LUIS COUNTY, TEAS SUTYEY, ASSIGNAT HE W. CALDER SUTYEY, ASSIGNAT HE W. CALDER SUTYEY, SASTRACT NO. 325 CITY OF WASAMACHIE, LUIS COUNTY, TEAS SUTYEY, SASTRACT NO. 325 CITY OF WASAMACHIE, SUBJEST CITY OF WASAMACHIEST CITY OF WASAMACHIEST CITY OF WASAMACHIEST CITY OF WASAMACHIEST CITY OF WASAMACHIEST CI
	C37 60.607 141.17 MaTAZ2172 19.607 C38 47.007 100.79 670.7162/m21 68.47 C38 66.007 10.79 670.712/m21 68.47 C38 66.007 10.20.00 69.171.47 53.97 C41 60.007 65.200 69.770.170 53.47 C42 56.007 65.200 69.770.170 54.47 C43 56.96 59.327 10.972 10.277 C44 60.607 10.177 100.727.117 10.67 C44 60.607 13.177 100.727.117 10.67 C44 60.607 13.177 100.727.11 10.67 C44 60.607 13.177 100.727 10.67 C44 10.807 13.267 60.407 12.767 C44 10.847 13.267 64.407 12.776 C44 10.847 13.267 64.607/4774 12.867	142 837'34'84'8 6614 143 667'94'8' 8542 144 837'34'84'9 1114 146 663'34'92'9 1124	IDB BAPE INPOS 6412.07 640 MOPE SET VIN 941.08 647 MOPE SET VIN 941.08 648 MOPE SET VIN 941.04 649 MOPE SET VIN 641.04 640 MOPE SET VIN 643.04 640 MOPE SET VIN 643.04 640 MOPE SET VIN 643.04 641 MOPE SET VIN 643.04 643 MOPE MERT VIN 643.04 643 MOPE MERT VIN 644.04 644 MOPE MERT VIN 644.04	1 6741 64444 2 6466 64396 4 6466 64396 4 6466 64396 4 6466 64396 4 6466 64396 6 6466 64396 7 9466 64396 6 6452 64286 6 6452 64382 11 6776 6456 12 6452 64327 12 6452 64327 12 6452 64327 12 6452 64327 13 6452 64382 14 6452 64392 15 6452 64393 12 6454 64394 12 6456 64397 13 64564 5456 14 6456 64397 15 64564 5456 15 64564 5456 15 <t< td=""><td>Angla T Anally E (a) Con T LOT BA, FT ACREE 14 1997.3 42298 15 82298 42116 16 82298 22116 17 11816 42798 18 8006 4.2086 19 0466 4.2086 19 0466 4.2086 20 6066 4.2086 21 6066 4.2086 22 6066 4.2086 23 6066 4.2086 24 6066 4.2086 27 6066 4.2086 38 6006 4.2086 29 6066 4.2086 27 6066 4.2086 38 6006 4.2086 27 6066 4.2086 28 6006 4.2086 29 6006 4.2086 29 6006 4.2086 20 6006 4.2086 20</td><td>COT BALTY ACARS COT BALTY ACARS COT BALTY ACARS COT BALTY ACARS COT BALTY ACARS COT</td><td>1 110 2.86 1 130 2.96 1 130 2.96 1 130 2.96 1 130 2.96 1 130 2.96 1 100 2.06 1 100 2.06 1 100 2.06 1 100 2.06 1 100 2.06 1 100 2.06 1 100 2.06 1 100 2.06 1 100 1.06 1 100 1.06 1 100 1.06 1 100 1.06 1 100 1.06 1 100 1.06 1 100 1.06 1 100 1.06 1 100 1.06 1 100 1.06 1 100 1.06 1 100 1.06 1 100 1.06</td><td>PLATON BUFFALO RIDGE, PHASE 6 SEING A 55.589 ACRE TRACT OF LAND LOCATED IN THE W. DUNN SURVEY ASTRACT NO.303 FIRE V. CALDER BUFFALO RIDGE, PHASE 6 SEING A 55.589 ACRE TRACT OF LAND LOCATED IN THE W. DUNN SURVEY ASTRACT NO.303 FIRE W. CALDER BUFFALO RIDGE F. THESE SURVEY. AND FIRE FLIE POINT (FILES SURVEY. AND FILE FLIE POINT (FILES SURVEY. SURVEY. SURV</td></t<>	Angla T Anally E (a) Con T LOT BA, FT ACREE 14 1997.3 42298 15 82298 42116 16 82298 22116 17 11816 42798 18 8006 4.2086 19 0466 4.2086 19 0466 4.2086 20 6066 4.2086 21 6066 4.2086 22 6066 4.2086 23 6066 4.2086 24 6066 4.2086 27 6066 4.2086 38 6006 4.2086 29 6066 4.2086 27 6066 4.2086 38 6006 4.2086 27 6066 4.2086 28 6006 4.2086 29 6006 4.2086 29 6006 4.2086 20 6006 4.2086 20	COT BALTY ACARS COT BALTY ACARS COT BALTY ACARS COT BALTY ACARS COT BALTY ACARS COT	1 110 2.86 1 130 2.96 1 130 2.96 1 130 2.96 1 130 2.96 1 130 2.96 1 100 2.06 1 100 2.06 1 100 2.06 1 100 2.06 1 100 2.06 1 100 2.06 1 100 2.06 1 100 2.06 1 100 1.06 1 100 1.06 1 100 1.06 1 100 1.06 1 100 1.06 1 100 1.06 1 100 1.06 1 100 1.06 1 100 1.06 1 100 1.06 1 100 1.06 1 100 1.06 1 100 1.06	PLATON BUFFALO RIDGE, PHASE 6 SEING A 55.589 ACRE TRACT OF LAND LOCATED IN THE W. DUNN SURVEY ASTRACT NO.303 FIRE V. CALDER BUFFALO RIDGE, PHASE 6 SEING A 55.589 ACRE TRACT OF LAND LOCATED IN THE W. DUNN SURVEY ASTRACT NO.303 FIRE W. CALDER BUFFALO RIDGE F. THESE SURVEY. AND FIRE FLIE POINT (FILES SURVEY. AND FILE FLIE POINT (FILES SURVEY. SURVEY. SURV

STATE OF VERME 1

WHREAS GREE DEVELOPED, LAC is the case power of a LS 5000 acro tool of land bacamed in two functions and the second in the second intervent in the second in the second intervent intervent in the second intervent i

Mediamette di s 1/2 può rue red unit a san diamost "EDI All" found gizantesting bianumenti, as a nort popunte giurne di fue puo 13 bial core Seut, quene temp the mult presente yarres di bial resche Text di and a sont anno di anno di bial core Seut, quene temp the resce a sustano 15,10, pagi 12, pagi 14, p

TREASE (much 1273-137) Lost drappering the cost opti-of-may limit, plang a method i proporty lime of the cost 133–148 new trial, some bring the continuum property the of the and limit trial, a dataset of 133 JP that is a 197 million or of and a gain gammed "PRODER's BLL" on theoremity related at an over real work.

Indials from B070713" Lost, along a methodol generative has of the soul 200 JAA perc track and alon sedimond programs loss of the and Mark back, a dataman of 1777 19 here to a paint the above of the andrey hermonous apaperty moved of the and (10.04) percet to the sedimont programs el the and Start trief, and some on the and/or last line of Reling Acros and 2, Plant 1, Storeg as Anderso in Bo and Day and Status, concerning in the part thread for barrange's a Cahanat 2, Plant 1, Storeg as Anderso in Comple, Tools, I.a., Status, and and the stat thread for the range's a Cahanat 2, Page 32, Plat Septembre, [In

NCC booth 2014/020° (and, asseq a deprimant prigmery low of this and 158 364 area tost and along the send may of fathing America's PAsset 1 a section of UT2 In feed to to 3/2 and more read-units q 2 mits grow based (Controlling Alexansors) at a population control and and the fathing America Science 2. Alexan 1 and a controlment preparity assessment) at a population of total fathing America Science 2. Bases 1 and a controlment preparity assessment (a population of total fathing America Science 2. Bases 1 and a controlment preparity assessed of a second total of total deprivation for the Control preparity and preparity and a second science 2. Bases 1 and 12.2.2.3. America total of total deprivation of the Control preparity and preparity and the control of the Control preparity and total deprivation of the control preparity and the Control preparity and preparity and the control preparity and the control of the control preparity and th

THENES locally 22"SPEED Case and a non-case provide a second property loca of the most \$15.564 perce to out, perceptioners and the case that a second the case of the case the case of the case the case of the case of the case to case of the case o

THENCE house NOT 1 147 Week, some a manifestel grouperty time of the and 1.56 Julio auto trans, same has non-mean grouperty line of the same of the Capatro brack, a deserve of 957 2.1 keek to an one read out of the r coefficient preserve generar of the horean decembed brack of hand, come formed at the mean coefficient preserve of buffets manifer, Press b. Some groupeded distance to the and Caro and then, attra or hand-for an

THERE's depending the tend dropentic lines, your and arrays the tend 118.866 sore tract, and along the propend parts, sertimed, and contenty Adddow lines of the last buffele folge, Place 5 line following disustee and deplaces.

North 317 SH 207 Young a million of 200.38 Net to an one out on; North 1319732" East, a distance of 23.25 feet to an eran red cet,

Marth St"LETZE" Week, a datance of Stidle last to an year rad sat; For the JS "18 24" House, a distance of 21.21 boot to an even rule on. Herth 32"18'38" threat, a destance of 238-88 freet to an man red are. Inorth 13" NF \$3" East, a declarice of 21 25 Poet to an men red sor, Incode Self-NETS.IT East, 37 DB form to an more real way; North 3174738" Wash, a Subana of 3 No.88 feet to an even rad on. levels 34"49" 32" tired, a distance of 436.00 fast to an iron red cor. North \$1"10"30" Wrote, a distance of 100-88 fact to an man red set. Smooth SAT OF SAT Word, a distances of [SALSE-free by an own cash so; beam \$27287287 dest, a material of 200400 feet to an error entrol. (muth 58° ell' 32° Tiroc), o divience of 50 00 reat to on man rad pai. South LPMF 5.2" literal is delivery of 21.23 (parties or you real arti-Tando 12749732" Units, a distance of LBS 00-toes to an one red say, North 31710710" West, a detaunt of Milt 41 feet to an test ration. terth 14°63'53" Cert, a destance of 142 T7 limit to an interved set; Martin Silf-Aff 31" East, a distance of 133 03 foot to an upp red out. North SU(10734" treas, a descence of 105-88 loor up as over out un-North-21%0730° Wood, a distance of 130.00 front to on one read out at the begin to the left learning a radius of 533.00 front; Along and serve in the lock, on set longs of \$5.42 feet, and areas a short when been teach 6739/26" East, a deleter longs of \$5.42 feet 10 on teached ant, Month 22/36/57* Wrott, a distance of \$5488 feat to an mon-rod sat; Poprofe 33 "30"MI" Wratt, a multiverse of 3 54 33 faunt to an even read unit.

How The SUP 2017 E. a destance of 130.00 from to an over real ant; North 317007007 Next, a designer of \$1.00 lead to an even red set. North \$1729'52' fast, a datarea of \$16.00 foot to or mon red out.

Hunter LET2R SLT Gast, a destance of 21.25 text to an even red only Martin 56"29"52" East, a distance of 0.33 fast in an man red ver Prontin 3.2 "SIGNE" Writel, is distance of 10 dB from the an own rad any

handh MT20137 Minist, a distances of \$.38 feet to an even red part, Numbh 31 "30"00" street, a destance of 115 00 fact to an own real age. South MC27127 Vend, a desarrow of 210 Gb feat to an part and use

Anoth 31."SPIM" Anti, a destance of 139.03 host bit on with real test of the tangemeng of a mon-tangent gurve to the full larving a making of 42.0.00 feat,

With sold corver to the loft, or are length of 25 64 foot, and assess a shord which boars faugh 42"Md (0". West, a shord length of 74 73 foot to an even rad say; Bouch 79" \$1,34" mont, a delinear of 22.03 feet to ge true register;

Ineth 33"23 GP W, a statement of \$2.00 feet to an own and are:

Bowin $3\pi^{0}\pi^{0}$ (E.e.), a destance of 22.02 hore to an over real set in the tangening of a dest-singuint sprar to the large data of 425.00 from,

Along tool spread to the tort, on one longth of \$0.07 form, and astrone a strong which issues (double \$7.50 k 42* Week, a shared longth of \$5.07 four top an strop right ust;

boom 29"19"21" Work, a distance of 76.07 text to an eron rad set,

Boots 50 "MP32" theat, a dataset of 30.02 lost in the beginning of a anti-tengent surve to the right forms of 351.00 low;

Along soid surve by the right, on arc tanget of 327.99 feet, and amous a shard union boars leaves 42"46.00" West, a shoul longer of 127.33 feet feet to universed out.

North E1"(2124" Wint, 5 distance of 423 \$1 real to on real set on a marthwest property and at the and E18 S46 ares trait, come being the alarementaned auchasterity reproduces for all focushaut feed.

TRENET stang the neutronic property times of the sent 11d 34d serve tract and along the cell southecessory right of very law the following process and detences. both MPN MP and, a detained of (13.77 but to a 1/2 mm red red with an display can be indicated (descention)

Booth 33% L4" Cast, a distance of 300 Mb feet to a 3/2 west even red with 6 year element "NS8 MC " fracts States the distance of γ

Horth 56729127 East, a distance of .056 4.0 Feet to the beginning of a Langert serve to the right horizing a radius of 500 KH Herc:

Along and serve to the right, as are implied by 30 keV, and serves a short which bears forth $00^{\circ}20.55^{\circ}$ East, a short length of 500.72 hour to the HERITOR OF SEGMENDES. The horomotovet destarbood treat of lond estimate a systemated error of \$5.500% arrays \$1.421.828 servers facts of land, more at tass.

* DWWER'S BEEKATION *

CRE KNOWN BY ALL MEN THEOR PRESENTS:

Now, Therefore is serving in rule, all cash Theigh (Regign YE). The off the Edit Serving in rule, all cash Theigh (Regign YE). The off the Edit Serving (Fig. Like, change have in para for bandy the top of the off, and the off the top off theigh the top off theight the top off the top off the top off theight the top off the top of the top off the top o

This dast approved inducts his of pixting ordinances, noise, regulations and reco Viewshalton, Tamp one at the City of

AND the the _____ day of _____ 0404 E00EW000.LLC

Date deliberant Agent for SABA Lagranted, LLC

Present Institute and Taxa

GIVEN UNDER MY INAND AND SEAL OF OFFICE, un this live _ day of _____ . 342 3

Instary Public, State of ______

6706 226700002, LLC 2006 BALLAI PEWY, ITT 400 PLAVE, TZ 75002 PW (827) 436 2122 ATTH: DODAT SAMUEL



Spooner & Associates ING OTHER , BLATE HIS STATEM, MILLARD, MILLARD, MILL Market Brand Brand Brand Brand Brand Brand Brand The Barley Mills Mills - Back House

PLAT O **BUFFALO RIDGE, PHASE 6** EFIN A 34.358 CARE TACK TO FLAN LOCATED IN THE W. DUNN BURVEY. ABSTRACT NO. 303 A THE W. CALBRI BURVEY ABSTRACT NO. 235, CTV DO MALANACHE ELLO GOTT. TEAS 1177 LOTS - 85.3595 ACRES FEBRUARY - 2021 ACE 4 OF 4

Ever & Incomer, II P L & Team Pagent stands the 1822 Date STATE OF TEXAS 8

berened on the ground during the mosts of Depression, 2023

COLUMN OF TANKAN §

-

COUNTY OF TANKANT O

Section 1. The undersampled, a factory Public or and the this case Laurity and Barca. An inter damameter approach BFG. 5. INDUCKE, however to may be the gardean unbown down a undersheet the the foregoing employment and extensionalized to the most the terms that a public or the source that an employment of the superstrained by the second terms of the terms for the purpose; and considerance Theorem managed, and is the superstrained statud.

Third F. Enc S. Tpocane: a Registerial Professionane Land Serveyor, in the 'Blood of Toolo. do hereby write this Med pills was professed firsts as single servey no the ground of this property and their all blatch measurements and aboves youry above order on porcease aspectoses, and to asteriates with the plating regulatores of the City of Wood-Sector. Sees.

THE DOCIMENT IS PRELIMINART POR REVEW PUBPOLIS ONLY ERC 1. MOONER, R.P.L.S. REPRUART 1, 2023

davies under we make and MAL OF COSE, on the Dis _____ day of _____ 2023

Referer Public, Base of Tenes.

* 43103844 100753 *

The behavious interest therease are based on the found monumentation of Bullets Rober, Phone 5, or pleases an time Final Fiel propagated by Samter Consulting Services bits, detail format 2, 2015, and well black for second

- According to the Flood decorates that is due deducted by the short largest of the short result. According to the Flood decorates that is due deducted by the short control lineariests (According the Short of the
- All preparity somers are manumant with a \$78 milli and rod with a cos shamood "\$9 shows otherwise hasses. .
- ÷

- This past was projected wolf-link the permit of a gray of a Commonweat for Time Issuerand or spared by a Time Collapser. The passements global hardware by the one-passement information in Season & Antonions and does not emply field any which constraints, investments, mathemation, or other memory of research doe not allow the added projective field and which research was performed by Spacence & Antonions, in:
- If Indowerk Cambricotta antipropeny at Bight of Ayana progred to the part
- The Herne Dunier's Assess and the statement of the same
- Solving a partners of this addition by more and bounds is a valuation of Cay Ordmance and Date Law and is subject to fines and collifications of subless and limiting parents. nonng Open Speur Lau. CRETHICATE OF APPROVAL es. Cry of W Butt Approved by: City Counted, City of Wandhadro Mayor Dena

dentes. Dene



Planning & Zoning Department

Plat Staff Report

Case: SUB-5-2021

MEETING DATE(S) Planning & Zoning Commission:

February 23, 2021

1)

City Council:

March 1, 2021

ACTION SINCE INITIAL STAFF REPORT

At the Planning & Zoning Commission meeting, held February 23, 2021, the Commission voted 5-0 to recommend approval of plat no. SUB-5-2021, as presented.

The Commission also voted 5-0 to recommend denial of the Petition of Relief Waiver to waive park land dedication fees for the subject property.

CAPTION

Consider request by Chad Crawford, Brittain & Crawford Land Surveying & Topographic Mapping, for a **Plat** of Garden Valley Addition for 1 lot, being 11.871 acres situated in the J.B. & Ann Adams Survey, Abstract 5 (Property ID 242239) – Owner: Clint Nolen, Garden Valley Apartments, LLC (SUB-5-2021)

APPLICANT REQUEST

The applicant is requesting to plat this property for continued multi-family use. The applicant is also requesting a petition of relief waiver from City Council to waive park land dedication fees for the subject property.

CASE INFORMATION Applicant:	Chad Crawford, Brittain & Crawford Land Surveying & Topographic Mapping
Property Owner(s):	Clint Nolen, Garden Valley Apartments, LLC
Site Acreage:	11.871 acres
Number of Lots:	1 lots
Number of Dwelling Units:	213 units
Park Land Dedication:	The cash in lieu of park land dedication for this case is estimated at \$85,200.00 (\$400.00 per unit at 213 units).
Adequate Public Facilities:	Adequate public facilities are available for the subject site.
SUBJECT PROPERTY General Location:	240 Park Place Blvd



Parcel ID Number(s):

Current Zoning:

Existing Use:

Platting History:

Site Aerial:

242239

Multifamily-2

Multifamily Apartments

This property is located in the J.B. & Ann Survey, Abstract 5



PETITION OF RELIEF WAIVER REQUEST

<u>Background</u>

The preliminary plat for the Garden Valley Addition (PP-17-0138) was approved by City Council on November 6, 2017. The preliminary plat staff report noted that cash in lieu of park land dedication was estimated to be \$84,800.00 (212 residential units at \$400.00 per dwelling). This amount has increased an additional \$400.00 due to the fact the number of dwelling units increased from 212 units to 213 units.

After the approval of the preliminary plat, building permits were issued in April 2018, and the apartments that are on site now were constructed. The building permits were released in err and a final plat should have been required for the release of the building permits. In December 2020, staff determined that a final plat for the project had not been approved, and the applicant is now proceeding through the platting process with this case.

Waiver Request

The applicant is requesting that they receive a petition of relief waiver for cash in lieu of park land dedication fees. In proceeding with the plat, the applicant has raised a few concerns on their end:

- 1. The buildings have received permitting and are already constructed complete with a Certificate of Occupancy without requiring any park land dedication or cash in lieu of park land dedication.
- 2. The Title Company has disclosed to the applicant that platting is not a requirement for selling the property.

Required P&Z Action

Due to this case having a petition for relief waiver associated with it, the Planning and Zoning Commission must provide City Council a recommendation on two separate items:

- 1. Either a recommendation of approval or disapproval of the plat.
 - Bear in mind that since this is a plat case, approval with comment will not be an option.
- 2. Either a recommendation of approval or denial of the petition of relief waiver.

PLAT RECOMMENDATION

Based on the details provided in this Staff Report and the present status of the documents subject to the request, the Planning and Zoning Department recommends:

- Disapproval
- Approval, as presented.

PETITION OF RELIEF WAIVER RECOMMENDATION

Based on the details provided in this Staff Report and the present status of the documents subject to the request, the Planning and Zoning Department recommends:

- Disapproval
 - 1. It is staff's belief that while the City erred in allowing the building permits to be released for construction, this action does not eliminate the applicant's responsibility to pay the park land dedication fees.
 - The preliminary plat staff report, presented to City Council on November 6, 2017, noted that cash in lieu of park land dedication was estimated to be \$84,800.00 (212 residential units at \$400.00 per dwelling). This amount has increased an additional \$400.00 due to the fact the number of dwelling units increased from 212 units to 213 units.
 - 3. Staff also notes that the platting of this property is a City requirement, no matter whether the Title Company requires a plat or not.
- Approval, as presented.

ATTACHED EXHIBITS

1. Plat Drawing

APPLICANT REQUIREMENTS

1. If approved by City Council, within 30 days the applicant shall provide the Planning Department one revised electronic plan set that incorporates all comments.

CITY REQUIREMENTS FOR PLAT RECORDING AND FILING

A plat shall not be filed with the Ellis County Clerk until:

1. All utilities, infrastructure, and other required improvements have been installed and a letter of acceptance associated with the utilities and infrastructure installation has been received from the Public Works Department;

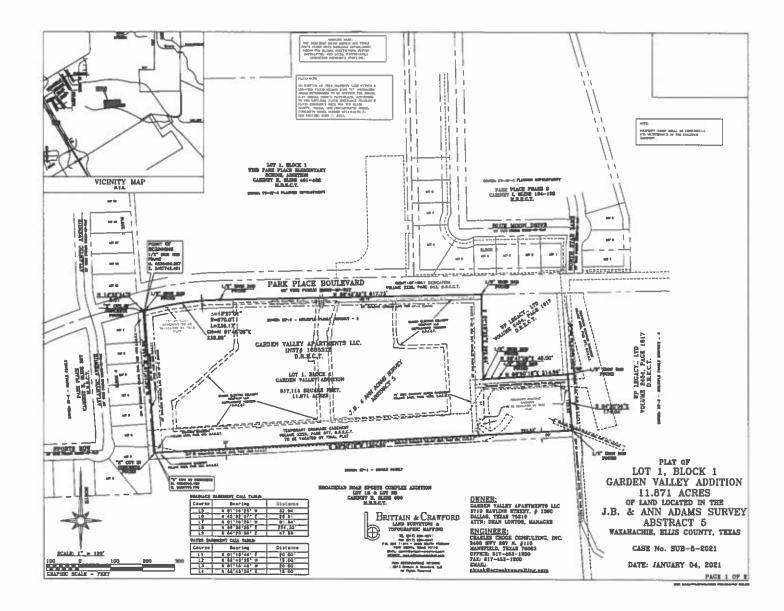
2. A drainage study has been conducted and/or a traffic impact analysis has been conducted as required by the City's subdivision ordinance.

(7)

STAFF CONTACT INFORMATION

Prepared by: Chris Webb Planner cwebb@waxahachie.com Reviewed by: Shon Brooks, AICP Director of Planning sbrooks@waxahachie.com

Page 4 of 4





VINEREAR, GARCEN VALLEY APARTMENTS LLC IS THE GRAER OF 11 STI ACRES OF LAND BITLATED IN THE JS & ANN ADMIS BURYEY ABSTRACT NO & ELLIS COUNTY TEXAS, AND BEING MORE PARTICLEARLY DESCRIBED AS FOLLOWS

BEING 11 871 ADRES OF LAND LOCATED IN THE J. B. & ANN ADAMIS SUIVEY ABSTRACT NO E, WAXAWACHE, BLUS COUNTY, TEXAS AND BEING THE AWAIT THACT OF LAND COUNTYED TO ARROW VALEY ANATIMENTS LLE, BY THE DEED RECORDED WINNITRASHIT NO 1983INL OF THE OEDD RECORDS OF TALLS COUNTY. TEXAS AND 11 811 ADRES OF LAND BEING WORE PARTICLAMLY DECREMEND BY METER AND BOUNDE AF FOLLOWS

BECREMEND AT A 15 FROM ROD FOUND AT THE HORTHEAST CORNER OF A TRACT OF LAND CONVEYED TO THE GTY OF WALAWACHE, BY THE OBDE RECORDED AN VALUE THE THANG THE CORNER OF THE DEDD RECORDS OF ELLIS COLATY. TUDAE, AND AND POINT OF BECREMENT AT THAN THE BOUTH ROD FOUND THE THE RULE ROD LANDAU A 14 FOOT WHERE RULE ROD AT VALUE.

THENCE ALONG THE NORTH BOUNDARY LINE OF AFOREBAID GARDEN VALLEY APARTMENTS LLC TRACT AND THE BOUTH ROUT-OF-WAY LINE OF PARK PLACE BOLLEY/ARD, AR FOLLOWS 1 NORTHEASTERLY 206 IT FEET, ALONG A CURVE TO THE RIGHT HAVING A RADIUS OF 970 DO FEET, A CENTRAL ANGLE OF 13' \$7 D1' AND A CHORD BEAMING IN 51' RE OF E. 235.56 FEET TO A 1F IRON ROD FOLKD AT THE END OF EAD CURVE,

2 H HH "47 30" E 317 73 PEET, TO A ST INON HOD POUND AT THE MOST HORTHEAST COMMER OF BAD DARGEN VALUE APARTMENTS LC TRACT AND THE NORTHMERT COMMER OF A TRACT OF UNK) COMPETED TO WE LCOACY. LTD, BY THE DEED RECORDED IN VALUE 2444 PARK B117, OF THE DEED RECORDED OF BLUE COLLIFY, TEXAL

THENCE & 611 19 29 E 282 M FEET ALONG THE EAST BOUNDARY LINE OF BAD GARDEN VALLEY APARTMENTS LLC TRACT AND THE WEST BOUNDARY LINE OF BAD WE LEGACY. LTD, TRACT TO A 14 190N ROD FOUND.

THENCE ALONG THE MOST BOUTHERLY NORTH BOUNDARY LINE OF SAD GARDEN VALLEY APARTMENTS LLC TRACT AS FOLLOWS

2. NALEY 1971 E 214 94 FEET, TO A 15' IRON ROD FOUND AT THE MOST SOUTHERLY NORTHEAST COMMER OF BAD GARGEN VALEY APARTMENTS LLC TRACT,

TAKACE BALL TO FE ALL THE PLAN AND THE MANNER AND THE COMMON LIKE OF BALL DARREN WALLEY ANAMUNOTING TO THE SAME COMPANY OF AND THE REST FLAN AND THE REST FL

THEORE 8 MF 00 FFW 1368 B FEET ALCORD THE BOUTH BRUEDAY LIKE 00 AND GARDEN VALUE AVAILUES AVAILTING THE THICH AND THE WORTH BRUEDAND THE OF BRUE TYPE TO MULAUH-GARD THACT, TO AN YEAR CUT IN CONCERNING TRADING TO AN BOUTHWEET COMMEN OF AND ANDERD VALUES? AVAILTING THE LACE THACT AND THE BOUTHWEAT COMMEN OF MORESAND CITY WALKAN-CHET THACT RECORDER IN VALUES 7738 FANGE 1984.

THENCE ALONG THE WEET BOUNDARY LINE OF BAID GARDEN VALLEY APARTMENTS LLC TRACT AND THE EAST BOUNDARY LINE OF BAID CITY OF WARAHACHE TRACT AS FOLLOWS

CANNOT BOALD - FEET

2 H 14' BF 6F 8 51 FEET. CONTINUING ALONG THE WEST BOUNDARY LINE OF EAD GARDON VALLEY AMAITMENTS LINE TRACT AND THE BAIL BOUNDARY LINE OF BAD CITY OF WARAHIGHE TRACT. TO THE PLACE OF BESINENING CONTAINING 11 571 ACRES 11' THE GUIDANT PETT OF LINE.

Oty Approval of Plat

ed for properedge of the Real plat

Approved by the Planning and Earling Conversionan Data:

Dute



WITNESS MY HAND THIS THE DAY OF

GARDER VALLEY APARTMENTS LLC

īπ

ANTHORIZED SIGNATURE OF COMMER

PRINTED WANE AND TITLE

STATE OF TELAS

COUNTY OF BLUE 5

GIVEN UNDER MY HAND AND BEAL OF OFFICE, THIS _____ DAY OF _____, 2021

NOTARY PUBLIC IN AND FOR THE STATE OF SEXAS

MY COMMANDA EXPIRES __

ENERGY ALL MEN BY THESE PRESENTS:

THAT L BLUART F ANTH, DO HENER CERTRY THAT I PREPARED THIS PLAT FROM AN ACTUAL AND ACCURATE SURVEY OF THE LAND AND THAT THE COMINER MOMARENTS INCOME TREEDO AS ART WERE PROPERTY PLACED UNDER MY PERSONAL SUPERVISION HILD ALCORDARCE WITH BESIZENDES DECIMALES OF THE CITY OF WARMANCES

STLART F IND TH REDISTERED PROFESSIONAL LAND SURVEYOR STATE OF TEXAS NO. 54M



PLAT OF LOT 1, BLOCK 1 GARDEN VALLEY ADDITION 11.871 ACRES OF LAND LOCATED IN THE J.B. & ANN ADAMS SURVEY ABSTRACT 5 WAXABACHER, BILLS COUNTY, TEXAS

CASE No. SUB-5-2021

DATE: JANUARY 04, 2021 PAGE 2 OF 2

Planning & Zoning Department

Zoning Staff Report

Case: ZDC-6-2021

MEETING DATE(S)

Planning & Zoning Commission:

February 23, 2021

8

City Council:

March 1, 2021

ACTION SINCE INITIAL STAFF REPORT

At the Planning & Zoning Commission meeting, held February 25, 2021, the Commission voted 5-0 to recommend denial of the zoning change ZDC-6-2021.

CAPTION

Request by Michael Head, Kosmos Solar, for a **Specific Use Permit** for Rooftop Solar Panel System use within a Single Family-2 zoning district, located at 203 Shetland Court (Property ID 267630) – Owner: MATTHEW J & NICHOLE L CANUTE (ZDC-6-2021)

APPLICANT REQUEST

The applicant is requesting a Specific Use Permit (SUP) to allow for the placement of solar panels on the rooftop elevation facing the front right-of-way.

CASE INFORMATION Applicant:	Michael Head, Kosmos Solar				
Property Owner(s):	Matthew J & N	Matthew J & Nichole L Canute			
Site Acreage:	0.436 acres				
Current Zoning:	Single Family-2	(SF-2)			
Requested Zoning:	SF-2 with SUP to allow solar panels placed on the rooftop elevation facing the front right-of-way				
SUBJECT PROPERTY General Location:	203 Shetland Ct.				
Parcel ID Number(s):	267630				
Existing Use:	Single Family Residence				
Adjoining Zoning & Uses:					
	Direction	Zoning	Current Use		
	North	SF-2	Single Family Residence		
	East	SF-2	Single Family Residence		

South

West

SF-2

SF-2



Single Family Residence

Single Family Residence

Future Land Use Plan:Low Density ResidentialComprehensive Plan:This category is representative of smaller single family homes
and some duplex units. The majority of Waxahachie's current
development is of a similar density. It is appropriate to have
approximately 3.5 dwelling units per acre.Thoroughfare Plan:This property is accessible via Shetland Ct.

Site Image:



PLANNING ANALYSIS

The applicant is seeking a Specific Use Permit to allow the placement of solar panels on the front facing rooftop elevation of the house. Historically, the City required a Specific Use Permit for all proposed solar panels, and the placement of solar panels facing any ROW was not allowed per our zoning ordinance. On January 21, 2020, City Council voted to amend the rooftop solar panel systems language in Sec. 5.01 of the zoning ordinance to allow for solar panels to face the ROW on the sides and rear of a residence. However, the language not allowing solar panels to be placed on the front ROW facing rooftop elevation was left in place.

Staff has discussed the solar panel placement requirements, and sent the list of solar panel requirements to the applicant. The applicant has indicated he would like to take the opportunity to obtain an SUP to allow for the placement of solar panels on the front facing rooftop elevation.

PUBLIC NOTIFICATIONS

To comply with State law contained in Local Government Code Chapter 211 and the City's public hearing notice requirements, <u>32</u> notices were mailed to property owners within 200 feet of the request. In addition, a notice was published in the Waxahachie Sun and a sign was visibly posted at the property.

PROPERTY OWNER NOTIFICATION RESPONSES

Staff received three (3) letter of support for the proposed rooftop solar panel system.

STAFF CONCERNS

1. Per Sec. 5.01 of the City of Waxahachie Zoning Ordinance, panels shall not be installed on rooftop elevations facing the front right-of-way.

18

APPLICANT RESPONSE TO CONCERNS

1. The applicant has stated he wishes to present his proposed solar panel layout, as is, to P&Z and City Council.

RECOMMENDATION

Based on the details provided in this Staff Report and the present status of the documents subject to the request, the Planning and Zoning Department recommends:

- 🛛 🛛 Denial
 - 1. Per Sec. 5.01 of the City of Waxahachie Zoning Ordinance, solar panels shall not be installed on rooftop elevations facing the front right-of-way.
- Approval, as presented.
- Approval, per the following comments:

ATTACHED EXHIBITS

- 1. PON Responses
- 2. Ordinance
- 3. Exhibit A Location Map
- 4. Exhibit B Site Plan

APPLICANT REQUIREMENTS

1. If approved by City Council, applicant can apply for building permits from the Building and Community Services Department.

STAFF CONTACT INFORMATION

Prepared by:Reviewed by:Chris WebbShon Brooks, AICPPlannerDirector of Planningcwebb@waxahachie.comsbrooks@waxahachie.com

Page 3 of 3

Property D	Owner's Name	Accesso	Legal Description	Owner's Address	Owner's City	Owner's State	Owner's ZIP	Physical Address
267542	BRYANT ANNETTE	0 279	LOT 22 BLK K MUSTANG CREEK PH 4 .279 AC	117 CANTLE ST	WAXAHACHIE	TX	75165	117 CANTLE ST WAXAHACHIE TX 75185
267543	JACKSON AARON E	0 279	LOT 23 BLK K MUSTANG CREEK PH 4 . 279 AC	115 CANTLE ST	WAXAHACHIE	TX	75165	115 CANTLE ST WAXAHACHIE TX 75165
267544	SANCHEZ SERGIO & EDITH VAZQUEZ RAMOS	0 279	LOT 24 BLK K MUSTANG CREEK PH 4 .279 AC	113 CANTLE ST	WAXAHACHIE	TX	75165	113 CANTLE ST WAXAHACHIE TX 75165
267545	GARZA RAMON	0 279	LOT 25 BLK K MUSTANG CREEK PH 4 .279 AC	111 CANTLE ST	WAXAHACHIE	TX	75165	111 CANTLE ST WAXAHACHIE TX 75165
267603	ZAMORE YOEL & YENIA M FIALLO	0 203	LOT 7 BLK W MUSTANG CREEK PH 4 203 AC	211 HITT 6T	WAXAHACHIE	TX	75165	211 HITT ST WAXAHACHIE TX 75185
267604	PRIEST ANDREW L& BERTHA A	0 235	LOT 8 BLK W MUSTANG CREEK PH 4235 AC	209 HITT 6T	WAXAHACHIE	TX	75165	209 HITT ST WAXAHACHIE TX 75185
267605	SMITH CLAYTON D & DEENA	D 228	LOT 9 BLK W MUSTANG CREEK PH 4 228 AC	207 HITT ST	WAXAHACHIE	TX	75165	207 HITT ST WAXAHACHIE TX 75185
267606	WILKERSON MICHELLE M	0.205	LOT 10 BLK W MUSTANG CREEK PH 4: 0 208 AC	205 HITT 6T	WAXAHACHIE	TX	75165	205 HITT ST WAXAHACHIE TX 75185
267607	JOHNSON CEDRIC C & BRANDI TRAYLOR	0 208	LOT 11 BLK W MUSTANG CREEK PH 4: 0 208 AC	203 HITT ST	WAXAHACHIE	TX	75165	203 HITT ST WAXAHACHIE TX 75185
267606	INCE JAMES E & ANDRIANA Y RODRIGUEZ	0.198	LOT 12 BLK W MUSTANG CREEK PH 4 198 AC	201 HITT ST	WAXAHACHIE	TX	75165	201 HITT ST WAXAHACHIE TX 75165
267609	RAMIREZ JOSE G & REBECCA S	0 245	LOT 1 BLK X MUSTANG CREEK PH 4 . 245 AC	3303 E PARKS AVE	WAXAHACHIE	TX	75165	210 HITT 6T WAXAHACHIE TX 75165
267610	JONES TENAYA & JAQUAN R WHITE	0 229	LOT 2 BLK X MUSTANG CREEK PH 4: 0 229 AC	208 HITT ST	WAXAHACHIE	TX	75165	208 HITT ST WAXAHACHIE TX 75165
267612	POLK DEMETRIA D	0.197	LOT 4 BLK X MUSTANG CREEK PH 4 197 AC	204 HITT ST	WAXAHACHIE	TX	75165	204 HITT ST WAXAHACHIE TX 75165
267614	OROPEZA TAURINO	0.185	LOT 6 BLK X MUSTANG CREEK PH 4: 0.185 AC	200 HITT ST	WAXAHACHIE	TX	75165	200 HITT ST WAXAHACHIE TX 75165
267615	LOWE MATTHEW G	0 208	LOT 7 BLK X MUSTANG CREEK PH 4 . 208 AC	114 CANTLE ST	WAXAHACHIE	TX	75185	114 CANTLE ST WAXAHACHIE TX 75165
267617	PAPE JOSHUA E & SOPHIA R	0.185	LOT 9 BLK X MUSTANG CREEK PH 4 _185 AC	3456 MARQUES CT	CASTRO VALLEY	CA	94546	110 CANTLE ST WAXAHACHIE TX 75165
267618	WARD QUINCY L & ANDREA L	0.185	LOT 10 BLK X MUSTANG CREEK PH 4 185 AC	108 CANTLE ST	WAXAHACHIE	TX	75185	108 CANTLE ST WAXAHACHIE TX 75165
267619	JOHNSON EARNER & GWENDOLYN R	0.185	LOT 11 BLK X MUSTANG CREEK PH 4 185 AC	108 CANTLE	WAXAHACHIE	TX	75165	108 CANTLE ST WAXAHACHIE TX 75165
267625	VERDUGO ANTONIO	0 314	LOT 17 BLK X MUSTANG CREEK PH 4 314 AC	213 BAY ST	WAXAHACHIE	TX	75165	213 BAY ST WAXAHACHIE TX 75165
267625	CLARK LEGRANT & SHONTELLE	0 352	LOT 18 BLK X MUSTANG CREEK PH 4 352 AC	200 SHETLAND CT	WAXAHACHIE	TX	75165	200 SHETLAND CT WAXAHACHIE TX 75185
267627	ABDULLAH KHIRY J		LOT 19 BLK X MUSTANG CREEK PH 4 213 AC	202 SHETLAND CT	WAXAHACHIE	TX	75165	202 SHETLAND CT WAXAHACHIE TX 75185
267628	MENDOZA ADRIAN E		LOT 20 BLK X MUSTANG CREEK PH 4 . 306 AC	206 SHETLAND CT	WAXAHACHIE	TX	75165	206 SHETLAND CT WAXAHACHIE TX 75165
267629	HALEY CHRISTOPHER CODY	0.381	LOT 21 BLK X MUSTANG CREEK PH 4 .381 AC	205 SHETLAND CT	WAXAHACHE	TX.	75165	205 SHETLAND CT WAXAHACHIE TX 75165
267630	CANUTE MATTHEW J & NICHOLE L		LOT 22 BLK X MUSTANG CREEK PH 4 436 AC	203 SHETLAND CT	WAXAHACHIE	TX	75165	203 SHETLAND CT WAXAHACHIE TX 75165
267631	MORLOCK CASSANDRA M & DANIEL H AGUILAR		LOT 23 BLK X MUSTANG CREEK PH 4 368 AC	201 SHETLAND CT	WAXAHACHIE	TX	75165	201 SHETLAND CT WAXAHACHE TX 75165
267632	RICHARDSON ANDREW & CHARMAINE		LOT 24 BLK X MUSTANG CREEK PH 4: 0 261 AC	223 BAY ST	WAXAHACHIE	TX	75165	223 BAY 5T WAXAHACHIE TX 75165
267633	OSWALT GARY & LANA		LOT 25 BLK X MUSTANG CREEK PH 4 .24 AC	225 BAY ST	WAXAHACHIE	TX	75165	225 BAY 5T WAXAHACHIE TX 75165
267634	HERNANDEZ REY L	0 261	LOT 25 BLK X MUSTANG CREEK PH 4 .261 AC	227 BAY ST	WAXAHACHIE	TX	75165	227 BAY ST WAXAHACHIE TX 75165
267611	PROPERTY OWNER	0		205 HITT ST	WAXAHACHIE	TX	75165	206 HITT ST WAXAHACHIE TX 75165
267620	PROPERTY OWNER	0		104 CANTLE ST	WAXAHACHIE	TX	75165	104 CANTLE ST WAXAHACHIE TX 75165
257513	PROPERTY_OWNER	Q		202 HITT ST	WAXAHACHIE	TX	75165	202 HITT ST WAXAHACHE TX 75165
267816	PROPERTY OWNER	0		112 CANTLE ST	WAXAHACHIE	TX	75165	112 CANTLE ST WAXAHACHIE TX 75165

1

PON RESPONSES_ZDC-6-2021



City of Waxahachie, Texas RECEIVED FEB 1 5 2021 Notice of Public Hearing Case Number: ZDC-6-2021

HALEY CHRISTOPHER CODY 205 SHETLAND CT WAXAHACHIE, TX 75165

The Waxahachie Planning & Zoning Commission will hold a Public Hearing on Tuesday, February 23, 2021 at 7:00 p.m. and the Waxahachie City Council will hold a Public Hearing on Monday, March 1, 2021 at 7:00 p.m. in the Council Chamber at the Waxahachie City Hall, 401 South Rogers Street, Waxahachie, Texas to consider the following:

 Request by Michael Head, Kosmos Solar, for a Specific Use Permit for Rooftop Solar Panel System use within a Single Family-2 zoning district, located at 203 Shetland Court (Property ID 267630) – Owner: MATTHEW J & NICHOLE L CANUTE (ZDC-6-2021)

You received this notice because your property is within the area of notification as required by law. As an interested party you are welcome to make your views known by attending the hearings. If you cannot attend the hearings, you may express your views by filling in and returning the bottom portion of this notice. Please contact the Planning Department at (469) 309-4290 or via email: <u>Planning@Waxahachie.com</u> for additional information on this request.

Case Number: ZDC-6-2021

City Reference: 267629

Your response to this notification is optional. If you choose to respond, please return this form by 5:00 P.M. on *Tuesday, February 16, 2021* to ensure inclusion in the Agenda Packet. Forms can be e-mailed to <u>Planning@Waxahachie.com</u> or you may drop off/mail your form to City of Waxahachie, Attention: Planning, 401 South Rogers Street, Waxahachie, TX 75165.

Comments: We have no objections or	
<u>Clistopher Haley</u> Signature	2/14/2021
Signature <u>Unristopher</u> <u>Haley</u> Printed Name and Title	Date 205 Shetland Court Address

It is a crime to knowingly submit a faise zoning reply form. (Texas Penal Code 37.10)

If you are not the addressee at the top of this form, but would like to submit a response, please contact the City for a blank form.

RECEIVED FEB 2 2 2021





City of Waxahachie, Texas Notice of Public Hearing Case Number: <u>ZDC-6-2021</u>

PROPERTY OWNER 202 HITT ST WAXAHACHIE, TX 75165

The Waxahachie Planning & Zoning Commission will hold a Public Hearing on Tuesday, February 23, 2021 at 7:00 p.m. and the Waxahachie City Council will hold a Public Hearing on Monday, March 1, 2021 at 7:00 p.m. in the Council Chamber at the Waxahachie City Hall, 401 South Rogers Street, Waxahachie, Texas to consider the following:

 Request by Michael Head, Kosmos Solar, for a Specific Use Permit for Rooftop Solar Panel System use within a Single Family-2 zoning district, located at 203 Shetland Court (Property ID 267630) – Owner: MATTHEW J & NICHOLE L CANUTE (ZDC-6-2021)

You received this notice because your property is within the area of notification as required by law. As an interested party you are welcome to make your views known by attending the hearings. If you cannot attend the hearings, you may express your views by filling in and returning the bottom portion of this notice. Please contact the Planning Department at (469) 309-4290 or via email: <u>Planning@Waxahachie.com</u> for additional information on this request.

Case Number: ZDC-6-2021

City Reference: 267613

Your response to this notification is optional. If you choose to respond, please return this form by 5:00 P.M. on *Tuesday, February 16, 2021* to ensure inclusion in the Agenda Packet. Forms can be e-mailed to <u>Planning@Waxahachic.com</u> or you may drop off/mail your form to City of Waxahachic, Attention: Planning, 401 South Rogers Street, Waxahachie, TX 75165.

SUPPORT

OPPOSE

Comments: INE RECENTLY INSTALLED SOLAM OURSELVES SO WE AND LOTIGNED TO SEE OUR

NEIGHpons Following Suft. USANETZER0205D Signature 02/ Date

nted Name and Title

It is a crime to knowingly submit a false zoning reply form. (Texas Penal Code 37.10)

RECEIVED FEB 0 8 2021



City of Waxahachie, Texas Notice of Public Hearing Case Number: <u>ZDC-6-2021</u>

MORLOCK CASSANDRA M & DANIEL H AGUILAR 201 SHETLAND CT WAXAHACHIE, TX 75165

The Waxahachie Planning & Zoning Commission will hold a Public Hearing on Tuesday, February 23, 2021 at 7:00 p.m. and the Waxahachie City Council will hold a Public Hearing on Monday, March 1, 2021 at 7:00 p.m. in the Council Chamber at the Waxahachie City Hall, 401 South Rogers Street, Waxahachie, Texas to consider the following:

 Request by Michael Head, Kosmos Solar, for a Specific Use Permit for Rooftop Solar Panel System use within a Single Family-2 zoning district, located at 203 Shetland Court (Property ID 267630) – Owner: MATTHEW J & NICHOLE L CANUTE (ZDC-6-2021)

You received this notice because your property is within the area of notification as required by law. As an interested party you are welcome to make your views known by attending the hearings. If you cannot attend the hearings, you may express your views by filling in and returning the bottom portion of this notice. Please contact the Planning Department at (469) 309-4290 or via email: Planning@Waxahachie.com for additional information on this request.

Case Number: ZDC-6-2021

City Reference: 267631

Your response to this notification is optional. If you choose to respond, please return this form by 5:00 P.M. on *Tuesday, February 16, 2021* to ensure inclusion in the Agenda Packet. Forms can be e-mailed to <u>Planning@Waxahachie.com</u> or you may drop off/mail your form to City of Waxahachie, Attention: Planning, 401 South Rogers Street, Waxahachie, TX 75165.

Comments:	SUPPORT	OPPOSE	
Canson Signature	dra Marlock	<u>215/2021</u> Date	
		- Owner 201 Shetland (Address Waxahae	2+. nre, 7 x 75765

It is a crime to knowingly submit a false zoning reply form. (Texas Penal Code 37.10)

If you are not the addressee at the top of this form, but would like to submit a response, please contact the City for a blank form.

ORDINANCE NO.

AN ORDINANCE AUTHORIZING A SPECIFIC USE PERMIT (SUP) TO PERMIT THE INSTALLATION OF SOLAR PANELS FACING THE FRONT RIGHT-OF-WAY WITHIN A SINGLE FAMILY-2 (SF-2) ZONING DISTRICT, LOCATED AT 203 SHETLAND COURT, BEING PROPERTY ID 267630, IN THE CITY OF WAXAHACHIE, ELLIS COUNTY, TEXAS, BEING LOT 22, BLOCK X IN THE MUSTANG CREEK PHASE 4 SUBDIVISION, AND ORDERING THE CHANGING OF THE ZONING MAP THEREOF IN ACCORDANCE WITH SAID CHANGE.

BE IT ORDAINED BY THE CITY COUNCIL OF THE CITY OF WAXAHACHIE, TEXAS:

WHEREAS, the City Council of the City of Waxahachie having heretofore adopted a zoning ordinance and map showing the classification of the various property located within the city limits of said City; and

WHEREAS, the described property is classified in said ordinance and any amendments thereto as SF-2; and

WHEREAS, a proper application for an SUP has been made in accordance with the zoning ordinances in the City of Waxahachie and said application has been assigned case number ZDC-6-2021. Said application having been referred to the Planning and Zoning (P&Z) Commission was recommended by the P&Z Commission for denial and the issuance thereof; and

WHEREAS, proper notification has been published for the time and in the manner as prescribed by the city ordinance of the City of Waxahachie for a public hearing thereon; and,

WHEREAS, a proper hearing was held as required by law and the Council having heard all arguments for and against said SUP;

NOW, THEREFORE, this property is rezoned from SF-2 to SF-2, with an SUP in order to permit the installation of solar panels facing the front right-of-way use on the following property: Lot 22, Block X in the Mustang Creek Phase 4 subdivision, which is shown on Exhibit A, in accordance with the Site Layout Plan attached as Exhibit B.

An emergency is declared to exist in that needed and approved improvements will be unnecessarily delayed if this ordinance is not effective upon passage and this ordinance is to be effective upon passage.

The zoning map of the City of Waxahachie is hereby authorized and directed to be demarked in accordance therewith.

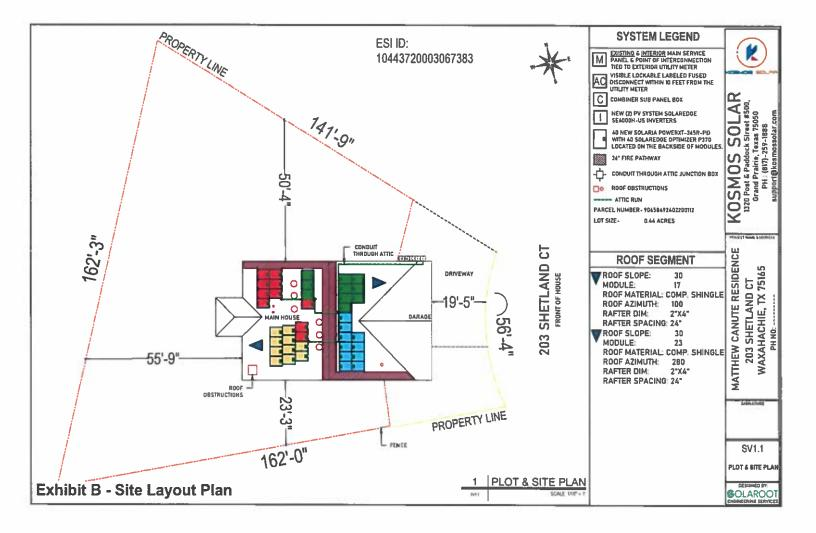
PASSED, APPROVED AND ADOPTED on this 1st day of March, 2021.

MAYOR

ATTEST:

City Secretary





(9)

(10+11)



Memorandum

To: Honorable Mayor and City Council From: Shon Brooks, Director of Planning Thru: Michael Scott, City Manager Date: February 24, 2021 Re: ZDC-186-2021 – KSAM (Multi Use)

At the Planning and Zoning meeting, held February 23, 2021, the Planning and Zoning Commission voted 5-0 to continue case number ZDC-186-2021 to the March 9, 2021 Planning and Zoning meeting agenda and the March 15, 2021 City Council meeting agenda.

(12+13)



Memorandum

To: Honorable Mayor and City Council From: Shon Brooks, Director of Planning Thru: Michael Scott, City Manager Date: February 24, 2021 Re: ZDC-07-2021 – Emory Lakes

At the Planning and Zoning meeting, held February 23, 2021, the Planning and Zoning Commission voted 5-0 to continue case number ZDC-07-2021 to the March 23, 2021 Planning and Zoning meeting agenda and the April 5, 2021 City Council meeting agenda.

(14+15)



Memorandum

To: Honorable Mayor and City Council

From: Warren Ketteman, Economic pegelopment Director

Thru: Michael Scott, City Manager

Date: March 1, 2021

Re: Consideration of a Resolution Amending the Guidelines and Criteria (Policy) for Governing Economic Development Incentives

Item Description: Consideration of a resolution amending the guidelines and criteria (policy) for governing economic development incentives. Texas State Code requires that local governments review and renew their guidelines and criteria for governing Economic Development Incentives every two years.

Recommendation: The Economic Development Commission and City staff recommend approval.

Item Summary: City staff has reviewed the City's existing Policy on Economic Development Incentives and have determined that a number of amendments need to be made. Staff presented the proposed changes to the Economic Development Commission on Tuesday, February 9, 2021. The Commission approved staff's recommended changes along with some additional ones introduced by the Commission members during the meeting.

In general, the amendments to the policy include removing verbiage referencing other taxing entities within Ellis County, amendment of a definition, removal of references to specific City staff, changes to



language to allow for more cohesive procedures and better understanding, and better reflect a new state law.

Proposed amendments to the incentives policy are listed below:

- 1. In Section I, removing the verbiage "... or any other taxing entity..."
- 2. In Section II, amending the definition of "Permanent Employee" to include verbiage for health benefits and wage thresholds. Also changing "full time" to "permanent" in Section III to properly reflect the definition for employees.
- 3. In Section III(A), amending the verbiage to better clarify the employment requirements new and existing companies.
- 4. In Section III(D), including "strategic" with "comprehensive" in reference to an applicant's use being consistent with the City's plans.
- 5. In Section IV, paragraph #2, including "Any incentives allowable by state and federal laws may be considered." to allow for consideration of new state and federal programs that are now available and may become available in the future.
- 6. In Section IV(A), changing the word "shall" to "may" to allow for more flexibility.
- 7. In Section V, paragraph *2, removing "as required by the City Manager".
- 8. In Section V, removing item #E which pertains to Ellis County.
- 9. In Section V, paragraph #4, removing "City Manager" references. Also the inclusion of the "Economic Development Commission" for receipt of an application.
- 10. In Section V, paragraph #7, changing a portion of the verbiage from paragraph form to a bulleted list.
- 11. In Section V, paragraph #8, adding language to reflect the changes in State Law, specifically Chapter 2270 of the Texas Government Code which requires a company that is under contract or agreement with a local government to agree not to boycott Israel.



- 12. In Section V, adding a paragraph to provide instruction to applicants of the proper filing of the annual "Application for Property Tax Abatement Exemption" paperwork.
- 13. In Section VI, changing "at reasonable times" to "during regular business hours" to provide clarity and to be consistent with the language in the Tax Abatement Agreement template.
- 14. In Section VII, changing "two-thirds (2/3rds)" to "a majority" in the second sentence.
- 15. In Section VIII, adding "or amended" to the sentence discussing voting requirements.

Fiscal Impact: There will be no impact to the approved budget.

(15)

RESOLUTION NO.

RESOLUTION OF THE CITY COUNCIL OF THE CITY OF WAXAHACHIE, TEXAS, ADOPTING A COMPREHENSIVE POLICY OF GUIDELINES AND CRITERIA FOR GOVERNING ECONOMIC DEVELOPMENT INCENTIVES, INCLUDING TAX ABATEMENT AGREEMENTS, WITHIN THE CITY OF WAXAHACHIE AND ITS EXTRATERRITORIAL JURISDICTION.

WHEREAS, the City Council desires to promote economic development within Waxahachie; and

WHEREAS, the provision of certain economic development incentives may encourage prospective businesses and companies to locate in Waxahachie or existing businesses and companies to expand; and

WHEREAS, the establishment of specific guidelines, criteria, and procedures are necessary to insure that tax abatement incentives are given and administered effectively; and

WHEREAS, a Public Hearing was held regarding the amendments, adoption and reauthorization of the policy and to give the public the opportunity to be heard; and

WHEREAS, the adoption of guidelines and criteria are required by State law before an area may be established as a reinvestment zone;

NOW THEREFORE, BE IT RESOLVED BY THE CITY COUNCIL OF THE CITY OF WAXAHACHIE, TEXAS:

Section 1. That the City of Waxahachie hereby establishes certain guidelines and criteria governing economic development incentives, including tax abatement agreements, within the City of Waxahachie and its extraterritorial jurisdiction attached as "Exhibit A", and such guidelines and criteria shall expressly govern all subsequent tax abatement agreements.

Section 2. That an ECONOMIC DEVELOPMENT COMMISSION has been established by ordinance of the City of Waxahachie and charged with the duty of reviewing all applications for tax abatement, making recommendations to the City Council, concerning such applications, and initiating amendments to these guidelines and criteria.

Section 3. That such guidelines and criteria shall be effective for two (2) years from March 1, 2021 and may only be amended or repealed by a three-fourths vote of the City Council.

PASSED AND APPROVED this 1st day of March, 2021.

MAYOR

ATTEST:

CITY SECRETARY

CITY OF WAXAHACHIE, TEXAS POLICY ON ECONOMIC DEVELOPMENT INCENTIVES

I. PURPOSE AND OBJECTIVE

The City of Waxahachie is committed to the promotion of quality development in all parts of the city; and to an ongoing improvement in the quality of life for its citizens. Insofar as these objectives are generally served by the enhancement and expansion of the local economy, the City of Waxahachie will, on a case-by-case basis, give consideration to providing incentives as a stimulation for economic development in Waxahachie. It is the policy of the City of Waxahachie that said consideration will be provided in accordance with the procedures and criteria outlined in this document. However, nothing herein shall imply or suggest that the City of Waxahachie is under obligation to provide any incentive to any applicant. All applicants shall be considered on a case-by-case basis.

II. <u>DEFINITIONS</u>

- A. <u>Agreement</u> means a contractual agreement between a property owner, a lessee (if applicable) and the City of Waxahachie for the purposes of tax abatement.
- B. <u>Applicant</u> means one or more owners and, where applicable, issees of property who request tax abatement in accordance with these guidelines. For example, when real property for which abatement is requested is to be leased to a lessee who will be employing persons at the property, both the owner and the lessee are collectively the applicant.
- C. <u>Eligible Property</u> means all property eligible for tax abatement under the Property Redevelopment and Tax Abatement Act, including real property located within a Reinvestment and/or Enterprise Zone and tangible personal property which is located within a Reinvestment Zone and/or Enterprise Zone after the effective date of a tax abatement agreement.
- D. <u>Permanent Employee</u> means an employee who is employed by the applicant to work at least 1,820 or more hours per year with a company provided health benefit plan and paid wages in excess of Ellis County's median wage. The health benefit plan for the employee must be at a reasonable rate and must allow the employee access to the plan for their dependents. The Ellis County median wage will be determined by the most recent release of the American Community Survey available at the time of submission of the Application for Incentives.
- E. <u>Property Redevelopment and Tax Abatement Act</u> means such act as codified as Chapter 312 of V.T.C.A., Tax Code.
- F. <u>Reinvestment Zone</u> means an area designated in accordance with the Property Redevelopment and Tax Abatement Act by the City of Waxahachie.

III. CRITERIA FOR ECONOMIC DEVELOPMENT INCENTIVES

The following minimum criteria may be used for consideration of any tax abatement incentives:

- A. For new development, the project must add and retain at least ten (10) permanent employees. For existing companies, the development, redevelopment or expansion must employ at least 10 permanent employees as a result of the proposed development. If the project involves leased facilities, then either the owner or lessee must meet the job commitment; and
- B. An investment of at least \$2,000,000.00 in new property improvements as assessed on property tax roll is required, and the economic life of the facility or improvements must exceed the abatement period; and
- C. The project meets all relevant zoning requirements.

In addition to the minimum requirements stated above, the following subjective criteria shall be considered prior to granting any economic development incentive:

- D. Is the project consistent with the comprehensive and strategic plans of the City of Waxahachie?
- E. What types and cost of public improvements and services (water and sewer main extension, streets and alleys, etc.) will be required of the City? What types and values of public improvements, if any, will be made by the applicant? How will this project affect the Waxahachie Independent School District and Ellis County?
- F. Notwithstanding any other provision of this policy document, the exemption of real and tangible personal property can be considered for tax abatement only to the extent that its new value exceeds the value for the year in which the agreement is executed. As an example, if existing real property is valued at \$2 million and the personal property is valued at \$3 million, then all improvements (excepting inventory and supplies) over \$5 million could be considered for tax abatement purposes.

IV. <u>TYPES OF INCENTIVES</u>

It is the intent of the City of Waxahachie to customize the offering of economic development incentives on a case-by-case basis. This individualized design of a total incentive package is intended to allow maximum flexibility in addressing the unique concerns of each applicant while enabling the City to better respond to the changing needs of the community. Any incentives allowable by state and federal law may be considered.

The criteria outlined in Section III above will be used to determine whether it is in the best interest of the City of Waxahachie to provide any economic development incentives to a particular applicant. The degree to which the specified project furthers the goals and objectives of the City of Waxahachie and the relative impact of the specified project will be used to determine the total value of the incentives provided. As a general rule, no tax abatement will be provided to any applicant in an amount exceeding the value of the following:

- A. Where the increased value of the eligible improvements exceeds \$2,000,000 over the value in the year in which the agreement is executed, the amount of the tax abatement may not exceed sixty percent (60%) of the taxes assessed and such abatement may not exceed a term of seven (7) years.
- B. Where the increased value of the eligible "new business" improvements exceed \$50,000,000 over the value in the year in which the agreement is executed, the amount of the tax abatement may be 100% of the taxes assessed for said eligible improvements for a maximum of two years to allow for construction in progress. To receive a maximum two year, 100% abatement, construction must extend through January 1st of two consecutive years. Tax abatements granted during construction in progress are in addition to any long-term abatements granted.

V. APPLICATION PROCEDURES

Any person, partnership, organization, corporation, or other entity desiring that the City of Waxahachie consider providing tax abatement incentives to encourage location or expanded operations within the city limits or the extraterritorial jurisdiction of Waxahachie shall be required to comply with the following application procedures. However, nothing within these guidelines shall imply or suggest that the City is under any obligation to provide any incentive to any applicant.

Applicant shall file an application form, which shall include at least the following information:

- A. A plat showing the precise location of the property and present zoning, all roadways within 300 feet of the site, and all existing zoning and land uses within 300 feet of the site.
- B. If the property is described by metes and bounds, a complete legal description shall be provided.
- C. A brief description of the proposed improvements or expansion and its projected costs; the type of business operation proposed; the number and type of jobs created, including information pertaining to anticipated job transfers, the projected date of operation; and the type and value of any economic development incentives requested. Applicant must address issues in Section II (Criteria) of the Policy Statement in letter format.
- D. The applicant shall provide any other information about the proposed project as may be required by the City.

An application must be on file with the City of Waxahachie and approved by the Waxahachie Economic Development Commission prior to any construction, equipment purchase, or land purchase, for said property to be considered for tax abatement purposes.

Once the application has been received, the information submitted will be reviewed for completeness and accuracy. The application will then be distributed to the appropriate departments for internal review and comments. Following staff review, copies of the complete application package and staff comments will be provided to the Economic Development Commission and subsequently to City Council. The Economic Development Commission will meet to discuss the proposal at a work session prior to making a formal recommendation to the City Council.

At a subsequent regular City Council meeting, the application for any economic development incentive may be considered. If any incentives include tax abatement, then certain public notice and hearings are required as mandated by State law under the Property Redevelopment and Tax Abatement Act and must be followed for the designation of a reinvestment zone and execution of a tax abatement agreement. Prior to final approval, all legal documents to effect such reinvestment zone(s) and tax abatement agreements shall be drafted and approved by the City Attorney.

Should the City Council determine that it is in the best interest of the City of Waxahachie to provide tax abatement incentives to a particular applicant, a resolution shall be adopted declaring that under the guidelines and criteria established herein, the application is eligible for tax abatement incentives and that the Mayor is authorized to execute a contract with the application enumerating the type of incentives and governing the conditions applicable to them. Any agreement so adopted must include at least the following specific items.

- A. Description of the type of incentive to be provided and its duration.
- B. Legal description of the property to be designated as a reinvestment zone.
- C. Detailed information regarding the type, number, location, and costs of planned improvements.
- D. A statement that actual construction of improvements will begin no more than twelve (12) months

from the date tax abatement is approved. In the event of non-compliance with this provision, the application shall be null and void with the right to reapply.

- E. A statement granting the access to and inspection of the property and proposed improvements by City inspectors and officials to ensure that the improvements or repairs are made according to specifications and conditions of the agreements.
- F. A statement limiting the uses of the property consistent with the general purpose of encouraging development or redevelopment of the zone during the period that property tax exemptions are in effect; and
- G. A statement providing for the recapturing of property tax revenue lost as a result of the agreement if the owner of the property fails to make the improvements or repairs as provided by the agreement.

The agreement will provide for the recapture of all or a portion of property tax revenue lost as a result of the agreement:

- A. If the owner of the property fails to create all or a portion of the number of new jobs provided by the agreement; or
- B. If the appraised value of the property subject to the agreement does not attain a value specified in the agreement; or
- C. If the owner fails to meet any other performance criteria provided by the agreement, and payment of a penalty or interest, or both, on that recaptured property tax revenue.

If a leased facility is granted tax abatement, the agreement shall be executed with the City, the lessor, and the lessee.

In accordance with Chapter 2270 of the Texas Government Code (as amended by Tex. H.B. 793, 86th Leg., R.S. (2019)), the agreement must also contain a written verification from the company that it: (1) does not boycott Israel; and (2) will not boycott Israel during the term of the agreement. Chapter 2270 of the Texas Government Code does not apply to a (1) a company that is a sole proprietorship; (2) a company that has fewer than ten (10) full-time employees; or (3) the agreement has a value of less than One Hundred Thousand Dollars (\$100,000.00). Unless the OWNER is not subject to Chapter 2270 for the reasons stated herein, the signatory executing the Agreement on behalf of the OWNER must verify that the OWNER does not boycott Israel and will not boycott Israel during the term of the agreement.

In addition, Section 2264.051 of the Texas Government Code requires the City to provide within the tax abatement application a statement certifying that the business, or a branch, division, or department of the business, does not and will not knowingly employ an undocumented worker. Further, the tax abatement agreement will contain a provision specifying the rate and terms of the payment of interest should the business be convicted of knowingly employing an undocumented worker, in violation of 8 U.S.C. Section 1324a(f).

Once the tax abatement agreement has been established, the property owner must file an "Application for Property Tax Abatement Exemption" form with the Ellis Appraisal District. This form, Form 50-116, is provided by the Texas Comptroller of Public Accounts and can be obtained via their website at <u>www.comptroller.texas.gov</u>.

VI. COMPLIANCE AUDITS, REVIEWS AND INSPECTIONS

The City shall have the right to conduct reviews, audits and inspections to evaluate the applicant's performance

and compliance with the terms of the tax abatement agreement after the abatement is granted. The City shall also have the right to conduct review, audits and inspections during the application process to verify information in the application and assess project feasibility and benefit. The applicant must agree to provide to the City requested information promptly after request by the City for purposes of these reviews and audits, and agree to give the City the right to inspect the applicant's operations during regular business hours.

VII. AMENDMENTS TO THESE GUIDELINES AND CRITERIA

The guidelines and criteria adopted herein shall not be amended except by three-fourth (3/4ths) vote of the City Council. Amendments to these guidelines and criteria must be initiated by resolution and approved by a majority of the voting members of the Economic Development Commission and thereafter submitted to the City Council.

VIII.EFFECTIVE DATE

These guidelines and criteria adopted herein shall be effective for two (2) years from March 1, 2021 unless otherwise repealed in their entirety or amended by three-fourth (3/4ths) vote of the City Council.

PASSED and APPROVED this 1st day of March, 2021.

ATTEST:

MAYOR

CITY SECRETARY



Memorandum

To: Honorable Mayor and City Council From: Ricky Boyd, Fire Chief Thru: Michael Scott, City Manager Date: February 24, 2021 Re: Resolution for Grant Application

In the 5-Year Operating Plan, Waxahachie Fire-Rescue requested the addition of three (3) new firefighter positions to be added to our staffing levels for four (4) consecutive fiscal years (FY19, 20, 21, and 22). These 12 new positions are needed to staff the anticipated Engine 4 at Fire Station 4 (which is currently scheduled to open in FY23 according to the 5-Year CIP). By following this phase-in plan, we will have a better trained and experienced pool of personnel to staff the new station when it opens versus hiring them all in a short period of time.

The Assistance to Firefighters Grant (AFG) Program offers several types of grants to fire departments designed to improve the services they provide. One such grant, the Staffing for Adequate Fire & Emergency Response (SAFER) Grant, provides matching funds for new firefighter positions. The Council approved the first six (6) new firefighter positions under this plan with assistance from the FY17 & FY18 SAFER Grants. The Council also approved the latest three (3) new firefighter positions in FY21 without the assistance of the FY19 SAFER Grant. As a result, we need to add three (3) additional firefighters in FY22 to finalize the staffing of Engine 4.

The FY17 & FY18 SAFER Grants we received provide 75% of the eligible costs with a City match of 25% for the first and second years of the performance period and 35% of the eligible costs with a City match of 65% for the third year of the performance

period. However, the FY20 SAFER Grant provides 100% of the eligible costs for all three (3) years of the performance period.

If we are allowed to apply for and are subsequently awarded and accept the FY20 SAFER Grant for the three (3) remaining firefighter positions needed to staff Engine 4, the costs and reimbursements for fiscal years 22-24 are estimated to be as follows:

	FY22	FY23	FY24	Total
City Budget	\$292,246	\$292,214	\$302,602	\$887,062
SAFER Funds	\$255,714	\$255,714	\$255,714	\$767,142
City Net Cost	\$36,532	\$36,500	\$46,888	\$119,920

The application period for this grant is currently open and it closes on March 12th. Therefore, at this time, we respectfully request your approval to apply for the SAFER Grant so that we will have sufficient time to complete and submit the application. I want to stress the fact that this is only a request to submit an application for the grant. If awarded, the City may choose to accept <u>or decline</u> the grant. As such, this is not a request for a commitment of the City's cost share of the grant at this time.

In closing, I respectfully request approval of the accompanying resolution so that we may apply for the SAFER Grant.

in Rid

Ricky Boyd, Fire Chief

(0)

الالل) RESOLUTION NO.

A RESOLUTION OF THE CITY COUNCIL OF THE CITY OF WAXAHACHIE, TEXAS, APPROVING SUBMISSION OF GRANT APPLICATION TITLED "STAFFING FOR ADEQUATE FIRE & EMERGENCY RESPONSE" TO THE ASSISTANCE TO FIREFIGHTERS (AFG) GRANT PROGRAM

WHEREAS, The City of Waxahachie finds it in the best interest of the citizens of Waxahachie that Waxahachie Fire-Rescue improve services for fiscal year 2022 and beyond by adding three (3) new firefighter positions; and

WHEREAS, The City of Waxahachie agrees to fund its cost share if awarded and accepts the grant; and

WHEREAS, The City of Waxahachie agrees to adhere to all program guidelines if awarded and accepts the grant; and

WHEREAS, The City of Waxahachie agrees that in the event of loss or misuse of the AFG funds, City of Waxahachie assures that the funds will be returned to the AFG in full; and

WHEREAS, The City of Waxahachie designates the Chief of Waxahachie Fire-Rescue as the grantee's authorized official who as such is given the power to apply for, accept, reject, alter or terminate the grant on behalf of the applicant agency; and

NOW, THEREFORE, BE IT RESOLVED, that the City Council of the City of Waxahachie approves submission of the grant titled "Staffing for Adequate Fire & Emergency Response" to the Assistance to Firefighters Grant Program for the current open grant period.

APPROVED this 1st day of March, 2021.

MAYOR

ATTEST:

City Secretary



Memorandum

To: Honorable Mayor and City Council

From: Gumaro Martinez, Director of Parks & Recreation

Thru: Michael Scott, City Manager

Date: February 24, 2021

Re: Consider Amending Chapter 9, Section 9-3 and Adding Section 9-27 Establishing a Fee Schedule for Cemetery Plots and Related Cemetery Fees, and Establishing Columbarium Niche Prices and Approving Addition of Permanent Marker Rule

Item Description: Consider Amending Chapter 9, Section 9-3 and adding section 9-27 "Cemetery Fees" that will summarize the prices for burial plots, cremation plots, and related cemetery fees, and establish columbarium niche prices. Also, consider amending section 9-3 "Rules and regulations" and adding a rule regarding permanent markers to be provided by the City Cemetery for graves that do not have a headstone after two years of internment.

Recommendations: On February 4, 2021, the Cemetery Board reviewed and approved the changes to Chapter 9 – Cemeteries, including the schedule of fees. Both the Cemetery Board and City Staff recommend that City Council approve the proposed ordinance changes and schedule of fees.

Item Summary: The addition of the new cemetery pavilion and columbarium capital project triggered staff to review the current pricing structure of the burial plots and establish prices for the new columbarium niches. A review of the burial plot prices determined that the current price for burial plots were lower than some of the surrounding cemeteries in Ellis County. The funding for the long-term care of the City Cemetery is strictly derived from the sale of cemetery plots. It is prudent that the prices of the cemetery plots, whether land or columbarium niches, be analyzed on a periodic basis to ensure the Cemetery Fund has an adequate balance to facilitate the proper long-term care and maintenance, as well as any general improvements as approved by Council. Additionally, the new proposed fees for burial plots will establish a non-resident surcharge. Non-residents will incur an additional \$500 fee

for land plots bought in the City Cemetery. Exceptions to non-resident fees will be evaluated on a case by case basis and approved at the discretion of the department director. The new fee structure was presented and approved by the Cemetery Board on February 4, 2021. The following fee table shows the original and revised or new cemetery fees:

Original Cemetery Fees	Revised or New Cemetery Fees		
Older Section (OC) Plots - \$1,700	Older Section (OC) Plots - \$2,000		
	resident / \$2,500 non-resident		
Newer Section Plots - \$1,400	Newer Section Plots - \$1,700 resident /		
	\$2,200 non-resident		
Cremation Plots - \$500	Cremation Plots - \$500		
Baby Land Plots - \$500	Baby Land Plots - \$500		
Family Plots - \$14,500	Family Plots - \$14,500		
Grave Inspection Fee - \$25	Grave Inspection Fee - \$25		
Cemetery Removal Charge - \$50	Cemetery Removal Charge - \$50		
Columbarium Niches – NEW	Columbarium Niches –		
	Top Row \$1,600		
	Middle Rows \$1,800		
	Bottom Row \$1,400		
Columbarium Cover Plate Engraving	Columbarium Cover Plate Engraving		
Fee – NEW	Fee – \$250/engraving		

Additionally, the Cemetery Board approved on February 4, 2021, the placement of an affordable permanent flat grave marker after two years of internment for those graves that do not have a grave marker. The cost of the permanent marker will be funded through the available cemetery funds. The cost of the permanent marker is estimated to be \$250 per marker. It is anticipated that approximately 5% - 10% of interments after two years may need a permanent flat grave marker.

Fiscal Impact: The estimated additional revenue generated from the cemetery fee increase is approximately \$360,000 based on the remaining available plots and niches . The fiscal impact of the revenues collected is anticipated to provide an adequate fund balance to supplement Cemetery Fund expenses.



AN ORDINANCE OF THE CITY OF WAXAHACHIE

ORDINANCE NO.

AN ORDINANCE OF THE CITY OF WAXAHACHIE, TEXAS, AUTHORIZING AMENDMENTS TO CHAPTER 9, "CEMETERIES", BY AMENDING SECTION 9-3 THROUGH 9-26, AND ADDING SECTION 9-27, "CEMETERY FEES"; AUTHORIZING THE CITY CEMETERY TO SET A PERMANENT FLAT MARKER ON UNMARKED GRAVES; ESTABLISHING A SCHEDULE OF FEES FOR THE CITY CEMETERY; AND PROVIDING AN EFFECTIVE DATE.

WHEREAS, the City of Waxahachie, Texas is a Home-Rule Municipality located in Ellis County created in accordance with provisions of the Texas Local Government Code and operating pursuant to the legislation of the State of Texas ("City"); and

WHEREAS, the of the City of Waxahachie City Council ("City Council") has determined long-term care and maintenance is vital to the City Cemetery; and

WHEREAS, the City operates a cemetery and the proper tracking and record of interments necessitate grave markers for unmarked graves; and

WHEREAS, the City Council has determined the regulations concerning the cemetery fees assessed throughout Waxahachie; and

WHEREAS, the City Council has considered the provisions contained herein, and determined that the fees and regulations set forth will serve the public purpose and fit public needs providing adequate care and maintenance of the City cemetery; and

NOW THEREFORE BE IT ORDAINED BY THE CITY COUNCIL OF WAXAHACHIE, TEXAS, THAT:

SECTION 1. That Chapter 9 "Cemeteries", be amended by amending Section 9-3 and adding Article V. – Cemetery Fees, Section 9-27 "Cemetery Fees" which reads as follows:

Sec. 9-3. - Rules and regulations—Generally.

The following rules shall apply in all of the Waxahachie City Cemetery:

- (a) No planting shall be allowed on any new plots sold or used in any part of the cemetery, except for grass.
- (b) Every casket in any grave used in the future may be enclosed in a permanent type of box of concrete or equal material.
- (c) No flower containers may be placed anywhere in the cemetery except on markers or monuments or on the concrete monument supports. This requirement is not to be in effect while funeral services are being held for a burial on a particular tract.

(d) The cemetery is open to the public only during daylight hours, and is closed after sunset.

17

- (e) Funeral homes shall be responsible for the opening and closing of graves, and shall be responsible for leveling of graves and cleanup of the site after each funeral service. In the event that a contractor does not level a grave site within a reasonable time after the service, the city may prohibit the opening or closing of any other graves in the cemetery by said contractor until said grave is leveled. An inspection fee based on fee chart below, or such fee as is set by the city council, shall be paid to the City of Waxahachie before each grave is opened, said fee to pay for inspection of the site for removal of excess rock and debris and for cleanup, and to help defray any expense the city may incur in following up on said matters. The city may require completion of any suitable forms for grave openings.
- (f) Funeral homes shall be responsible for any damage to monuments, trees, etc., in the cemetery caused by their operations or that of their contractors for opening and closing graves or other subcontractors, and shall carry insurance against said damage.
- (g) The City of Waxahachie reserves the right to compel all persons coming into the cemetery to obey all rules and regulations. The rules and regulations may be changed without notice to any owner by the city council of the City of Waxahachie, Texas.
- (h) The city shall take reasonable precautions to protect the property rights of owners within the cemetery from loss or damage; but it disclaims all responsibility for loss or damage caused by the elements, an act of God, common enemy, thieves, vandals, strikers, malicious mischief makers, explosions, unavoidable accidents, invasion, insurrection, riots, or an order of any military or civil authority, whether the damage be direct or collateral, other than herein provided.
- (i) Persons within the cemetery grounds shall use only the avenues, walkways and roads.
- (j) The right to enlarge, reduce, replat or change the boundaries or grading of the cemetery; the right to lay, maintain, operate, or change pipe lines of gutters is expressly reserved. The City of Waxahachie reserves to itself, and those lawfully entitled thereto, a perpetual right of ingress and egress over lots for the purposes of passage to and from other lots.
- (k) The sale or transfer of any cemetery lot by any owner or purchaser, shall not be binding upon the cemetery unless same shall first be duly approved in writing by the properly authorized officer of the City of Waxahachie. This procedure is required in order that the cemetery may at all times have a complete and accurate record of all owners and purchasers.
- (l) The subdivision of interment rights is not allowed without the consent of the cemetery and no one shall be buried in any lot not having an interest therein, except by written consent of all parties interested in such lot and of the City of Waxahachie.
- (m) All work on the lots will be done by the employees of the City of Waxahachie under the direction of the City of Waxahachie, except when permission is otherwise granted by said City of Waxahachie. All grading, landscape work, and improvements of any kind, and all care of lots, shall be done, and all trees, shrubs and herbage of any kind shall be planted, trimmed, cut or removed, by the City of Waxahachie, or under its direct supervision.

- (n) No enclosure of any kind, such as a fence, hedge, or ditch, shall be permitted around any grave or lot other than that already existing at the date of passage of the section.
- (o) If any tree, shrub or plant standing upon any lot, by means of its roots, branches, or otherwise, be or becomes detrimental to adjacent lots or avenues, or if for any other reason its removal is deemed necessary, the City of Waxahachie shall have the right to remove such tree, shrub, or plant, or any part thereof, or otherwise correct the condition existing as in its judgment seems best.
- (p) No person shall pluck or remove any plant or flower, either wild or cultivated, from any part of the cemetery other than from their own family lots.
- (q) For the protection of all lot owners, it is required that persons other than lot owners or their families, erecting, cleaning, or repairing memorials, curbing, watering systems, etc., obtain a permit, and any person in doing such work must comply with the standards and codes as defined by the Building and Community Services Departments and pay any related fees.
- (r) The cemetery will require all monument dealers or monument builders placing a memorial, mausoleum, or tombs in the cemetery to work under the direct supervision of the City of Waxahachie.
- (s) Should any monument, mausoleum or tomb become unsightly, dilapidated, or a menace to visitors, the cemetery shall have the right at the expense of the lot owner either to correct the condition or to remove the same.
- (t) Graves must be located by the family or its representatives and authorization signed by the lot owner or legal representative of the lot owner, at the cemetery office. This gives the cemetery legal right to open the grave space selected by the family on their lot.
- (u) When removal is to be made from a single grave to another grave, the formerly occupied single grave space and all rights therein shall revert to the cemetery. The removal of said bodies shall be done in strict compliance with all state requirements regulating same. Arrangements for the removal of a body must be made by someone other than the cemetery. The cemetery removal charge shall be based on fee chart below, and payable in advance. Application for removal permit must be signed by the next of kin, properly notarized prior to removal.
- (v) The following general regulations shall be enforced in the cemetery:
 - (1) No wooden or cast-iron bench or chair, or any wooden or wire trellis shall be permitted to be brought upon the grounds.
 - (2) The city has authority to enter upon any lot and to remove any objectionable thing or any erection that may have been placed there contrary to the regulations of said city council, and they may remove any dead or damaged tree, shrub or vine.
 - (3) No person shall be permitted to enter or leave the cemetery except by the public gates.
 - (4) Speed of over fifteen (15) miles per hour will not be permitted, and no person shall either ride or drive upon the lawns.

(5) All persons are forbidden to hunt, or to fish, or to feed or disturb the fish, fowls, or other animals about the cemetery.

(1)

- (6) All persons are strictly forbidden to break, or injure any tree or shrub, or mar any landmark, marker, or memorial, or in any way deface the grounds of the cemetery.
- (7) No money shall be paid the attendants at the entrance or on the grounds. The entire time of the persons regularly employed on the grounds belongs to the cemetery. Visitors and owners must not otherwise engage them. All orders, inquiries and complaints must be left at the office of the city secretary of the City of Waxahachie.
- (8) All persons are reminded that the grounds are sacredly devoted to the burial of the dead and that the provisions and penalties of the law, as provided by statute, will be strictly enforced in all cases of wanton injury, disturbance, and disregard of the rules.
- (9) It is of the utmost importance that there should be a strict observance of all the properties due the place, whether embraced in the foregoing regulations or not, as no impropriety will be tolerated.
- (10) All well-disposed persons will confer a favor by informing the cemetery of any breach of property decorum that may come under their notice.
- (11) Touch nothing in the cemetery that does not belong to you. This is the only safe rule to adopt in visiting this cemetery.
- (12) No persons, other than an employee of the City of Waxahachie, shall be permitted to bring or carry firearms within the cemetery except a military guard of honor and then only when in the charge of an officer and during a military service.
- (13) All work and all planting of any kind of all lots and graves is strictly prohibited, except as provided by (a), (m) and (q) of this section. Cut flowers or artificial flowers may be used at any time.
- (14) The cemetery reserves the right to remove all flowers, potted plants, summer wreaths or baskets when they become withered, or for any other reason, and the caretakers are ordered to make such removals when in their judgment it is to the best interest of the cemetery.
- (15) Special cases may arise in which the literal enforcement of a rule may impose unnecessary hardship. The city, therefore, reserves the right, without notice, to make exceptions, suspensions, or modifications in any of the rules and regulations when, in its judgment, the same appear advisable and such temporary exceptions, suspensions, or modifications shall in no way be construed as affecting the general application of such.
- (w) Addition Eleven to the city cemetery, in addition to the rules and regulations above stated, shall be subject to the following rules and regulations, with Addition Eleven being subject to the rules above stated where they do not conflict with the special rules for Addition Eleven, and subject also to the following rules, which are to control in case of any conflict:
 - (1) All grave spaces are to be physically marked before opening for interment by the cemetery sextant.

- (2) Marker dimensions are to be no larger than twenty-eight (28) inches long by eighteen (18) inches wide by four (4) to six (6) inches thick.
- (3) All markers must be set with concrete footing and placed such that the top surface of the marker is flush with the surrounding lawn. All markers must be previously approved by the cemetery sextant and the installation must meet strict specifications to be established by the city engineer. The cemetery sextant must be established by the city engineer. The cemetery sextant must inspect the installation of all markers and has the power to refuse an installation if it does not meet city standards.
- (4) Only one (1) headstone and one (1) footstone is permitted per grave space and must be oriented and placed on the grave space in the manner specified on the plat of the Eleventh Addition of the section in which it is located. Any footstone markers are to be made of bronze or granite with top of the marker finished flat. Footstone markers dimensions are to be no larger than twenty-four (24) inches long and eighteen (18) inches wide by four (4) inches thick and the top surface thereof shall be flush with the surrounding lawn.
- (5) All grading, landscape work and improvements of any kind, and all care on lots shall be done solely by the City of Waxahachie employees. The ownership of right of interment in lots does not confer any right to do planting on those lots.
- (6) No cross-curbing of lots or covering of lots with concrete or ornamental materials of any type will be permitted.
- (7) In order to properly maintain lawns, it is necessary that all grave decorations be limited to fresh cut-flowers, placed in approved sub-surface, permanent, cemetery vases. The following exceptions to this rule apply on special occasions only:

Placement of artificial flowers, wreaths, pot plants, and baskets are permitted only on Valentine's Day, Easter, Mother's Day, Father's Day and Memorial Day. Placement may be made during the week before and will be removed by the cemetery on the 8th day following the occasion, and disposed of.

Christmas wreaths and pot plants may be placed on graves any time after the Friday before Thanksgiving and will be removed by the cemetery on or after January 15th.

- (8) Due to the city's obligation to maintain the lawn throughout the grass growing season, digging holes in the ground or placing of rods or brackets to support topheavy pots and containers at places of interment is not permitted at any time of year since there is danger of bodily injury to employees using power equipment or possible damage to expensive maintenance equipment.
- (9) The cemetery reserves the right to reroute or remove roads in this addition without prior notice to lot holders.
- (x) All burial plots shall have a grave marker within two years of interment. After, such time, if the burial plot is without a grave marker, the City Cemetery reserves the right to place an affordable, flat permanent marker at the head of the grave. The marker may be removed by the family or set at the foot of the grave once the family's headstone is set.

(Ord. No. 1055, § 2, 8-28-72; Ord. No. 1443, 1-21-85; Ord. No. 1444, 1-21-85; Ord. No. 2339, 11-7-05; Ord. No. 2435, 10-1-07; Ord. No. 2512, 4-6-09)

Editor's note— Ord. No. 1055 being non-amendatory of the Code, §§ 2—4 thereof were added as §§ 9-3—9-5 at the editor's discretion.

Sec. 9-4. - Same—In sections dedicated after June 30, 1972, excluding Addition Twelve of the Waxahachie City Cemetery.

The following regulations shall apply only in sections of the cemetery platted and dedicated after June 30, 1972:

(a) No monuments shall be over thirty (30) inches in height, or twelve (12) inches thick. All monuments, headstones, etc., shall be placed within the forty-two-inch wide concrete foundation strip in such a manner that a six-inch wide border is retained around all monuments.

(Ord. No. 1055, § 3, 8-28-72; Ord. No. 2339, 11-7-05)

Note— See editor's note, § 9-3.

Sec. 9-5. - Deed restriction; excluding Addition Twelve of the Waxahachie City Cemetery. All deeds to cemetery lots in sections of the cemetery platted and dedicated after June 30, 1972, hereafter sold by the City of Waxahachie shall contain the following restrictions:

"This lot is conveyed subject to the restriction that no monument shall be placed on the lot which is over 30" in height, or over 12" thick, and that all monuments, headstones, etc., shall be placed within the 42" wide concrete foundation strip in such a manner that a 6" wide border is retained around all monuments. Title is conveyed subject to such other restrictions on the use of said lot as may be placed on lots in the City Cemetery by the City Council of the City of Waxahachie".

(Ord. No. 1055, § 4, 8-28-72; Ord. No. 2339, 11-7-05)

Note— See editor's note, § 9-3.

Secs. 9-6-9-17. - Reserved.

ARTICLE II. - CEMETERY BOARD

Sec. 9-18. - Created.

There is hereby created a cemetery board in and for the city.

(Ord. No. 1045, § 1, 4-10-72)

Sec. 9-19. - Composition.

The cemetery board shall be composed of five (5) or more members.

(Ord. No. 1045, § 1, 4-10-72; Ord. No. 1055, § 1, 8-28-72)

Sec. 9-20. - Appointment.

The members of the cemetery board shall be appointed by the city council by resolution entered in the minutes of the meeting at which such appointments are made.

(Ord. No. 1045, § 1, 4-10-72)

Sec. 9-21. - Terms.

The members of the cemetery board shall serve until their successors are appointed and take office.

(Ord. No. 1045, § 1, 4-10-72)

Sec. 9-22. - Function.

The purpose and duty of the cemetery board is to advise the city council on all matters concerning the city cemetery or any cemeteries owned or operated by the city in the future. Any matters relating to the cemetery shall be referred to the cemetery board for their consideration and recommendation before action is taken by the city council, but the recommendations of the board shall be advisory only.

(Ord. No. 1045, § 2, 4-10-72)

ARTICLE III. - ADDITION TWELVE

Sec. 9-22.5. - Rules generally.

Addition Twelve to the city cemetery, in addition to the rules and regulations previously listed in Article I, shall be subject to those rules where they do not conflict with the special rules for Addition Twelve which are as set out in this article.

(Ord. No. 2339, 11-7-05)

(11)

Sec. 9-23. - Blocks one and three.

No monument in blocks one and three shall be over seventy-two (72) inches in height or more than fourteen (14) inches wide (thick). All above grade monuments shall be placed on a twenty-inch wide foundation pad, excluding flush markers at grade level, which will require a pier support structure. These pads are to be placed at grade level (flush with the soil) under the monument. Granite pads will be a minimum of four (4) inches thick and concrete pads shall be a minimum of six (6) inches thick and reinforced. Pads of both types will have a six-inch diameter by twelve-inch deep pier at each corner (four (4) total). All monuments, headstones, etc., shall be placed in such a manner that a six-inch wide border is retained around each monument. Monuments which are larger than these specifications must be approved by the cemetery board. No double stacking of graves is allowed in Block One; stacking of graves is allowed in Section 3.

(Ord. No. 2339, 11-7-05; Ord. No. 2525, 5-18-09

Sec. 9-24. - Block 2 (Babyland).

- (a) All markers in Babyland will be upright and be made of granite. Marker dimensions are to be no larger than twenty-four (24) inches long by twenty (20) inches wide by ten (10) inches thick.
- (b) All markers in Babyland are to be placed on a concrete pad (similar to block three) and be placed in such a manner that there is a three-inch border provided by the footing for the marker.

(Ord. No. 2339, 11-7-05)

Sec. 9-25. - Cremation area.

Addition 12, Block Five of the Waxahachie City Cemetery is designated a cremation area. Cremation plots are three (3) feet by three (3) feet and the cost is based on fee chart below. Up to two cremations and two markers are allowed per plot. Any marker shall be flat, shall rise no more than six (6) inches above grade and shall measure no more than two (2) feet by two (2) feet if it is the only marker on the plot or one and one-half (1.5) feet if there are two (2) markers on the plot.

Baylor Hospital of Waxahachie is granted use of a portion of the cremation area, at the discretion of the cemetery board, for the internment of ashes from neonatal loss as described by Baylor. This area will be for all Waxahachie residents experiencing neonatal loss. Any and all landscaping, signage and amenities will need approval from the cemetery board before installation.

The cemetery board reserves the right to approve or deny any interment. Ashes of any Waxahachie resident may be spread over the surface of the soil in any common area of the cemetery that is not owned by any individual.

(Ord. No. 2512, 4-6-09)

ARTICLE IV. - FAMILY ESTATES

Sec. 9-26. - Family estates section.

- (a) The family estates section of the Waxahachie City Cemetery shall be established on that portion of the cemetery shown on the attached Exhibit "A" to Ordinance 2463.
- (b) Each individual family estate:
 - (i) Shall measure 20-foot by 20-foot;
 - (ii) May be set with corner posts, which shall be made of granite and be no wider than 12 inches and shall extend above the surface of the ground no more than 12 inches;
 - (iii) May have one central stone that may be placed upright and may extend above the surface of the ground by no more than six feet;
 - (iv) All other markers, which must be of stone, shall not extend above the surface of the ground;
 - (v) Shall have no landscaping other than turf.
- (c) Variances from the rules enumerated in subsection (b) above shall be only granted upon written approval of the cemetery board upon submission of a written desired alternate site plan for a family estate plot by an applicant.

(Ord. No. 2463, 5-5-08)

ARTICLE V. - CEMETERY FEES

Sec. 9-27. - Cemetery Fees.

(a) The cemetery fees section of the Waxahachie City Cemetery shall establish the fees for burial plots, columbarium niches, and any other cemetery related fee as based on the fee chart below.

PLOT, NICHE, OR RELATED FEES	AMOUNT	
OLDER SECTION (OC) PLOTS – RESIDENTS	\$2,000	
Older Section (OC) Plots – Non- residents	\$2,500	
NEW SECTION PLOTS – RESIDENT	\$1,700	
NEW SECTION PLOTS – NON-RESIDENT	\$2,200	
CREMATION PLOTS	\$500	
BABY LAND PLOTS	\$500	

FAMILY PLOTS	\$14,500		
GRAVE INSPECTION FEE	\$25		
CEMETERY REMOVAL CHARGE	\$50		
COLUMBARIUM NICHES – TOP ROW	\$1,600		
COLUMBARIUM NICHES – MIDDLE ROWS	\$1,800		
COLUMBARIUM NICHES – BOTTOM ROW	\$1,400		
COLUMBARIUM NICHE COVER PLATE Engraving Fee	\$250/engraving		

SECTION 2. That all provisions of the Ordinances of the City of Waxahachie, Texas, in conflict with the provisions of this ordinance be, and the same are hereby, repealed, and all other provisions of the Ordinances of the City not in conflict with the provisions of this ordinance shall remain in full force and effect.

SECTION 3. That should any word, sentence, paragraph, subdivision, clause, phrase or section of this ordinance, or of the Code of Ordinances, as amended hereby, be adjudged or held to be void or unconstitutional, the same shall not affect the validity of the remaining portions of said ordinance or the Code of Ordinances, as amended hereby, which shall remain in full force and effect.

SECTION 4. That this Ordinance shall take effect immediately from and after its passage and the publication of the caption, as the law and charter in such cases provide.

DULY PASSED by the City Council of the City of Waxahachie, Texas, this the 1st day of March, 2021.

CITY OF WAXAHACHIE, TEXAS

DAVID HILL, MAYOR

ATTEST:

LORI CARTWRIGHT, CITY SECRETARY

APPROVED AS TO FORM

ROBERT F. BROWN, CITY ATTORNEY





Memorandum

To: Honorable Mayor and City Council

From: Tommy Ludwig, Executive Director of Development Services

Thru: Michael Scott, City Manager

Date: February 24, 2021

Re: Howard Road WTP High Service Pump No. 5 – Capital Improvement Project

On Monday, March 1, 2021 an item authorizing professional services with Plummer Associates, Inc. for the Howard Road Water Treatment Plant High Service Pump No. 5 will appear before the City Council for consideration, in the amount of \$213,000.

The item will authorize engineering design, bid specification preparation, and construction support services. More particularly the design work will include a new pump and motor configuration similar to the existing pumps & motors and new electrical motor control center and appurtenances to provide for additional treated water pumping capacity into the water distribution system to meet current and future demands from the Howard Road Water Treatment Plant.

The project is in the City's current Capital Improvement Plan with funding to be from the City's Water Impact Fee funds. I am available at your convenience should you need additional information.

Tommy Ludwig