AGENDA

A regular meeting of the Mayor and City Council of the City of Waxahachie, Texas to be held in the Council Chamber at City Hall, 401 S. Rogers on *Tuesday, January 19, 2021 at 7:00 p.m.*

Council Members: David Hill, Mayor, Council Member Place 1

Mary Lou Shipley, Mayor Pro Tem Chuck Beatty, Council Member

Melissa Olson, Council Member Place 3 Doug Barnes, Council Member Place 2

- 1. Call to Order
- 2. Invocation
- 3. Pledge of Allegiance and Texas Pledge of Allegiance
- 4. **Public Comments:** Persons may address the City Council on any issues. This is the appropriate time for citizens to address the Council on any concern whether on this agenda or not. In accordance with the State of Texas Open Meetings Act, the Council may not comment or deliberate such statements during this period, except as authorized by Section 551.042, Texas Government Code.
- 5. Consent Agenda

All matters listed under Item 5, Consent Agenda, are considered to be routine by the City Council and will be enacted by one motion. There will not be separate discussion of these items. Approval of the Consent Agenda authorizes the Mayor/City Manager to execute all matters necessary to implement each item. Any item may be removed from the Consent Agenda for separate discussion and consideration by any member of the City Council.

- a. Minutes of the City Council meeting of January 4, 2021
- b. Minutes of the City Council briefing of January 4, 2021
- 6. *Letter of Commendation* presentation by Fire Chief
- 7. **Present** Proclamation proclaiming January 26, 2021 as "Bessie Coleman Day"
- 8. **Public Hearing** on a request by David Flores for a Specific Use Permit (SUP) for Garage Accessory Dwelling and Accessory Building (Residential), Greater than or Equal to 700 SF use within a Single-Family Residential-2 zoning district located at 616 Dunn Street (Property ID 173378) Owner: DAVID FLORES (ZDC-167-2020)
- 9. *Consider* proposed Ordinance approving ZDC-167-2020
- 10. **Public Hearing** on a request by Jesse Miller for a Specific Use Permit (SUP) for Accessory Building (Residential), Greater than or Equal to 700 SF use within a Single-Family Residential-2 zoning district located at 115 Country Drive (Property ID 173120) Owner: JESSE LEE MILLER (ZDC-173-2020)
- 11. *Consider* proposed Ordinance approving ZDC-173-2020

- 12. **Public Hearing** on a request by Paul Nelson for a Specific Use Permit (SUP) for Accessory Building (Residential), Greater than or Equal to 700 SF use within a Planned Development-23-Single-Family Residential-1 zoning district located at 409 Lakewood Drive (Property ID 174631) Owner: PAUL D & MELINDA A NELSON (ZDC-168-2020)
- 13. *Consider* proposed Ordinance approving ZDC-168-2020
- 14. *Consider* Development Agreement for ZDC-72-2020
- 15. *Continue Public Hearing* on a request by Carolyn J Haman for Voluntary Annexation on approximately 150.5+/- acres located NW of 2374 W Highway 287 Bypass (Property ID 185971 and 185886) Owner: CAROLYN J HAMAN (ANX-DNX-145-2020)
- 16. *Consider* proposed Ordinance approving ANX-DNX-145-2020
- 17. *Continue Public Hearing* on a request by Phillip Fisher, Macatee Engineering LLC, for a Zoning Change from a Future Development and General Retail zoning district to Planned Development-Mixed-Use Residential, located W of 2374 W Highway 287 Bypass (Property IDs 185971, 185972, 185886, 185978) Owner: CAROLYN J HAMAN (ZDC-72-2020)
- 18. *Consider* proposed Ordinance approving ZDC-72-2020
- 19. *Continue Public Hearing* on a request by Nicholas Balsamo, Kalterra Capital Partners, for a Zoning Change from a Multiple-Family Residential-2 zoning district to Planned Development-Multiple-Family Residential-2, located near the SW corner of Park Place Blvd at Garden Valley Pkwy (Property ID 275563) Owner: KALTERRA CAPITAL PARTNERS LLC (ZDC-159-2020)
- 20. *Consider* proposed Ordinance approving ZDC-159-2020
- 21. *Consider* Development Agreement for ZDC-159-2020
- 22. *Consider* award of a bid to Holland Right of Way, LLC for code enforcement abatement mowing and general site clean-up services
- 23. *Consider* proposed Ordinance ordering an election to be held for the purpose of electing At-Large Council Members Places 4 & 5, and providing for a contract for election services with Ellis County Elections Administration
- 24. Comments by Mayor, City Council, City Attorney and City Manager
- 25. Adjourn

The City Council reserves the right to go into Executive Session on any posted item. This meeting location is wheelchair-accessible. Parking for mobility-impaired persons is available. Any request for sign interpretive services must be made forty- eight hours ahead of the meeting. To make arrangements, call the City Secretary at 469-309-4005 or (TDD) 1-800-RELAY TX

(50)

City Council January 4, 2021

A regular meeting of the Mayor and City Council of the City of Waxahachie, Texas was held in the Council Chamber at City Hall, 401 S. Rogers on Monday, January 4, 2021 at 7:00 p.m.

Council Members: David Hill, Mayor, Council Member Place 1

Mary Lou Shipley, Mayor Pro Tem Chuck Beatty, Council Member

Melissa Olson, Council Member Place 3 Doug Barnes, Council Member Place 2

Others Present: Michael Scott, City Manager

Albert Lawrence, Assistant City Manager Tommy Ludwig, Assistant City Manager

Robert Brown, City Attorney

Amber Villarreal, Assistant City Secretary

1. Call to Order

Mayor David Hill called the meeting to order.

2. Invocation

3. Pledge of Allegiance and Texas Pledge of Allegiance

Council Member Doug Barnes gave the invocation and led the Pledge of Allegiance and the Texas Pledge of Allegiance.

4. Public Comments

Mr. Kevin Ivey, 1980 E. Highland Rd., expressed concerns with times for polycarts to be set out, when they must be removed, the issue with setting out polycarts for those with long driveways, and concerns with damaged or stolen polycarts and the cost imposed to the residents to replace them.

5. Consent Agenda

- a. Minutes of the City Council meeting of December 21, 2020
- b. Minutes of the City Council briefing of December 21, 2020
- c. Event application for One Act Play Public Performance on March 6, 2021
- d. Event application for Community Good Friday Service on April 2, 2021
- e. Event application for Waxajam 2021 on April 10, 2021
- f. Event application for Crossroads of Texas Film & Music Festival on April 22-24, 2021

Action:

Council Member Doug Barnes moved to approve items a. through f. on the Consent Agenda. Mayor Pro Tem Mary Lou Shipley seconded, All Ayes.

6. Consider amending Chapter 14, Garbage and Trash, of the City of Waxahachie Code of Ordinances

(5a)

City Council January 4, 2021 Page 2

Assistant City Manager Tommy Ludwig reviewed a summary of changes to Chapter 14 of the Code of Ordinances. He explained revisions to the ordinance reflect the establishment of weekly polycart trash collection, every other week polycart recycling collection, weekly household hazardous waste collection, and weekly brush and bulk collection. Mr. Ludwig reviewed the following:

- Polycart placement for residential, small commercial, and industrial businesses.
- Polycart maintenance responsibilities for the customer and city's contracted agent.
- Senior Citizens discount from a fixed rate of \$2.10 to a 10% discount.
- Convenience Station modified fee structure and operational changes.

Council Member Melissa Olson asked if the pink tags could be explained. Mr. Ludwig noted the pink tags are for additional bagged garbage that can't be placed in the polycarts. He noted a pink tag is needed for each additional bag and is priced less than a \$1 each.

ORDINANCE NO. 3244

AN ORDINANCE AUTHORIZING AMENDMENTS TO SOLID WASTE, RECYCLING, AND CONVENIENCE STATION PROVISIONS, BY AMENDING SECTIONS 14-1 THROUGH 14-43 OF THE CODE OF ORDINANCES, CITY OF WAXAHACHIE; PROVIDING FOR SEVERABILITY; PROVIDING FOR CONFLICTS; AND SETTING AN EFFECTIVE DATE

Action:

Council Member Melissa Olson moved to approve Ordinance No. 3244 with the change from 9:00 p.m. to 7:00 p.m. for residential customers to set out polycarts the night before. Council Member Chuck Beatty seconded, All Ayes.

7. Consider authorization of a two year Master Service Agreement with GAW Construction, through an Interlocal Agreement with the City of Midlothian, for various concrete services

Mr. Ludwig reviewed the proposed two-year citywide master agreement, with three one-year renewal options, with G.A.A. Construction Services LLC for miscellaneous concrete installation and repair services in the amount of \$1,225,000. He explained a master agreement does not appropriate or obligate the City to expend funds but rather provides fixed pricing for a defined period, up to the authorized agreement amount.

Action:

Council Member Chuck Beatty moved to approve a two year Master Service Agreement with GAW Construction, through an Interlocal Agreement with the City of Midlothian, for various concrete services as presented. Mayor Pro Tem Mary Lou Shipley seconded, All Ayes.

8. Consider proposed Resolution of Candidate Nomination for the Ellis Appraisal District Board of Directors Vacancy for the year 2021

City Council January 4, 2021 Page 3 (50)

City Manager Michael Scott explained there is a vacancy on the Ellis Appraisal District Board of Directors and all entities were asked to submit a nomination.

City Council had no nomination.

No action taken.

9. Consider appeal for exemption to Police Chief's decision related to City Ordinance No. 3096

Mr. Richard Gladden, applicant's attorney, requested approval of exemption to City Ordinance No. 3096 to allow his client a second chance by returning to his parent's residence to allow him to be reintroduced as a productive member of society. He commended the city for having an appeals process for Ordinance No. 3096.

Action:

Mayor Pro Tem Mary Lou Shipley stated as authorized by Section 551.071 of the Open Meeting Act, I make a motion that we go into Executive Session to seek legal advice from the City Attorney on agenda item No. 9 - Consider appeal for exemption to Police Chief's decision related to City Ordinance No. 3096. Council Member Doug Barnes seconded, All Ayes.

Mayor Hill announced at 7:30 p.m. the City Council would convene into Executive Session for consultation with attorney as permitted under Section 551.071, Texas Government Code.

The meeting reconvened at 8:01 p.m.

Action:

Mayor Pro Tem Mary Lou Shipley moved to grant the applicant's request with the following provision: that the exemption from the requirements of this statute be for a limited period of time beginning today and up to and including December 31, 2021, additionally the applicant is ordered not to be within Brown-Singleton Park for any purpose, and additionally the City Attorney be authorized to memorialize this exemption decision in writing to be sent to the applicant's attorney Mr. Richard Gladden. Council Member Melissa Olson seconded, All Ayes.

10. Comments by Mayor, City Council, City Attorney and City Manager

Council Member Doug Barnes thanked everyone for their prayers for his wife and announced she will be home Thursday.

11. Adjourn

There being no further business, the meeting adjourned at 8:03 p.m.

Respectfully submitted,

Amber Villarreal Assistant City Secretary (5b)

City Council January 4, 2021

A briefing session of the Mayor and City Council of the City of Waxahachie, Texas was held in the City Council Conference Room at City Hall, 401 S. Rogers, Waxahachie, Texas, on Monday, January 4, 2021 at 6:30 p.m.

Council Members Present: David Hill, Mayor, Council Member Place 1

Mary Lou Shipley, Mayor Pro Tem Chuck Beatty, Council Member

Melissa Olson, Council Member Place 3 Doug Barnes, Council Member Place 2

Others Present: Michael Scott, City Manager

Albert Lawrence, Assistant City Manager Tommy Ludwig, Assistant City Manager

Robert Brown, City Attorney

Amber Villarreal, Assistant City Secretary

1. Call to Order

Mayor David Hill called the meeting to order.

2. Conduct a briefing to discuss items for the 7:00 p.m. regular meeting

City Manager Michael Scott reviewed the event applications on the consent agenda noting approval is always subject to change due to COVID or other emergency orders and the applicants are aware.

Assistant City Manager Tommy Ludwig reviewed a summary of the following changes to Chapter 14 of the Code of Ordinances regarding Garbage and Trash: Basic Solid Waste Services, Special Collection Services, Polycart Placement, Polycart Maintenance, & Senior Citizens Discount. Parks and Recreation Director Gumaro Martinez reviewed the updated fee structure and operational changes for the Convenience Station.

Council Member Melissa Olson requested to change the earliest time a polycart can be set out from 9:00 p.m. to 7:00 p.m. in the residential area and expressed concern with requiring disinfecting polycarts in regards to maintenance.

Mr. Ludwig reviewed the proposed two-year citywide master agreement, with three one-year renewal options, with G.A.W. Construction Services LLC for miscellaneous concrete installation and repair services in the amount of \$1,225,000. He explained a master agreement does not appropriate or obligate the City to expend funds but rather provides fixed pricing for a defined period, up to the authorized agreement amount.

Mr. Scott reviewed the request from the Ellis Appraisal District to submit a nomination to fulfill an unexpired term for a resigning director. Council had no nominations to submit.

Mr. Scott explained Item 9 would go into Executive Session for consultation with City Attorney.

3. Adjourn

(5b)

City Council January 4, 2021 Page 2

There being no further business, the meeting adjourned at 6:57 p.m.

Respectfully submitted,

Amber Villarreal Assistant City Secretary (4)

Letter of Commendation from the



Fire Chief



Waxahachie Fire-Rescue

City of Waxahachie

January 9th, 2021

Office of Fire Administration
Waxahachie Fire-Rescue
Waxahachie, Texas USA

Subject: Letter of Commendation for Officer Austin Rollins

On the afternoon of January 9th, 2021, police and fire crews responded to a major accident on North Highway 77 in Waxahachie. A customer was in the drive thru lane at Raising Cane's Chicken when he began to have a seizure. When the customer became unconscious, he pressed the gas petal on his vehicle which caused him to strike several cars in the parking area, crash through bushes, cross the drainage ditch and 6 lanes of busy traffic on Highway 77 before finally come to a stop on the opposite side of the road where he took out a gas meter. This in turn caused the steady flow of natural gas to the area around the vehicle with the driver still inside and unconscious.

Officer Rollins was the first unit on scene. He quickly proceeded to the vehicle upon which he noticed that he was unable to remove himself from the immediate danger he was in. Officer Rollins showed the highest regard for duty to the citizens of Waxahachie in his decision to place himself in danger to save the life of the victim. He entered the vehicle and pulled the driver out without assistance. He continued to drag the unconscious driver across the parking lot to a safe area where a nurse came to assist him.

At a critical moment, Officer Rollins showed courage and respect for another's life above his own. He was very aware of the danger he was placing himself in but more so of the pledge he took as an Officer of the City of Waxahachie. Therefore, I hereby present this Letter of Commendation to Officer Rollins for his meritorious actions on January 9, 2021.

Ricky Boyd, Fire Chief Waxahachie Fire-Rescue

Marcus Brown, Assistant Fire Chief Waxahachie Fire-Rescue

(1)

PROCLAMATION

WHEREAS, Bessie Coleman was born on January 26, 1892, in Atlanta, Texas, the tenth of thirteen children of George Coleman, whose grandparents were Cherokee, and Susan Coleman; and

WHEREAS, when Bessie Coleman was two years old, her family moved to Waxahachie, Texas, where they lived as sharecroppers; and

WHEREAS, Bessie Coleman walked four miles each day to her segregated, one-room school, down what is now known as Wyatt Street to Oaklawn School in Waxahachie, TX where she loved to read and established herself as an outstanding math student while completing her elementary education there; and

WHEREAS, the routine of school, chores, and church was interrupted by the cotton harvest, she also attended a Missionary Baptist Church School on scholarship and when she turned eighteen, she took her savings to enroll in the Oklahoma Colored Agricultural and Normal University in Langston, Oklahoma (now called Langston University); and

WHEREAS, Bessie Coleman took a French-language class at the Berlitz Language Schools in Chicago and then traveled to Paris on November 20, 1920, with the aspiration to earn her pilot license. She learned to fly in a Nieuport 564 biplane with "a steering system that consisted of a vertical stick the thickness of a baseball bat in front of the pilot and a rudder bar under the pilot's feet."; and

WHEREAS, on June 15, 1921, Coleman became the first black woman and first Native American to earn an aviation pilot's license and the first black person and first Native American to earn an international aviation license from the Fédération Aéronautique Internationale; and

WHEREAS, on April 30, 1926, during a test flight with her mechanic and publicity agent, 24-year-old William D. Wills, Bessie Coleman died when the plane flipped over and she was thrown from 3,000 feet above the ground; and

WHEREAS, in 2001 Bessie Coleman was inducted into the National Women's Hall of Fame, in 2006, she was inducted into the National Aviation Hall of Fame, and in 2013 was placed No. 14 on Flying's 2013 list of the "51 Heroes of Aviation", and in 2014, was inducted into the International Air & Space Hall of Fame at the San Diego Air & Space Museum; and

NOW, THEREFORE, I, David Hill, Mayor of the City of Waxahachie, Texas, along with the entire City Council, do hereby proclaim January 26, 2021 as

"BESSIE COLEMAN DAY"

in honor of an American legion native daughter of Ellis County and Waxahachie, Texas.

Dated this 19 th day of January, 2021.		
	MAYOR	
ATTEST:		
CITY SECRETARY		



Planning & Zoning Department Zoning Staff Report

Case: ZDC-167-2020



MEETING DATE(S)

Planning & Zoning Commission:

January 12, 2021

City Council:

January 19, 2021

ACTION SINCE INITIAL STAFF REPORT

At the Planning & Zoning Commission meeting, held January 12, 2021, the Commission voted 5-1 to recommend approval of case number ZDC-167-2020, subject to staff comments.

CAPTION

Public Hearing on a request by David Flores for a Specific Use Permit (SUP) for **Garage Accessory Dwelling and Accessory Building (Residential), Greater than or Equal to 700 SF** use within a Single-Family Residential-2 zoning district located at 616 Dunn Street (Property ID 173378) - Owner: DAVID FLORES (ZDC-167-2020)

APPLICANT REQUEST

The applicant is requesting to construct a two story +700 sq. ft. (984 sq. ft.) detached garage accessory dwelling in the rear of a single family property.

CASE INFORMATION

Applicant:

David Flores

Property Owner(s):

David Flores

Site Acreage:

0.364 acres

Current Zoning:

Single Family-2

Requested Zoning:

Single Family-2 with SUP

SUBJECT PROPERTY

General Location:

616 Dunn St.

Parcel ID Number(s):

173378

Existing Use:

Single Family Residence

Development History:

N/A

Table 1: Adjoining Zoning & Uses

irection Zoning		Current Use		
North	SF2	Single Family Residences		
East SF2		Single Family Residences		
South	outh SF2 Single Family Residen			
West SF2		Single Family Residences		

Future Land Use Plan:

Low Density Residential

Comprehensive Plan:

This category is representative of smaller single family homes and some duplex units. The majority of Waxahachie's current development is of similar density. It is appropriate to have approximately 3.5 dwelling units per acre.

Thoroughfare Plan:

The subject property is accessible via Dunn St.

Site Image:



PLANNING ANALYSIS

Purpose of Request:

The applicant is requesting to construct a two story +700 sq. ft. (984 sq. ft.) detached garage accessory dwelling in the rear of a single family property located at 616 Dunn St. Ellis County Appraisal District states that the primary structure on the property is 1,784 sq. ft. Per the City of Waxahachie Zoning Ordinance, a garage accessory dwelling, located in Single Family-2 zoning, requires a SUP to be approved by City Council.

Proposed Use:

The applicant is requesting approval to construct a 26 ft. x 22 ft. x 22 ft. 8 in. tall (984 sq. ft.) two story detached garage accessory dwelling. The first floor (garage) will consist of 572 sq. ft., and the second floor (accessory dwelling) will consist of 412 sq. ft. The applicant is proposing to construct the structure

out of siding, and intends to use the structure to park additional vehicles for the home, as well as use the dwelling portion of the structure for family guest.

Subject to approval of this application, an approved building permit will be required prior to the commencement of the construction. As part of the building permit review process, the Building Inspections department will ensure construction complies with all regulations.

SPECIAL EXCEPTION/VARIANCE REQUEST

Per the City of Waxahachie Zoning Ordinance, an accessory structure shall not exceed the height of the primary structure on the property.

-The applicant is requesting that the accessory structure exceed the height of the primary structure by 2ft.

PUBLIC NOTIFICATIONS

To comply with State law contained in Local Government Code Chapter 211 and the City's public hearing notice requirements, 23 notices were mailed to property owners within 200 feet of the request. In addition, a notice was published in the Waxahachie Sun and a sign was visibly posted at the property.

PROPERTY OWNER NOTIFICATION RESPONSES

Staff received two (2) letters of support for the proposed development.

RECOMMENDATION

Based on the details provided in this Staff Report and the present status of the documents subject to the request, the Planning and Zoning Department recommends:

- Denial
- ☐ Approval, as presented.
- Approval, per the following comments:
 - 1. The applicant will need to obtain a building permit from the City of Waxahachie Building Inspections department prior to construction of the proposed structure.
 - 2. The accessory dwelling cannot be used to rent to outside tenants.
 - 3. The accessory structure shall not be higher than 2ft. of the primary structure.
 - 4. A concrete drive that leads from the home to the accessory structure shall be provided by the applicant.

ATTACHED EXHIBITS

- 1. Property Owner Notification Responses
- 2. Ordinance
- 3. Location Exhibit
- 4. Site Layout Plan
- 5. Floor Plan
- 6. Elevation/Façade Plan

APPLICANT REQUIREMENTS

 If approved by City Council, applicant can apply for building permits from the Building and Community Services Department.

STAFF CONTACT INFORMATION

Prepared by:
Colby Collins
Senior Planner
ccollins@waxahachie.com

Reviewed by:
Shon Brooks, AICP
Director of Planning
sbrooks@waxahachie.com

(8)

Case ZDC-167-2020 Responses Received Inside Required 200' Notification Area Support: 2 Oppose: 0

Properlytt	Owner's Name	Acreege	NEED WATER	Legal Description	Demor's Address	Denner's City	Owner's State	Device's ZP	Physical Address
	ILLY R & MARION R	0.516	LOTALPT	BLK 273 TOWN 0.516 AC	605 BROWN ST	WAXAHACHIE		75165	605 BROWN ST WAXAHACHIE TX 75185
	AYTLIN & ETHAN A	0.459	LOT ALL BU	CZ74 TOWN .459 AC	521 BROWN ST	WAXAHACHIE	TX	73165	\$21 BROWN ST WAXAHACHIE TX 75168
	rsston bobby Jr & Cindy	0.4654	LOT ALL BU	275 TOWN .4654 AC	126 WILLOW LN	WAXAHACHIE	TX	75165	517 BROWN ST WAXAHACHIE TX 75165
171921 PAJAK J		0.461	LOT 5 BLK 3	58 TOWN - WAXAHACHIE 0.481 AC	615 BROWN ST	WAXAHACHIE	TX	75165	615 BROWN ST WAXAHACHIE TX 75165
173362 BROUSS	ARD JAMES C JR & RACHELE E	0.265	LOT 77 FER	RIS 2NO-REV .288 AC	627 DUNN ST	WAXAHACHIE	TX	73165	627 DUNN ST WAXAHACHIE TX 75165
173370 LAFEVE	R JUDY G & CHARLES JR	0.285	60A 61B F	ERRIS 2NO 0.285 ACRES	624 DUNN ST	WAXAHACHIE	TX	75165	624 DUNN ST WAXAHACHIE TX 78165
172371 SIBLEY	PAT	0.261	61A;62 FER	RIS 2NO 0.261 ACRES	PO SOX 481	MIDLOTHIAN	TX	76065	626 DUNN ST WAXAHACHIE TX 75165
	RSTON BOSSY JR & CINDY	0.333	LOT 43 & 64	FERRIS 2NO-REV .333 AC	126 WILLOW LN	WAXAHACHIE	TX	75165	628 DUNN ST WAXAHACHIE TX 75165
173374 LINEBER	IRY KYLE W	0.366	LOT 83 & 84	FERRIS 2ND-REV .386 AC	606 DUNN ST	WAXAHACHE	TX	75165	606 DUNN ST WAXAHACHIE TX 75165
173375 ROBERT		0.364	LOT SIA & S	S FERRIS 2NO-REV .358 AC	610 DUNN ST	WAXAHACHIE		75165	610 DUNN ST WAXAHACHIE TX 75168
173377 GREATH	OUSE PENNY D	0.238	LOT 57 FER	RIS 2ND-REV _238 AC	614 DUNN ST	WAXAHACHIE	TX	73165	814 DUNN ST WAXAHACHIE TX 78165
173376 FLORES		0.364	LOT 58A FEI	RRIS 2ND ADDN-REV ,364 AC	616 DUNN ST	WAXAHACHIE	TX	75165	616 DUNN ST WAXAHACHIE TX 75165
173389 VRL TRU	IST VICKIE R LOYD TRUSTEE INCLIIDING ANY SUCCESSORS THEREOF	0.303	LOT 27B FE	URIS 2ND-REV 0.303 AC	113 KIRVEN	WAXAHACHIE	TX	75165	621 DUNN ST WAXAHACHIE TX 75165
173390 SIBLEY		0.275	28A FERRIS	2ND 0.275 ACRES	PO BOX 461	MIDLOTHIAN	TX	76065	625 DUNN ST WAXAHACHIE TX 75165
	DIMMY D & YANESSA D	0.216	254 PERRIS	2NO 0216 ACRES	615 DUNN ST	WAXAHACHIE	TX	75165	\$15 DOWN ST WAXAHACHIE TX 75165
173395 THOMPS	ION DONALD ROBERT	0.216	LOT 258 FE	TRIS 2ND-REV 216 AC	607 DUNN ST	WAXAHACHIE	TX	75165	607 DUNN ST WAXAHACHIE TX 73165
173396 MC BRIE	E CLAYTON S	0.216	LOT 26A FE	RRIS 2NO-REV 218 AC	419 DUNN ST	WAXAHACHIE	TX	73165	619 DUNN ST WAXAHACHIE TX 75165
173397 DOSHIE	R JAMES VIRGIL & SHERRY LYNN	0.216	268 FERRIS	2ND 0.216 ACRES	617 DUNN ST	WAXAHACHIE	TX	73165	617 DUNN ST WAXAHACHIE TX 75165
173396 WILKINS	ON JOSEPH	0.275	LOT 27A 4 2	88 FERRIS 2ND-REV 0.275 AC	100 PECAN ST	WAXAHACHIE	TX	75165	623 DUNN ST WAXAHACHIE TX 75165
173403 POWER:	S WHITHEY J	0.367	LOT PT 24 F	ERRIS 2ND-REV J87 AC	605 DUNN ST	WAXAHACHIE	TX	73165	605 DUNN ST WAXAHACHIE TX 75165
193419 FERRIS	HEIGHTS UNITED METHODIST CHURCH	0.367	LOT B BLK 2	73 TOWN .367 AC	108 CENTER ST	WAXAHACHEE	TX	75165	601 BROWN ST WAXAHACHIE TX 75165
207313 KEMP M	ICHAEL 8 & LINDA D	0.402	LOT PT 6 BL	K 358 TOWN - WAXAHACHIE .402 AC	609 BROWN ST	WAXAHACHIE	TX	75165	609 BROWN ST WAXAHACHIE TX 75185
173376 PROPER	ITY OWNER								612 DUNN ST WAXAHACHIE TX 75166
173369 PROPER	rty ciwiner								622 DUNN ST WAXAHACHIE TX 78165
1,000 P (100 C)									MAXAMACHIE TX 75165





City of Waxahachie, Texas Notice of Public Hearing Case Number: ZDC-167-2020

LINEBERRY KYLE W 606 DUNN ST WAXAHACHIE, TX 75165

The Waxahachie Planning & Zoning Commission will hold a Public Hearing on Tuesday, January 12, 2021 at 7:00 p.m. and the Waxahachie City Council will hold a Public Hearing on Tuesday, January 19, 2021 at 7:00 p.m. in the Council Chamber at the Waxahachie City Hall, 401 South Rogers Street. Waxahachie, Texas to consider the following:

 Request by David Flores for a Specific Use Permit (SUP) for Garage Accessory Dwelling and Accessory Building (Residential), Greater than or Equal to 700 SF use within a Single-Family Residential-2 zoning district located at 616 Dunn Street (Property ID 173378) - Owner: DAVID FLORES (ZDC-167-2020)

You received this notice because your property is within the area of notification as required by law. As an interested party you are welcome to make your views known by attending the hearings. If you cannot attend the hearings, you may express your views by filling in and returning the bottom portion of this notice. Please contact the Planning Department at (469) 309-4290 or via email: Planning @Waxahachic.com for additional information on this request.

Case Number: <u>ZDC-167-2020</u>	City Reference: 173374
5:00 P.M. on Wednesday, January 6, 2021 to e-mailed to Planning@Waxahachie.com or yo Attention: Planning, 401 South Rogers Street	If you choose to respond, please return this form by consure inclusion in the Agenda Packet. Forms can be on may drop off/mail your form to City of Waxahachic, Waxahachie, TX 75165.
Comments:	OPPOSE
96 SS	12/27/20 Date
Kyle Lineberry	606 Dunn St.
Printed Name and Title	Address

It is a crime to knowingly submit a false zoning reply form. (Texas Penal Code 37.10)



City of Waxahachie, Texas Notice of Public Hearing Case Number: ZDC-167-2020

VAUGHN JIMMY D & VANESSA D 613 DUNN ST WAXAHACHIE, TX 75165 RECEIVED JAN - 4 21

The Waxahachie Planning & Zoning Commission will hold a Public Hearing on Tuesday, January 12, 2021 at 7:00 p.m. and the Waxahachie City Council will hold a Public Hearing on Tuesday, January 19, 2021 at 7:00 p.m. in the Gouncil Chamber at the Waxahachie City Hall, 401 South Rogers Street, Waxahachie, Texas to consider the following:

 Request by David Flores for a Specific Use Permit (SUP) for Garage Accessory Dwelling and Accessory Building (Residential), Greater than or Equal to 700 SF use within a Single-Family Residential-2 zoning district located at 616 Dunn Street (Property 1D 173378) - Owner: DAVID FLORES (ZDC-167-2020)

You received this notice because your property is within the area of notification as required by law. As an interested party you are welcome to make your views known by attending the hearings. If you cannot attend the hearings, you may express your views by filling in and returning the bottom portion of this notice. Please contact the Planning Department at (469) 309-4290 or via email: Planning Waxahachie.com for additional information on this request.

Case Numbon: ZDC-167-2020

Gity Reference: 173394

Your response to this notification is optional. If you choose to respond, please return this form by 5:00 P.M. on Wednesday, January 6, 2021 to ensure inclusion in the Agenda Packet. Forms can be e-mailed to Planning Waxahachie.com or you may drop off/mail your form to Gity of Waxahachie, Attention: Planning, 401 South Rogers Street, Waxahachie, TX 75165.

Comments:

We approve of any home improvements

be cause they will add value to our

ne righborhood.

Signature Varissa Vanghn

Date

Date

Printed Name and Fills

OPPOSE

Oppose

12-30-20

Date

615 Dunn St.

Address voice 75165

	ORDIN	ANCE NO.	<u>L</u>
--	--------------	----------	----------

AN ORDINANCE AUTHORIZING A SPECIFIC USE PERMIT (SUP) TO PERMIT A +700 SQUARE FOOT ACCESSORY STRUCTURE/DWELLING USE WITHIN A SINGLE FAMILY-2 (SF2) ZONING DISTRICT, LOCATED AT 616 DUNN ST, PROPERTY ID 173378, BEING LOT 58A OF FERRIS 2ND ADDITION-REV, IN THE CITY OF WAXAHACHIE, ELLIS COUNTY, TEXAS, AND ORDERING THE CHANGING OF THE ZONING MAP THEREOF IN ACCORDANCE WITH SAID CHANGE.

BE IT ORDAINED BY THE CITY COUNCIL OF THE CITY OF WAXAHACHIE, TEXAS:

WHEREAS, the City Council of the City of Waxahachie having heretofore adopted a zoning ordinance and map showing the classification of the various property located within the city limits of said City; and

WHEREAS, the described property is classified in said ordinance and any amendments SF2; and

WHEREAS, a proper application for an SUP has been made in accordance with the zoning ordinances in the City of Waxahachie and said application has been assigned case number ZDC-167-2020. Said application having been referred to the Planning and Zoning (P&Z) Commission was recommended by the P&Z Commission for approval and the issuance thereof; and

WHEREAS, proper notification has been published for the time and in the manner as prescribed by the city ordinance of the City of Waxahachie for a public hearing thereon; and,

WHEREAS, a proper hearing was held as required by law and the Council having heard all arguments for and against said SUP;

NOW, THEREFORE, this property is rezoned from SF2 to SF2, with an SUP in order to permit an accessory structure/dwelling exceeding 700 square feet on the following property: Lot 58A of Ferris 2nd Addition-Rev, which is shown on Exhibit A, Site Layout Plan attached as Exhibit B, Floor Plan attached as Exhibit C, and the Elevation/Façade Plan attached as Exhibit D.

SPECIFIC USE PERMIT

Purpose and Intent

The purpose of this Ordinance is to provide the appropriate restrictions and development controls that ensure this Specific Use Permit is compatible with the surrounding development and zoning and to also ensure that the development complies with the City's Comprehensive Plan and Zoning Ordinance.

(9)

Specific Use Permit

FOR OPERATION OF A SPECIFIC USE PERMIT FOR A +700 SQUARE FOOT ACCESSORY STRUCTURE/DWELLING USE IN THE SINGLE FAMILY-2 (SF2) DISTRICT; the following standards and conditions are hereby established as part of this ordinance:

- 1. The site plan shall conform as approved by the City Council under case number ZDC-167-2020.
- The development shall adhere to the City Council approved in Exhibit A- Location Exhibit, Exhibit B - Site Layout Plan, Exhibit C - Floor Plan, and Exhibit D - Elevation/Façade Plan.
- 3. The applicant will need to obtain a building permit from the City of Waxahachie Building Inspections department prior to construction of the proposed structure.
- 4. A concrete drive that leads from the home to the accessory structure shall be provided by the applicant.
- 5. The accessory dwelling cannot be used to rent to outside tenants.
- 6. The accessory structure shall not be higher than 2ft. of the primary structure.
- 7. The development shall maintain compliance with all Federal, State and Local regulations; including, but not necessarily limited to, all applicable standards and regulations of the City of Waxahachie Municipal Code and City of Waxahachie Zoning Ordinance.
- 8. If approved, City Council reserves the right to review the Specific Use Permit at any point in the future, if needed.

Compliance

- 1. It shall be unlawful for the owner, manager, or any person in charge of a business or other establishment to violate the conditions imposed by the City Council when a Specific Use Permit is granted, and the violation of those conditions could result in a citation being issued by the appropriate enforcement officers of the City of Waxahachie.
- 2. Furthermore, by this Ordinance, if the premises covered by this Specific Use Permit is vacated and/or ceases to operate for a period exceeding six months (6 months), a new Specific Use Permit shall be required to reestablish the use.
- 3. The Certificate of Occupancy shall note the existence of this Specific Use Permit by its number and title.

An emergency is declared to exist in that needed and approved improvements will be unnecessarily delayed if this ordinance is not effective upon passage and this ordinance is to be effective upon passage.

The zoning map of the City of Waxahachie is hereby authorized and directed to be demarked in accordance therewith.

PASSED, APPROVED AND ADOPTED on this 19th day of January, 2021.

(2)

	MAYOR
ATTEST:	



SURVEY PLAT (9)

This is to certify that I have, this date, made a careful and accurate survey on the ground of the property located at 616 Dunn Street, all that certain lot, tract or parcel of land being known and designated as Lot 58A, of Ferris Second Addition, an Addition to the City of Waxahachie, Ellis County, Texas, according to the Replat thereof recorded in Cabinet J, Slide 375, Plat Records, Ellis County, Texas.



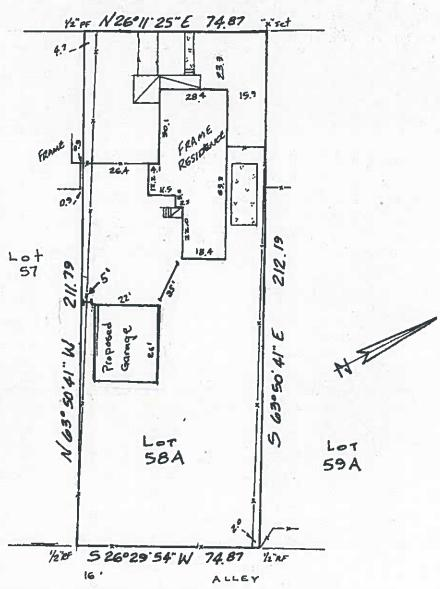


Exhibit B - Site Layout Plan

This survey was performed exclusively for the parties in connection with the G. F. Number ahown hereon and is licensed for a single use. This survey remains the property of the surveyor. Unauthorized reuse is not permitted without the expressed written permission of the surveyor. This survey is an original work protected by United States Copyright law and international treaties. All rights reserved. Do not make illegal copies.

This plat is a true, correct, and accurate representation of theproperty, as determined by an on the ground survey, the lines and dimensions of said property being indicated on the plat, the size and location of existing improvements are as shown.

THERE ARE NO ENCROACHMENTS, CONFLICTS, OR PROTRUSIONS EXCEPT AS SHOWN.

This survey was performed in connection with the transaction described in G. F. NO: 1911074M of Ellis County Abstract & Title Company.

SCALE: 1"=30'

DATE: 12-03-2019 JOB NO: 25404

DRAWN BY : MC

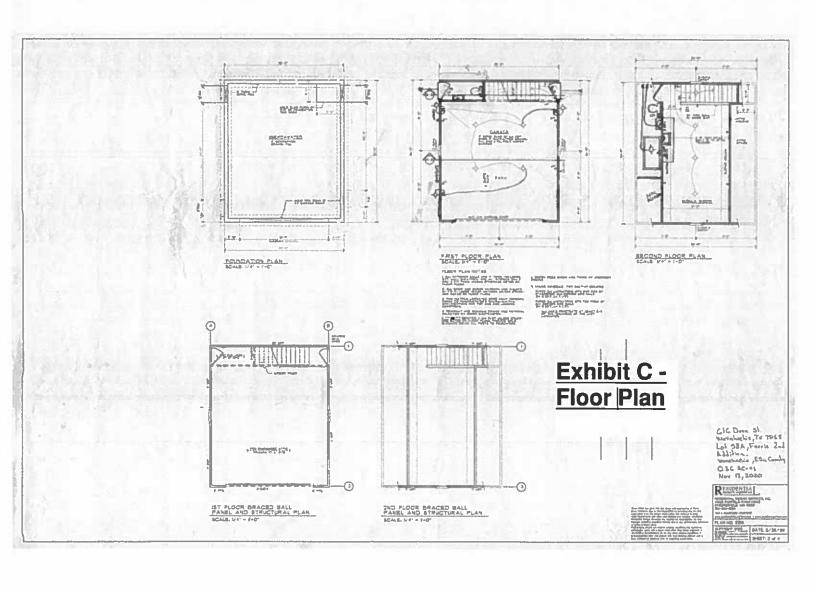
MICHAEL L. COX, INC.
PROFESSIONAL LAND SURVEYORS
222 TEXAS STREET
CEDAR HILL, TEXAS 75104

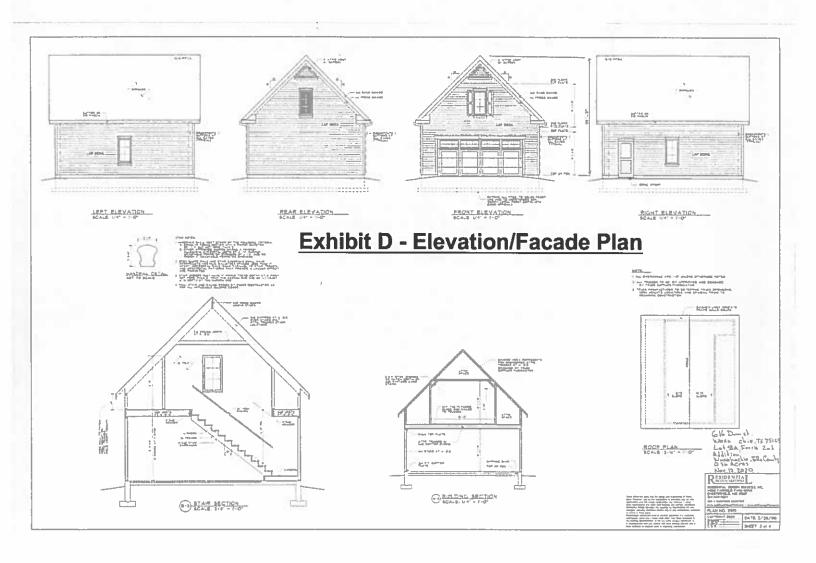
PH: (872) 291-7848 FX: (872) 291-7840 COXSURVEYING@SBCGLOBAL.NET



MICHAEL L. COMPOS SOOS

(9)







Planning & Zoning Department Zoning Staff Report

Case: ZDC-173-2020



MEETING DATE(S)

Planning & Zoning Commission:

January 12, 2021

City Council:

January 19, 2021

ACTION SINCE INITIAL STAFF REPORT

At the Planning & Zoning Commission meeting, held January 12, 2021, the Commission voted 6-0 to recommend approval of case number ZDC-173-2020 subject to staff comments.

<u>CAPTION</u>

Public Hearing on a request by Jesse Miller for a Specific Use Permit (SUP) for **Accessory Building** (**Residential**), **Greater than or Equal to 700 SF** use within a Single-Family Residential-2 zoning district located at 115 Country Drive (Property ID 173120) - Owner: JESSE LEE MILLER (ZDC-173-2020)

APPLICANT REQUEST

The applicant is requesting to construct a +700 sq. ft. (1,080 sq. ft.) accessory structure in the rear of a single family property.

CASE INFORMATION

Applicant:

Jesse Miller

Property Owner(s):

Jesse Miller

Site Acreage:

0.571 acres

Current Zoning:

Single-Family-2

Requested Zoning:

Single Family-2 with SUP

SUBJECT PROPERTY

General Location:

115 Country Dr.

Parcel ID Number(s):

173120

Existing Use:

Single Family Residence

Development History:

N/A

Table 1: Adjoining Zoning & Uses

Direction	Zoning	Current Use
North	SF2	Country Place Phase II
East	ast SF2 Country Place Phase II	
South	PD	North Grove Planned Development
West	SF2	Country Place Phase II

Future Land Use Plan:

Low Density Residential

Comprehensive Plan:

This category is representative of smaller single family homes and some duplex units. The majority of Waxahachie's current development is of similar density. It is appropriate to have approximately 3.5 dwelling units per acre.

Thoroughfare Plan:

The subject property is accessible via Country Drive.

Site Image:



PLANNING ANALYSIS

Purpose of Request:

The applicant is requesting to construct a +700 sq. ft. (1,080 sq. ft.) accessory structure in the rear of a single family property located at 115 Country Dr. Ellis County Appraisal District states that the primary structure on the property is 1,602 sq. ft. Per the City of Waxahachie Zoning Ordinance, an accessory structure that is equal to or greater than 700 square feet requires a SUP to be approved by City Council.

Proposed Use:

The applicant is requesting approval to construct a 36 ft. x 30 ft. x 15 ft. tall (1,080 sq. ft.) accessory structure. The applicant is proposing to construct the structure out of metal, and intends to use the accessory structure for storage and hobby space. During site visits, staff noticed there are other accessory structures within the surrounding neighborhood area, yet none of comparable size.



Subject to approval of this application, an approved building permit will be required prior to the commencement of the construction. As part of the building permit review process, the Building Inspections department will ensure construction complies with all regulations.

PUBLIC NOTIFICATIONS

To comply with State law contained in Local Government Code Chapter 211 and the City's public hearing notice requirements, <u>14</u> notices were mailed to property owners within 200 feet of the request. In addition, a notice was published in the Waxahachie Sun and a sign was visibly posted at the property.

PROPERTY OWNER NOTIFICATION RESPONSES

Staff received one (1) letter of support for the proposed development.

RECOMMENDATION

Based on the details provided in this Staff Report and the present status of the documents subject to the request, the Planning and Zoning Department recommends:

□ Denial

☐ Approval, as presented.

Approval, per the following comments:

- 1. The applicant will need to obtain a building permit from the City of Waxahachie Building Inspections department prior to construction of the proposed structure.
- 2. A concrete drive that leads from the home to the accessory structure shall be provided by the applicant.

ATTACHED EXHIBITS

- 1. Property Owner Notification Responses
- 2. Ordinance
- 3. Location Exhibit
- 4. Site Plan
- 5. Elevation/Façade Plan

APPLICANT REQUIREMENTS

 If approved by City Council, applicant can apply for building permits from the Building and Community Services Department.

STAFF CONTACT INFORMATION

Prepared by:
Colby Collins
Senior Planner
ccollins@waxahachie.com

Reviewed by:
Shon Brooks, AICP
Director of Planning
sbrooks@waxahachie.com

Case ZDC-173-2020 Responses Received Inside Required 200' Notification Area Support: 1 Oppose: 0

Piggethys		Activities	Legal Precription	Denot's Address	Denor's City	Demor's State	Owner's ZIP	Physical Address
173120	MILLER JESSE LEE	0.571	LOT & BLK 4 COUNTRY PLACE PH II .571 AC	115 COUNTRY DR	WAXAHACHIE	TX	75165	115 COUNTRY OR WAXAHACHIE TX 75165
173121	REDDING JAMAY RUR & LINDA 5	11.50	LOT 9 BLK 4 COUNTRY PLACE PH II _59 AC	117 COUNTRY DR	WAXAHACHIE	TX	75165	117 COUNTRY OR WAXAHACHIETX 75165
173122	POSTON MYLESHEA	0.606	LOT 10 BLK 4 COUNTRY PLACE PH II 0.808 AC	119 COUNTRY DR	WAXAHACHIE	TX		119 COUNTRY OR WAXAHACHIE TX 75185
173123	MITCHELL STEVEN D & HEIDI S	0.628	LOT 11 BLK 4 COUNTRY PLACE PH II (628 AC	121 COUNTRY DR	WAXAHACHIE	TX	75165	121 COUNTRY DR WAXAHACHIE TX 75165
173128	ORR RICKY A	0.697	LOT 5 BLK 4 COUNTRY PLACE PH II .697 AC	109 COUNTRY DR	WAXAHACHIE	TX		109 COUNTRY DR WAXAHACHIE TX 75165
173129	KENNEDY MARSHALL L	0.532	LOT 6 BLK 4 COUNTRY PLACE PH II .532 AC	111 COUNTRY DR	WAXAHACHIE	TX	75165	111 COUNTRY OR WAXAHACHIE TX 75185
173130	THORNE MARY J & DAVE	0.552	LOT 7 BLK 4 COUNTRY PLACE PH II 0.552 AC	113 COUNTRY DR	WAXAHACHIE	TX	75165	113 COUNTRY OR WAXAHACHIE TX 75165
173142	MC NAB GRANT A & REBECCA J	0.579	LOT 12 BLK 1 COUNTRY PLACE PH II .579 AC	112 COUNTRY DR	WAXAHACHIE	TX	75165	112 COUNTRY DR WAXAHACHIE TX 75165
173143	DEJONG DICK L & BETTY K	0.834	LOT 13 BLK 1 COUNTRY PLACE PH II 0.834 AC	114 COUNTRY DR	WAXAHACHIE	TX	75165	114 COUNTRY DR WAXAHACHIE TX 75165
173144	RUVALCABA MAYRA & GEORGE	0.821	LOT 14 BLK 1 COUNTRY PLACE PH II 0.821 AC	116 COUNTRY DR	WAXAHACHIE	TX	75165	116 COUNTRY DR WAXAHACHIE TX 75165
173145	LUJAN MICHAEL & TERESA	0.799	LOT 15 BLK 1 COUNTRY PLACE PH II 0.799 AC	118 COUNTRY DR	WAXAHACHIE	TX	75165	118 COUNTRY DR WAXAHACHIE TX 75185
173150	WILBURN MARY ELIZABETH	0.612	LOT 10 BLK 1 COUNTRY PLACE PH II 0.612 AC	106 COUNTRY DR	WAXAHACHIE	1X	75165	108 COUNTRY DR WAXAHACHIE TX 75165
173151	ARNOLD RICHARD C & JUDITH L	0.585	LOT 11 BLK 1 COUNTRY PLACE PH II 0.585 AC	110 COUNTRY DR	WAXAHACHIE	TX	75165	110 COUNTRY DR WAXAHACHIE TX 75165
178992	LUMPKINS STUART B JR ETAL	82,455	5 JB & A ADAMS & 83 J BILLINGSLEY & 108 C H BERNARD 82.455 ACRES	B121 SUNDALE CT	FT WORTH	TX	78123	FM 813 WAXAHACHIE TX 75165

RECEIVED JAN - 4 24





REDDING JIMMY R JR & LINDA S 117 COUNTRY DR WAXAHACHIE, TX 75165

The Waxahachie Planning & Zoning Commission will hold a Public Hearing on Tuesday, January 12, 2021 at 7:00 p.m. and the Waxahachie City Council will hold a Public Hearing on Tuesday, January 19, 2021 at 7:00 p.m. in the Council Chamber at the Waxahachie City Hall, 401 South Rogers Street, Waxahachie, Texas to consider the following:

 Request by Jesse Miller for a Specific Use Permit (SUP) for Accessory Building (Residential), Greater than or Equal to 700 SF use within a Single-Family Residential-2 zoning district located at 115 Country Drive (Property ID 173120) - Owner: JESSE LEE MILLER (ZDC-173-2020)

You received this notice because your property is within the area of notification as required by law. As an interested party you are welcome to make your views known by attending the hearings. If you cannot attend the hearings, you may express your views by filling in and returning the bottom portion of this notice. Please contact the Planning Department at (469) 309-4290 or via email: Planning@Waxahachie.com for additional information on this request.

Case Number: ZDC	C-173-2020	City Reference: 173121
5:00 P.M. on Wedne e-mailed to Planning	esday, January 6, 2021 to	. If you choose to respond, please return this form by ensure inclusion in the Agenda Packet. Forms can be ou may drop off/mail your form to City of Waxahachie, Waxahachie, TX 75165.
Comments:	SUPPORT	OPPOSE
Signature	Redding	1/4/21 Date
Jimmy Re	dding	117 Country Orive, Waxahachie,



AN ORDINANCE AUTHORIZING A SPECIFIC USE PERMIT (SUP) TO PERMIT A +700 SQUARE FOOT ACCESSORY STRUCTURE USE WITHIN A SINGLE FAMILY-2 (SF2) ZONING DISTRICT, LOCATED AT 115 COUNTRY DRIVE, PROPERTY ID 173120, BEING LOT 8, BLOCK 4, COUNTRY PLACE PHASE II, IN THE CITY OF WAXAHACHIE, ELLIS COUNTY, TEXAS, AND ORDERING THE CHANGING OF THE ZONING MAP THEREOF IN ACCORDANCE WITH SAID CHANGE.

BE IT ORDAINED BY THE CITY COUNCIL OF THE CITY OF WAXAHACHIE, TEXAS:

WHEREAS, the City Council of the City of Waxahachie having heretofore adopted a zoning ordinance and map showing the classification of the various property located within the city limits of said City; and

WHEREAS, the described property is classified in said ordinance and any amendments SF2; and

WHEREAS, a proper application for an SUP has been made in accordance with the zoning ordinances in the City of Waxahachie and said application has been assigned case number ZDC-173-2020. Said application having been referred to the Planning and Zoning (P&Z) Commission was recommended by the P&Z Commission for approval and the issuance thereof; and

WHEREAS, proper notification has been published for the time and in the manner as prescribed by the city ordinance of the City of Waxahachie for a public hearing thereon; and,

WHEREAS, a proper hearing was held as required by law and the Council having heard all arguments for and against said SUP;

NOW, THEREFORE, this property is rezoned from SF2 to SF2, with an SUP in order to permit an accessory structure exceeding 700 square feet on the following property: Lot 8, Block 4, Country Place Phase II, which is shown on Exhibit A, Site Layout Plan attached as Exhibit B, and the Elevation/Façade Plan attached as Exhibit C.

SPECIFIC USE PERMIT

Purpose and Intent

The purpose of this Ordinance is to provide the appropriate restrictions and development controls that ensure this Specific Use Permit is compatible with the surrounding development and zoning and to also ensure that the development complies with the City's Comprehensive Plan and Zoning Ordinance.

(11)

Specific Use Permit

FOR OPERATION OF A SPECIFIC USE PERMIT FOR A +700 SQUARE FOOT ACCESSORY STRUCTURE USE IN THE SINGLE FAMILY-2 (SF2) DISTRICT; the following standards and conditions are hereby established as part of this ordinance:

- The site plan shall conform as approved by the City Council under case number ZDC-173-2020.
- 2. The development shall adhere to the City Council approved in Exhibit A- Location Exhibit, Exhibit B Site Layout Plan, and Exhibit C Elevation/Façade Plan.
- 3. The applicant will need to obtain a building permit from the City of Waxahachie Building Inspections department prior to construction of the proposed structure.
- 4. A concrete drive that leads from the home to the accessory structure shall be provided by the applicant.
- 5. The development shall maintain compliance with all Federal, State and Local regulations; including, but not necessarily limited to, all applicable standards and regulations of the City of Waxahachie Municipal Code and City of Waxahachie Zoning Ordinance.
- 6. If approved, City Council reserves the right to review the Specific Use Permit at any point in the future, if needed.

Compliance

- It shall be unlawful for the owner, manager, or any person in charge of a business or other establishment to violate the conditions imposed by the City Council when a Specific Use Permit is granted, and the violation of those conditions could result in a citation being issued by the appropriate enforcement officers of the City of Waxahachie.
- 2. Furthermore, by this Ordinance, if the premises covered by this Specific Use Permit is vacated and/or ceases to operate for a period exceeding six months (6 months), a new Specific Use Permit shall be required to reestablish the use.
- 3. The Certificate of Occupancy shall note the existence of this Specific Use Permit by its number and title.

An emergency is declared to exist in that needed and approved improvements will be unnecessarily delayed if this ordinance is not effective upon passage and this ordinance is to be effective upon passage.

The zoning map of the City of Waxahachie is hereby authorized and directed to be demarked in accordance therewith.

PASSED, APPROVED AND ADOPTED on this 19th day of January, 2021.

(11)

	MAYOR	
ATTEST:		
City Secretary		



Exhibit B - Site Layout Plan

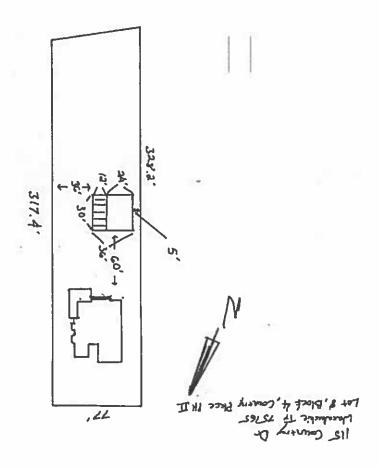

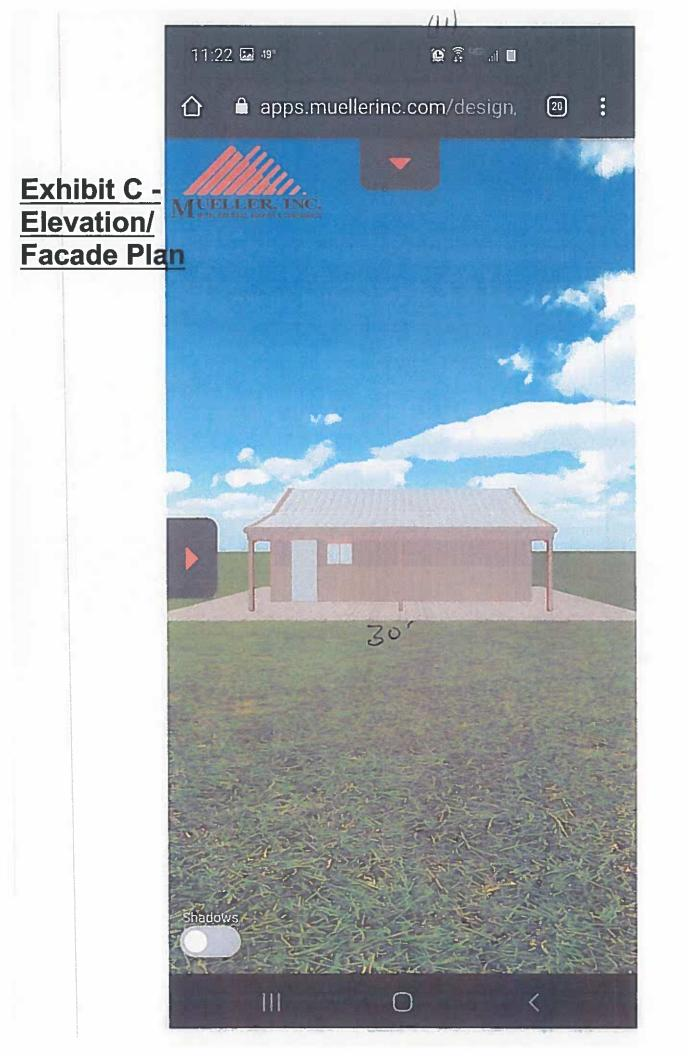



Exhibit C -Elevation/ Facade Plan









Planning & Zoning Department Zoning Staff Report

Case: ZDC-168-2020



MEETING DATE(S)

Planning & Zoning Commission:

January 12, 2021

City Council:

January 19, 2021

ACTION SINCE INITIAL STAFF REPORT

At the Planning & Zoning Commission meeting, held January 12, 2021, the Commission voted 6-0 to recommend approval of case number ZDC-168-2020, subject to staff comments.

CAPTION

Public Hearing on a request by Paul Nelson for a Specific Use Permit (SUP) for Accessory Building (Residential), Greater than or Equal to 700 SF use within a Planned Development-23-Single-Family Residential-1 zoning district located at 409 Lakewood Drive (Property ID 174631) - Owner: PAUL D & MELINDA A NELSON (ZDC-168-2020)

APPLICANT REQUEST

The applicant is requesting to construct a +700 sq. ft. (960 sq. ft.) accessory structure (detached garage) in the front of a single family property.

CASE INFORMATION

Applicant:

Paul and Melinda Nelson

Property Owner(s):

Paul and Melinda Nelson

Site Acreage:

0.374 acres

Current Zoning:

Planned Development-23-Single Family-1

Requested Zoning:

Planned Development-23-Single Family-1 with SUP

SUBJECT PROPERTY

General Location:

409 Lakewood Dr.

Parcel ID Number(s):

174631

Existing Use:

Single Family Residence

Development History:

N/A

Table 1: Adjoining Zoning & Uses

Direction	Zoning	Current Use	
North		Lake Waxahachie	
East	PD-23-SF1	Single Family Residences	
South	PD-23-SF1	Single Family Residences	
West	PD-23-SF1	Single Family Residences	

Future Land Use Plan:

Estate Residential


Comprehensive Plan:

This use is representative of traditional, single-family detached dwellings on large lots that are over one acre in size. This type of land is envisioned to primarily be located in the southern portion of the City and in the ETJ area south and west of Waxahachie.

Thoroughfare Plan:

The subject property is accessible via Lakewood Drive.

Site Image:



PLANNING ANALYSIS

Purpose of Request:

Due to enclosing an existing carport (attached to the home) to allow for more home square footage, the applicant is requesting to construct a +700 sq. ft. (960 sq. ft.) accessory structure (detached garage) in the front of a single family property located at 409 Lakewood Dr. Because of the home being located near the rear of the property, the detached garage structure is intended to be located in front of the single family home. Ellis County Appraisal District states that the primary structure on the property is 1,040 sq. ft. Per the City of Waxahachie Zoning Ordinance, an accessory structure that is equal to or greater than 700 square feet requires a SUP to be approved by City Council.

Proposed Use:

The applicant is requesting approval to construct a 40 ft. x24 ft. x 17 ft. tall (960 sq. ft.) accessory structure (detached garage). The applicant is proposing to construct the structure out of brick and

(12)

board and batten siding, and intends to use the garage structure to park all of the vehicles for the home. At the time of this report (1/14/2021), staff has yet to receive any correspondence from the surrounding neighbors.

Subject to approval of this application, an approved building permit will be required prior to the commencement of the construction. As part of the building permit review process, the Building Inspections department will ensure construction complies with all regulations.

PUBLIC NOTIFICATIONS

To comply with State law contained in Local Government Code Chapter 211 and the City's public hearing notice requirements, <u>11</u> notices were mailed to property owners within 200 feet of the request. In addition, a notice was published in the Waxahachie Sun and a sign was visibly posted at the property.

RECOMMENDATION

Based on the details provided in this Staff Report and the present status of the documents subject to the request, the Planning and Zoning Department recommends:

☐ Denial

☐ Approval, as presented.

Approval, per the following comments:

- 1. The applicant will need to obtain a building permit from the City of Waxahachie Building Inspections department prior to construction of the proposed structure.
- 2. A concrete driveway for the garage shall be provided by the applicant.

ATTACHED EXHIBITS

- 1. Ordinance
- 2. Letter of Request
- 3. Location Exhibit
- 4. Site Plan
- 5. Elevation/Façade Plan

APPLICANT REQUIREMENTS

1. If approved by City Council, applicant can apply for building permits from the Building and Community Services Department.

STAFF CONTACT INFORMATION

Prepared by:
Colby Collins
Senior Planner
ccollins@waxahachie.com

Reviewed by:
Shon Brooks, AICP
Director of Planning
sbrooks@waxahachie.com

(12)

November 23, 2020

City of Waxahachie
Attn: Planning Department
401 S. Rogers St.
Waxahachie, TX 75165

Re: 409 Lakewood Drive - Property Owner Consent / SUP Submittal

To Whom It May Concern,

I am the property owner at 409 Lakewood Drive. We are remodeling (under city issued permit) and have enclosed the current attached carport to expand the square footage of the home; therefore, we are wanting to build a detached four car garage on our property.

Please accept this letter as the property owner's consent.

Thank You,

Paul Nelson

pd-nelson@att.net Cell: 972-977-1772 リカ

ORDINANCE NO.	

AN ORDINANCE AUTHORIZING A SPECIFIC USE PERMIT (SUP) TO PERMIT A +700 SQUARE FOOT ACCESSORY STRUCTURE (DETACHED GARAGE) USE WITHIN A PLANNED DEVELOPMENT-23-SINGLE FAMILY-1 (PD-23-SF1) ZONING DISTRICT, LOCATED AT 409 LAKEWOOD DRIVE, PROPERTY ID 174631, BEING LOT E OF LAKESHORE ACRS-REV, IN THE CITY OF WAXAHACHIE, ELLIS COUNTY, TEXAS, AND ORDERING THE CHANGING OF THE ZONING MAP THEREOF IN ACCORDANCE WITH SAID CHANGE.

BE IT ORDAINED BY THE CITY COUNCIL OF THE CITY OF WAXAHACHIE, TEXAS:

WHEREAS, the City Council of the City of Waxahachie having heretofore adopted a zoning ordinance and map showing the classification of the various property located within the city limits of said City; and

WHEREAS, the described property is classified in said ordinance and any amendments PD-23-SF1; and

WHEREAS, a proper application for an SUP has been made in accordance with the zoning ordinances in the City of Waxahachie and said application has been assigned case number ZDC-168-2020. Said application having been referred to the Planning and Zoning (P&Z) Commission was recommended by the P&Z Commission for approval and the issuance thereof; and

WHEREAS, proper notification has been published for the time and in the manner as prescribed by the city ordinance of the City of Waxahachie for a public hearing thereon; and,

WHEREAS, a proper hearing was held as required by law and the Council having heard all arguments for and against said SUP;

NOW, THEREFORE, this property is rezoned from PD-23-SF1 to PD-23-SF1, with an SUP in order to permit an accessory structure (detached garage) exceeding 700 square feet on the following property: Lot E of Lakeshore Acrs-Rev, which is shown on Exhibit A, Site Layout Plan attached as Exhibit B, and the Elevation/Façade Plan attached as Exhibit C.

SPECIFIC USE PERMIT

Purpose and Intent

The purpose of this Ordinance is to provide the appropriate restrictions and development controls that ensure this Specific Use Permit is compatible with the surrounding development and zoning and to also ensure that the development complies with the City's Comprehensive Plan and Zoning Ordinance.

(13)

Specific Use Permit

FOR OPERATION OF A SPECIFIC USE PERMIT FOR A +700 SQUARE FOOT ACCESSORY STRUCTURE (DETACHED GARAGE) USE IN THE PLANNED DEVELOPMENT-23-SINGLE FAMILY-1 (PD-23-SF1) DISTRICT; the following standards and conditions are hereby established as part of this ordinance:

- 1. The site plan shall conform as approved by the City Council under case number ZDC-168-2020.
- 2. The development shall adhere to the City Council approved in Exhibit A- Location Exhibit, Exhibit B Site Layout Plan, and Exhibit C Elevation/Façade Plan.
- 3. The applicant will need to obtain a building permit from the City of Waxahachie Building Inspections department prior to construction of the proposed structure.
- 4. A concrete drive that leads from the home to the accessory structure shall be provided by the applicant.
- 5. The development shall maintain compliance with all Federal, State and Local regulations; including, but not necessarily limited to, all applicable standards and regulations of the City of Waxahachie Municipal Code and City of Waxahachie Zoning Ordinance.
- 6. If approved, City Council reserves the right to review the Specific Use Permit at any point in the future, if needed.

Compliance

- 1. It shall be unlawful for the owner, manager, or any person in charge of a business or other establishment to violate the conditions imposed by the City Council when a Specific Use Permit is granted, and the violation of those conditions could result in a citation being issued by the appropriate enforcement officers of the City of Waxahachie.
- 2. Furthermore, by this Ordinance, if the premises covered by this Specific Use Permit is vacated and/or ceases to operate for a period exceeding six months (6 months), a new Specific Use Permit shall be required to reestablish the use.
- 3. The Certificate of Occupancy shall note the existence of this Specific Use Permit by its number and title.

An emergency is declared to exist in that needed and approved improvements will be unnecessarily delayed if this ordinance is not effective upon passage and this ordinance is to be effective upon passage.

The zoning map of the City of Waxahachie is hereby authorized and directed to be demarked in accordance therewith.

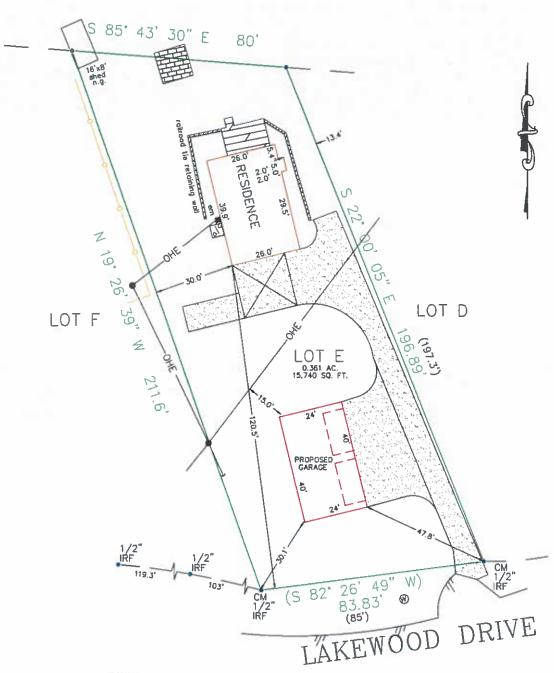
PASSED, APPROVED AND ADOPTED on this 19th day of January, 2021.

(13)

	MANOR	
	MAYOR	
ATTEST:		
City Secretary		

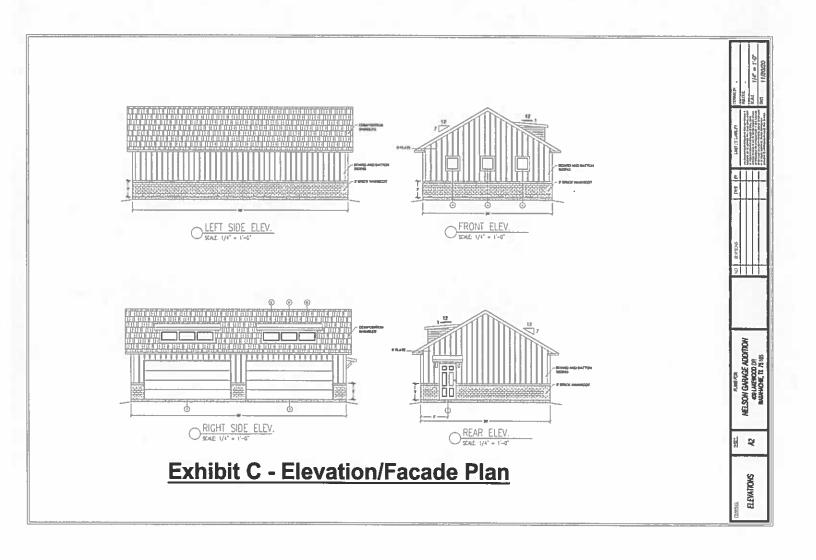


Exhibit B - Site Layout Plan



Address: 409 LAKEWOOD DRIVE

(13)



MONTCLAIR HEIGHTS DEVELOPMENT AGREEMENT

This Montclair Heights Development Agreement (this "<u>Agreement</u>") is entered into by and between the City of Waxahachie, Texas, a home-rule municipality (the "<u>City</u>") and Montclair Waxahachie Development, LLC, a Texas limited liability company (the "<u>Developer</u>") (each individually, a "<u>Party</u>," and collectively, the "<u>Parties</u>"), to be effective on the Effective Date.

SECTION 1 RECITALS

WHEREAS, certain capitalized terms used in these recitals are defined in Section 2;

WHEREAS, the Developer will develop approximately 188.455 acres of real property, described by metes and bounds in **Exhibit A** and depicted in **Exhibit B** (the "Property");

WHEREAS, a 150.5 acre portion of the Property (the "Annexed Property") is located within the extraterritorial jurisdiction of the City (the "ETJ") and a 37.96 acre portion of the Property is located within the municipal boundaries of the City (the "City Property");

WHEREAS, as generally described and depicted on the Concept Plan, the Developer intends to develop the Property as a mixed use community including single-family lots of various sizes, cottage homes, and other commercial uses over multiple phases and is to be known and referred as "Montclair Heights" (the "Project");

WHEREAS, the Annexed Property is located within the certificated area of the Sardis Lone Elm Water Supply Corporation ("Sardis") water CCN;

WHEREAS, (i) the City Property, which includes 22.7 acres of the property on which the commercial development will occur (the "Commercial Property") and approximately 15.24 acres to be developed into approximately 45 residential lots, is located within the certificated area of the City's water CCN and the City's wastewater CCN;

WHEREAS, the Annexed Property is not located in the wastewater CCN of any provider, and it is the intention of the parties that the City provide the Property with wastewater service;

WHEREAS, Developer anticipates commencing development of the Project upon: (i) the execution of this Agreement, (ii) the annexation of the Annexed Property into the City's municipal boundaries, (iii) the approval of a planned development zoning designation for the Property that is substantially consistent with the Development Standards and the Concept Plan as provided in Section 7.4(b) hereof, and (iv) creation of the PID by the City;

WHEREAS, the Parties desire and intend that Developer will design, construct, install, and/or make financial contributions toward the Authorized Improvements, and that Developer's costs incurred therewith will be financed or reimbursed through multiple sources, including PID Bond Proceeds, Assessments and Impact Fee Credits;

WHEREAS, the Parties desire and intend for the design, construction, and installation of the Authorized Improvements to occur in a phased manner over the Term of this Agreement and

that Developer will dedicate to and the City will accept the Authorized Improvements for public use and maintenance, subject to the City's approval of the plans and inspection of the Authorized Improvements in accordance with this Agreement and the City Regulations;

WHEREAS, as it relates to the Property, Developer estimates that the total costs of the Authorized Improvements necessary for development will be \$24,260,431 (as more particularly described on Exhibit D);

WHEREAS, in consideration of Developer's agreements contained herein and upon the creation of the PID, the City intends to exercise its powers under the PID Act to provide financing arrangements that will enable Developer, in accordance with the procedures and requirements of the PID Act and this Agreement, to: (a) be reimbursed for all or a portion of the PID Projects using the PID Bond Proceeds; and/or (b) be reimbursed for all or a portion of the PID Projects, the source of which reimbursement will be installment payments from Assessments on the Property, provided that such reimbursements shall be subordinate to the payment of PID Bonds, if issued, Administrative Expenses, and any amounts owed to the City by Developer in connection with the PID;

WHEREAS, the City, subject to the consent and approval of the City Council, the satisfaction of all conditions for PID Bond issuance, Developer's substantial compliance with this Agreement, and in accordance with the terms of this Agreement and all legal requirements, including but not limited to the Indenture, shall use good faith efforts to: (i) adopt a Service and Assessment Plan; (ii) adopt one or more Assessment Ordinances (to reimburse Developer for all or a portion of the PID Projects Cost and the costs associated with the administration of the PID and the issuance of the PID Bonds, and for repayment of PID Bonds); and (iii) issue, in one or more series, up to \$10,000,000, in the principal amount of PID Bonds for the purpose of financing the PID Projects in accordance with the Service and Assessment Plan and reimbursing Developer for certain associated costs as described herein;

WHEREAS, to the extent funds must be advanced by the City to pay for any costs associated with the creation of the PID, the issuance of PID Bonds, or the preparation of documentation related thereto, including any costs incurred by the City and its consultants and advisors (excluding the fees associated with closing the PID Bonds and paid from PID Bond Proceeds), Developer shall be responsible for advancing such funds and shall have a right to reimbursement for the funds advanced from the PID Bond Proceeds and Assessments, and the City will not be responsible for such reimbursement or the payment of any such costs from any other sources of funds; and

WHEREAS, unless expressly set forth to the contrary in this Agreement, the Parties intend this Agreement to supersede City Regulations only to the extent that City Regulations directly conflict with the terms of this Agreement.

NOW, THEREFORE, in consideration of the mutual covenants contained herein, the Parties hereby agree as follows:

SECTION 2 DEFINITIONS

Certain terms used in this Agreement are defined in this <u>Section 2</u>. Other terms used in this Agreement are defined in the recitals or in other sections of this Agreement. Unless the context requires otherwise, the following terms shall have the meanings hereinafter set forth:

<u>Administrative Expenses</u> means reasonable expenses incurred by the City and Developer in the establishment, administration, and operation of the PID.

Administrator means an employee, consultant, or designee of the City who shall have the responsibilities provided in the Service and Assessment Plan, an Indenture, or any other agreement or document approved by the City related to the duties and responsibilities for the administration of the PID.

Assessment(s) means the special assessments levied on the Property, under an Assessment Ordinance to reimburse Developer for the PID Projects as set forth in the Service and Assessment Plan, as well as payment of Administrative Expenses and repayment of the PID Bonds and the costs associated with the issuance of the PID Bonds.

Assessment Ordinance means an ordinance approved by the City Council under the PID Act establishing one or more Assessment(s).

Authorized Improvements means the PID Projects and all other on- and off-site public water, sewer, drainage, and roadway facilities, along with other public improvements, such as landscaping and screening, that benefit the Property, are to be constructed by Developer, are identified on **Exhibit D**, and for which the Parties intend Developer will be fully or partially reimbursed pursuant to the terms of this Agreement. The Authorized Improvements specifically exclude the Sardis Water Improvements.

<u>Authorized Improvements Cost</u> means the actual costs of design, engineering, construction, acquisition, and inspection of the Authorized Improvements and all costs related in any manner to the Authorized Improvements.

Bond Ordinance means an ordinance adopted by the City Council that authorizes and approves the issuance and sale of the PID Bonds.

<u>Budgeted Cost</u> means, with respect to any given Authorized Improvement, the estimated cost of the improvement as set forth by phase in <u>Exhibit D</u>.

<u>Capital Improvement(s)</u> shall have the meaning provided in Chapter 395, Texas Local Government Code.

<u>Capital Improvement Costs</u> means any construction, contributions, or dedications of Capital Improvements, including actual costs of design, engineering, construction, acquisition, and inspection, and all costs related in any manner to the Capital Improvement.

<u>Capital Improvements Plan ("CIP")</u> means all capital improvements plan(s) duly adopted by the City under Chapter 395, Texas Local Government Code, as may be updated or amended from time to time.

<u>Certificate of Convenience and Necessity ("CCN")</u> means a certificate of that name issued by the PUC or its predecessor or successor agency pursuant to Chapter 13, Texas Water Code.

Chapter 245 means Chapter 245, Texas Local Government Code.

<u>Chapter 395</u> means Chapter 395, Texas Local Government Code.

<u>City Code</u> means the Code of Ordinances, City of Waxahachie, Texas.

City Council means the governing body of the City.

<u>City Manager</u> means the current or acting City Manager of the City, or a person designated to act on behalf of that individual if the designation is in writing and signed by the current or acting City Manager.

City Regulations means the City's applicable development regulations in effect on the Effective Date, including without limitation City Code provisions, ordinances (including, without limitation, park dedication fees), design standards (including, without limitation, pavement thickness), and other policies duly adopted by the City; provided, however, that as it relates to Public Infrastructure for any given phase of the Project, the applicable construction standards (including, without limitation, uniform building codes) shall be those that the City has duly adopted at the time of the filing of an application for a preliminary plat for that phase unless construction has not commenced within two years of approval of such preliminary plat in which case the construction standards shall be those that the City has duly adopted at the time that construction commences. The term does not include Impact Fees, which shall be assessed on the Property in accordance with this Agreement.

<u>City Water Improvements</u> means those water facilities necessary to provide the City Property within the City's water CCN with treated water service and that will be conveyed to, and owned and operated by, the City.

<u>Concept Plan</u> means the intended conceptual plan for the development of the Project as depicted on **Exhibit C**.

<u>Collector Road</u> means the road identified as "80 Foot Secondary Thoroughfare (D)" on the Concept Plan.

<u>Developer Continuing Disclosure Agreement</u> means any continuing disclosure agreement of Developer executed contemporaneously with the issuance and sale of PID Bonds.

<u>Development Standards</u> means the design specifications and construction standards permitted or imposed by this Agreement, including without limitation the standards set forth in **Exhibit F** and applicable City Regulations.

UH)

Effective Date means the effective date of this Agreement, which shall be the date upon which all Parties have fully executed and delivered this Agreement.

End User means any tenant, user, or owner of a Fully Developed and Improved Lot, but excluding the HOA.

<u>Fully Developed and Improved Lot</u> means any privately-owned lot in the Project, regardless of proposed use, intended to be served by the Authorized Improvements and for which a plat has been approved by the City and recorded in the Real Property Records of Ellis County.

<u>HOA</u> means the Montclair Heights Homeowners Association, which shall privately function as a homeowners association for the Project, or such similar name as may be available with Texas Secretary of State, and its successors.

Home Buyer Disclosure Program means the disclosure program, administered by the Administrator, as set forth in a document in the form of Exhibit G or another form agreed to by the Parties, that establishes a mechanism to disclose to each End User the terms and conditions under which their lot is burdened by the PID.

Impact Fees means those fees assessed and charged against the Project in accordance with Chapter 395 and as defined therein.

<u>Impact Fee Credits</u> means credits against Impact Fees otherwise due from the Project to offset Capital Improvements Costs.

Improvement Account of the Project Fund ("IAPF") means the construction fund account created under the Indenture, funded by the PID Bond Proceeds, and used to pay or reimburse for certain portions of the construction or acquisition of the PID Projects.

<u>Indenture</u> means a trust indenture by and between the City and a trustee bank under which PID Bonds are issued and funds are held and disbursed.

Landowner Agreement means an agreement, which may or may not be part of a PID Reimbursement Agreement, by and between the City and the owner(s) of the Property consenting to the creation of the PID, the levy of the Assessments, and undertaking certain other obligations relating to providing notice to subsequent owners of all or a portion of the Property, including a Declaration of Covenants, Conditions, and Restrictions and the Homebuyer Education Program.

Mayor means the Mayor of the City.

Non-Benefited Property means parcels or lots that accrue no special benefit from the PID Projects, including but not limited to property encumbered with a public utility easement that restricts the use of such property to such easement.

Notice means any notice required or contemplated by this Agreement (or otherwise given in connection with this Agreement).

<u>PID</u> means each of the Montclair Heights Public Improvement District for which the City agrees to exert good faith efforts to create for the benefit of the Project pursuant to the PID Act and this Agreement.

PID Act means Chapter 372, Texas Local Government Code, as amended.

<u>PID Bonds</u> means assessment revenue bonds, but not Refunding Bonds, issued by the City pursuant to the PID Act to finance the PID Projects.

PID Bond Proceeds means the funds generated from the sale of the PID Bonds.

<u>PID Documents</u> means, collectively, the PID Resolution, the SAP, and the Assessment Ordinance(s).

<u>PID Projects</u> means all City Water Improvements, wastewater/sewer, drainage, roadway, and other improvements allowable under the PID Act and benefitting and necessary to serve the Project, identified in the PID Documents and outlined in <u>Exhibit D</u>. PID Projects does not include the Sardis Water Improvements.

<u>PID Projects Cost</u> means the actual cost of design, engineering, construction (including construction management), acquisition, and/or inspection of the PID Projects, along with Administrative Expenses associated with the PID.

<u>PID Reimbursement Agreement</u> means an agreement by and between the City and Developer by which the Parties establish the terms by which Developer may obtain reimbursements for PID Projects through the PID Bond Proceeds or Assessments.

<u>PID Resolution</u> means the resolution and improvement order adopted by the Council creating the PID pursuant to Section 372.010 of the PID Act and approving the advisability of the Authorized Improvements.

<u>Private Improvements</u> means the improvements and amenities Developer shall cause to be constructed, as more particularly discussed in <u>Section 7.2</u>.

<u>Public Infrastructure</u> means all water, wastewater/sewer, detention and drainage, roadway, park and trail, and other infrastructure necessary to serve the full development of the Project and/or to be constructed and dedicated to the City under this Agreement. The term includes the PID Projects.

<u>PUC</u> means the Texas Public Utility Commission.

Real Property Records means the official land recordings of the Ellis County Clerk's Office.

Refunding Bonds means bonds issued pursuant to Section 372.027 of the PID Act.

<u>Sardis Water Improvements</u> shall mean those water facilities necessary to provide the Property within the Sardis CCN with treated water service and that will be conveyed to, and owned and operated by, Sardis.

Service and Assessment Plan ("SAP") means the SAP for the PID, to be adopted and amended annually, if needed, by the City Council pursuant to the PID Act for the purpose of assessing allocated costs against portions of the Project located within the boundaries of the PID having terms, provisions, and findings approved by the City, as required by this Agreement.

TCEQ means the Texas Commission of Environmental Quality.

SECTION 3 PUBLIC IMPROVEMENT DISTRICTS

- 3.1 Creation of the PID; Levy of Assessments. The City shall use good faith efforts to initiate and approve all necessary documents and ordinances, including without limitation the PID Documents, required to effectuate this Agreement, to create the PID, and to levy the Assessments. The Assessments shall be levied: (i) on a phase-by-phase basis against the applicable phase(s) benefitted by the applicable portion of the PID Projects for which the applicable series of the PID Bonds are issued, and (ii) prior to the sale of any lot to an End User. The Parties will cooperate, in good faith, to select a mutually agreeable SAP Consultant and the City will approve the SAP on a date subsequent to the date hereof, which shall include the PID Projects and provide for the levy of the Assessments on the Property. Promptly following preparation and approval of a preliminary SAP acceptable to the Parties and subject to the City Council making findings that the PID Projects confer a special benefit on the Property, the City Council shall consider an Assessment Ordinance.
- Acceptance of Assessments and Recordation of Covenants Running with the Land. Following the levy of the Assessment applicable to a particular phase of the Project, Developer shall: (a) approve and accept in writing the levy of the Assessment(s) on all land owned by Developer; (b) approve and accept in writing the Home Buyer Disclosure Program related to such phase; and (c) cause covenants running with the land to be recorded against the portion of the Property within the applicable phase that will bind any and all current and successor developers and owners of all or any part of such phase of the Project to: (i) pay the Assessments, with applicable interest and penalties thereon, as and when due and payable hereunder and that the purchasers of such land take their title subject to and expressly assume the terms and provisions of such assessments and the liens created thereby; and (ii) comply with the Home Buyer Disclosure Program. The covenants required to be recorded under this paragraph shall be recorded substantially contemporaneously with the recordation of the plat of the applicable phase.

SECTION 4 PID BONDS

4.1 <u>PID Bond Issuance</u>. Developer may request issuance of PID Bonds by filing with the City a list of the PID Projects to be funded or acquired with the PID Bond Proceeds and the estimated or actual costs of such PID Projects. Prior to the City undertaking any preparations for the sale of PID Bonds: (i) the City Council shall have approved and adopted the PID Documents; (ii) the City shall have reviewed and approved the Home Buyer Disclosure Program and the Landowner Agreement; and (iii) owner(s) of the portion of the Property relating to the issuance of PID Bonds shall have executed a Landowner Agreement. The subsequent issuance of any series of PID Bonds is further subject to all of the following conditions:

- (a) The City has evaluated and determined that there will not be substantial negative impact on the City's creditworthiness, bond rating, access to or cost of capital, or potential for liability.
- (b) The City has determined that the PID Bonds assessment level, structure, terms, conditions and timing of the issuance of the PID Bonds are reasonable for the PID Projects Cost to be financed and that there is sufficient security for the PID Bonds to be creditworthy.
- (c) All costs incurred by the City that are associated with the administration of the PID shall be paid out of special assessment revenue levied against property within the PID. City administration costs shall include those associated with continuing disclosure, compliance with federal tax law, agent fees, staff time, regulatory reporting and legal and financial reporting requirements.
- (d) The Service and Assessment Plan and the Assessment Ordinance levying assessments on all or any portion of the Property benefitted by PID Projects provide for amounts sufficient to pay all costs related to such PID Bonds.
- (e) The City has formed and utilized its own financing team including, but not limited to, bond counsel, financial advisor, Administrator, and underwriters related to the issuance of PID Bonds and bond financing proceedings.
- (f) The City has chosen and utilized its own continuing disclosure consultant and arbitrage rebate consultant. Any and all costs incurred by these activities will be included in City administration costs recouped from special assessments. The continuing disclosure will be divided into City disclosure and Developer disclosure, and the City will not be responsible or liable for Developer disclosure, but the City's disclosures professional will be used for both disclosures.
- (g) The aggregate principal amount of PID Bonds issued and to be issued shall not exceed \$10,000,000.
- (h) The PID Bonds shall be in an amount estimated to be sufficient to fund the PID Projects or portions thereof for which such PID Bonds are being issued.
- (i) Approval by the Texas Attorney General of the PID Bonds and registration of the PID Bonds by the Comptroller of Public Accounts of the State of Texas.
- (j) The Developer is current on all taxes, assessments, fees and obligations to the City including without limitation payment of Assessments.
- (k) The Developer is not in default under this Agreement or, with respect to the Property, any other agreement to which Developer and the City are parties.
- (1) No outstanding PID Bonds are in default and no reserve funds established for outstanding PID Bonds have been drawn upon that have not been replenished.

(H)

- (m) The Administrator has certified that the specified portions of the PID Projects Cost to be paid from the proceeds of the PID Bonds are eligible to be paid with the proceeds of such PID Bonds.
- (n) The PID Projects to be financed by the PID Bonds have been or will be constructed according to the approved Development Standards imposed by this Agreement including any applicable City Regulations not superseded by this Agreement.
- (o) The City has determined that the amount of proposed PID assessments and the structure, terms, conditions and timing of the issuance of the PID Bonds are reasonable for the project costs to be financed and the degree of development activity within the PID, and that there is sufficient security for the PID Bonds to be creditworthy.
- (p) The maximum maturity for PID Bonds shall not exceed 30 years from the date of delivery thereof.
- (q) The PID Bonds meet all regulatory and legal requirements applicable to the issuance of the PID Bonds.
- (r) Unless otherwise agreed by the City, the PID Bonds shall be sold and may be transferred or assigned only in compliance with applicable securities laws and in minimum denominations of \$25,000 or integral multiples of \$1,000 in excess thereof.
- (s) The Developer agrees to provide periodic information and notices of material events regarding the Developer and the Developer's development within the PID in accordance with Securities and Exchange Commission Rule 15c2-12 and any continuing disclosure agreements executed by the Developer in connection with the issuance of PID Bonds.
- (t) In the issuance of any Refunding Bonds, the amount of assessment necessary to pay the Refunding Bonds shall not exceed the amount of the assessments that were levied to pay the PID Bonds that are being refunded.
- (u) The estimated tax equivalent assessment rate for the Assessment levy shall be less than \$0.3100 per \$100.00 taxable assessed valuation.
- (v) Unless otherwise set forth in this section, a minimum value to lien ratio of 2:1 for PID Bonds; provided that any receivables due under any PID Reimbursement Agreement may be sold or assigned in accordance with this Agreement.
- (w) The Developer and the City shall have entered into a PID Reimbursement Agreement that provides for the Developer's construction of certain PID Projects and the City's reimbursement to the Developer of certain PID Projects.
- 4.2 <u>Disclosure Information</u>. Prior to the issuance of PID Bonds by the City, Developer shall provide all relevant information, including financial information that is reasonably necessary in order to provide potential bond investors with a true and accurate offering document for any PID Bonds. Developer shall, at the time of providing such information, agree, represent, and warrant that the information provided for inclusion in a disclosure document for an issue of PID

Bonds does not, to Developer's actual knowledge, contain any untrue statement of a material fact or omit any statement of material fact required to be stated therein or necessary to make the statements made therein, in light of the circumstances under which they were made, not misleading, and Developer further shall provide a certification to such effect as of the date of the closing of any PID Bonds.

4.3 Qualified Tax-Exempt Status.

Generally. In any calendar year in which PID Bonds are issued, Developer agrees to pay the City its actual additional costs ("Additional Costs") the City may incur in the issuance of its own public securities or obligations on its own taxing power of municipal revenues (the "City Obligations"), as described in this section, if the City Obligations are deemed not to qualify for the designation of qualified tax-exempt obligations ("OTEO"), as defined in section 265(b)(3) of the Internal Revenue Code ("IRC") as amended, as a result of the issuance of PID Bonds by the City in any given year. The City agrees to deposit all funds for the payment of such Additional Costs received under this section into a segregated account of the City, and such funds shall remain separate and apart from all other funds and accounts of the City until December 31 of the calendar year in which the PID Bonds are issued, at which time the City is authorized to utilize such funds for any purpose permitted by law. On or before January 15th of the following calendar year, the final Additional Costs shall be calculated. By January 31st of such year, any funds in excess of the final Additional Costs that remain in such segregated account on December 31st of the preceding calendar year shall be refunded to the developers or owner and any deficiencies in the estimated Additional Costs paid to the City by any developer or owner shall be remitted to the City by the respective developer or owner.

(b) <u>Issuance of PID Bonds prior to City Obligations</u>.

- Obligations, the City, with assistance from its financial advisor ("Financial Advisor"), shall estimate the Additional Costs based on the market conditions as they exist approximately 30 days prior to the date of the pricing of the PID Bonds (the "Estimated Costs"). The Estimated Costs are an estimate of the increased cost to the City to issue its City Obligations as non-QTEO. Promptly following the determination of the Estimated Costs, the City shall provide a written invoice to Developer in an amount less than or equal to the Estimated Costs. Developer, in turn, shall remunerate to the City the amount shown on said invoice on or before the earlier of: (i) 15 business days after the date of said invoice, or (ii) 5 business days prior to pricing the PID Bonds. The City shall not be required to price or sell any series of PID Bonds until Developer has paid the invoice of Estimated Costs related to the PID Bonds then being issued.
- (2) Upon the City's approval of the City Obligations, the Financial Advisor shall calculate the Additional Costs to the City of issuing its City Obligations as non-QTEO. The City will, within 5 business days of the issuance of the City Obligations, provide written notice to Developer of the amount of the Additional Costs. In the event the Additional Costs are less than the Estimated Costs, the City will refund to Developer the difference between the Additional Costs and the Estimated Costs within 15 business days of the date of the City's notice to Developer required under this paragraph. If the Additional Costs are more than the Estimated Costs, Developer will pay to the City the difference between the Additional Costs and

the Estimated Costs within 15 business days of the date of the City's notice required under this paragraph. If Developer does not pay the City the difference between the Additional Costs and the Estimated Costs within 15 business days of the date of the City's notice required under this paragraph, Developer shall not be paid any reimbursement amounts under any PID Reimbursement Agreement(s) related to the Project until such payment of Additional Costs is made in full.

(c) <u>Issuance of City Obligations prior to PID Bonds.</u>

- (1) In the event the City issues City Obligations prior to the issuance of PID Bonds, the City, with assistance from the Financial Advisor, shall calculate the Estimated Costs based on the market conditions as they exist 20 days prior to the date of the pricing of the City Obligations. Promptly following the determination of the Estimated Costs, the City shall provide a written invoice to Developer: (1) in an amount less than or equal to the Estimated Costs, and (2) that includes the pricing date for such City Obligations. The Developer, in turn, shall remunerate to the City the amount shown on said invoice at least fifteen (15) days prior to the pricing date indicated on the invoice. If Developer fails to pay the Estimated Costs as required under this paragraph, the City, at its option, may elect to designate the City Obligations as QTEO, and the City shall not be required to issue any PID Bonds in such calendar year.
- (2) Upon the City's approval of the City Obligations, the Financial Advisor shall calculate the Additional Costs to the City of issuing non-QTEO City Obligations. The City will, within 5 business days of the issuance of the City Obligations, provide written notice to Developer of the Additional Costs. In the event the Additional Costs are less than the Estimated Costs, the City will refund to Developer the difference between the Additional Costs and the Estimated Costs within fifteen (15) business days of the date of the City's notice to Developer. If the Additional Costs are more than the Estimated Costs, Developer will pay to the City the difference between the Additional Costs and the Estimated Costs within 15 business days of the date of the City's notice. If Developer does not pay to the City the difference between the Additional Costs and the Estimated Costs as required under this paragraph, then Developer shall not be paid any reimbursement amounts under any PID Reimbursement Agreement(s) related to the Project until such payment of Additional Costs is made in full.
- (d) To the extent any developer(s) or property owner(s) (including Developer, as applicable) has (have) paid Additional Costs for any particular calendar year, any such Additional Costs paid subsequently by a developer or property owner (including Developer, as applicable) to the City applicable to the same calendar year shall be reimbursed by the City to the developer(s) or property owner(s) (including Developer, as applicable) as necessary so as to put all developers and property owners (including Developer, if applicable) so paying for the same calendar year in the proportion set forth in subsection (e), below, said reimbursement to be made by the City within 15 business days after its receipt of such subsequent payments of such Additional Costs.
- (e) The City shall charge Additional Costs attributable to any other developer or property owner on whose behalf the City has issued debt in the same manner as described in this section, and Developer shall only be liable for its portion of the Additional Costs under this provision, and if any Additional Costs in excess of Developer's portion has already been paid to the City under this provision, then such excess of Additional Costs shall be reimbursed to

Developer. The portion owed by Developer shall be determined by dividing the total proceeds from any debt issued on behalf of Developer in such calendar year by the total proceeds from any debt issued by the City for the benefit of all developers (including Developer) in such calendar year.

4.4 Tax Certificate. If, in connection with the issuance of the PID Bonds, the City is required to deliver a certificate as to tax exemption (a "Tax Certificate") to satisfy requirements of the IRC, Developer agrees to provide, or cause to be provided, such facts and estimates as the City reasonably considers necessary to enable it to execute and deliver its Tax Certificate. Developer represents that such facts and estimates will be based on its reasonable expectations on the date of issuance of the PID Bonds and will be, to the best of the knowledge of the officers of Developer providing such facts and estimates, true, correct and complete as of such date. To the extent that it exercises control or direction over the use or investment of the PID Bond Proceeds, including, but not limited to, the use of the PID Projects, Developer further agrees that it will not knowingly make, or permit to be made, any use or investment of such funds that would cause any of the covenants or agreements of the City contained in a Tax Certificate to be violated or that would otherwise have an adverse effect on the tax-exempt status of the interest payable on the PID Bonds for federal income tax purposes.

SECTION 5 AUTHORIZED IMPROVEMENTS

Improvements. The Authorized Improvements and Authorized Improvements Cost are subject to change as may be agreed upon by Developer and the City and, if changed, shall be updated by the Developer and the City consistent with the Service and Assessment Plan and the PID Act. All approved plats within the Project shall include those Authorized Improvements located therein and the respective Authorized Improvements Cost shall be finalized at the time the applicable plat is approved by the City Council or other appropriate City commission. The Developer shall include any updated Budgeted Cost(s) with each plat application, which shall be submitted to the City Council for consideration and approval concurrently with the submission of each plat. Upon approval by the City Council or other appropriate City commission of any such updated Budgeted Cost(s), this Agreement shall be deemed amended to include such approved updated Budgeted Cost(s) in Exhibit D. The Budgeted Cost, Authorized Improvements Cost, and the timetable for installation of the Authorized Improvements will be reviewed at least annually by the Parties in an annual update of the Service and Assessment Plan adopted and approved by the City.

5.2 <u>Construction, Ownership, and Transfer of Authorized Improvements.</u>

- (a) <u>Contract Specifications</u>. Developer's engineers shall prepare, or cause the preparation of, and provide the City with contract specifications and necessary related documents for the Authorized Improvements.
- (b) <u>Construction Standards</u>, <u>Inspections and Fees</u>. Except as otherwise expressly set forth in this Agreement, the Authorized Improvements and all other Public Infrastructure required for the development of the Property shall be constructed and inspected, and all applicable fees, including but not limited to Impact Fees (subject to the terms hereof and any applicable credits), permit fees, and inspection fees, shall be paid by Developer, in accordance

with this Agreement, the City Regulations, and any other governing body or entity with jurisdiction over the Authorized Improvements.

- (c) <u>Contract Letting</u>. The Parties understand that construction of the Authorized Improvements to be funded through Assessments are legally exempt from competitive bidding requirements pursuant to the Texas Local Government Code. As of the Effective Date, the construction contracts for the construction of Authorized Improvements have not been awarded and contract prices have not yet been determined. Before entering into any construction contract for the construction of all or any part of the Authorized Improvements, Developer's engineers shall prepare, or cause the preparation of, and submit to the City all contract specifications and necessary related documents, including the contract proposal showing the negotiated total contract price and scope of work, for the construction of any portion of the Authorized Improvements that have not been awarded.
- (d) Ownership. Except for the Sardis Water Improvements, all of the Authorized Improvements and Public Infrastructure shall be owned by the City upon acceptance of them by the City. Developer agrees to take any action reasonably required by the City to transfer, convey, or otherwise dedicate or ensure the dedication of land, right-of-way, or easements for the Authorized Improvements and Public Infrastructure to the City for public use. PID Bond Proceeds and/or the proceeds from PID Assessments will be used in part to reimburse Developer for PID Projects Cost related to the PID Projects and, in the event PID Bond Proceeds and/or proceeds from PID Assessments are not available at the time that all or a portion of the PID Projects are substantially complete and the City is ready to accept said PID Projects or portion thereof, PID Bond Proceeds and/or proceeds from PID Assessments, once available, will be used to reimburse Developer in accordance with this Agreement and as otherwise agreed to by the Parties for said PID Projects Cost following acceptance by the City.

5.3 Operation and Maintenance.

- (a) Upon inspection, approval, and acceptance of the Authorized Improvements or any portion thereof, the City shall maintain and operate the accepted public infrastructure and provide retail sewer service to the Property. It is the intention that (i) any Sardis Water Improvements shall be conveyed to Sardis upon completion and shall thereafter be owned and maintained by Sardis, which shall provide the Annexed Property with treated water service and (ii) any City Water Improvements shall be conveyed to the City upon completion and shall thereafter be owned and maintained by City, which shall provide the City Property with treated water service.
- (b) Upon final inspection, approval, and acceptance of the roadway Authorized Improvements required under this Agreement or any portion thereof, the City shall maintain and operate the public roadways and related drainage improvements.
- (c) The HOA shall maintain and operate any open spaces, nature trails, amenity center, common areas, landscaping, screening walls, development signage, and any other common improvements or appurtenances within the Property that are not maintained or operated by the City, including without limitation such facilities financed by the PID.



5.4 Wastewater/Sanitary Sewer Facilities.

- (a) <u>Developer's General Obligations</u>. Developer is responsible for the design, installation, and construction of all wastewater/sanitary sewer improvements necessary to serve the Property. The design of all wastewater/sanitary sewer improvements shall be approved by the City in advance of the construction of same. Subject to the City's obligations under <u>Section 7.16</u>, Developer shall be responsible for the acquisition of any easements and other property acquisitions necessary for wastewater/sewer facilities (the size and extent of each such easement or other property interest to be approved by the City) for all development. The locations of said easements or other property interests shall be approved by the City's engineer or his or her agent as part of the platting process. The costs of obtaining such easements may be included in the applicable PID Projects Cost to be reimbursed to the Developer through the PID.
- (b) <u>Timing of General Obligations</u>. Except as otherwise provided herein, Developer shall complete in a good and workmanlike manner all wastewater/sanitary sewer improvements necessary to serve each phase of the Project prior to the recordation of the plat covering such phase.

5.5 Wastewater Services.

- (a) The City represents and confirms that it currently has and reasonably expects to continue to have the capacity to provide to the Property continuous and adequate retail wastewater service at times and in capacities sufficient to meet the service demands of the Project as it is developed.
- (b) Upon acceptance by the City of the wastewater facilities described herein, the City shall operate or cause to be operated said wastewater facilities serving the Project and use them to provide service to all customers within the Project at the same rates as similar projects located within the City. Upon acceptance by the City, the City shall at all times maintain said wastewater facilities, or cause the same to be maintained, in good condition and working order in compliance with all applicable laws and ordinances and all applicable regulations, rules, policies, standards, and orders of any governmental entity with jurisdiction over same.

5.6 Water Facilities.

- (a) <u>Developer's General Obligations</u>. Developer is responsible for design, installation, and construction of all water improvements necessary to serve the Property, including the City Water Improvements and the Sardis Water Improvements. The Developer shall be responsible for the acquisition of any easements and other property acquisitions necessary for water facilities for all development upon and within the Property. To the extent such water improvements are Sardis Water Improvements, the costs shall not be included in the PID Projects Cost to be reimbursed to the Developer.
- (b) <u>Timing of General Obligations</u>. Except as otherwise provided herein, Developer shall complete in a good and workmanlike manner all water facility improvements necessary to serve each phase of the Project prior to the recordation of the plat covering such phase.

(H)

(c) <u>City Water Improvements and City Water CCN</u>. The City Property currently lies within the City's Water CCN. The City and the Developer agree that the City shall serve the City Property with retail water service, and the City Water Improvements shall constitute a portion of the PID Projects and shall be dedicated to and maintained by the City.

5.7 Roadway Facilities and Drainage Improvements.

- (a) <u>Developer's General Obligations</u>. Developer is responsible for the design, installation, and construction of all roadway facilities required to serve the Property. The design of all roadway improvements shall be approved by the City in advance of the construction of same.
- (b) <u>Timing of General Obligations</u>. Prior to the recordation of any plat for any phase of the Project, Developer shall complete, in a good and workmanlike manner, construction of all roadway facilities and related improvements necessary to serve such phase in accordance with construction plans approved by the City. Thereafter, the roads shall be conveyed to the City for ownership and maintenance.
- (c) <u>Drainage/Detention Infrastructure</u>. Developer shall have full responsibility for designing, installing, and constructing the drainage/detention infrastructure that will serve the Property and the cost thereof. Prior to the recordation of the plat for any phase of development, Developer shall complete in a good and workmanlike manner construction of the drainage/detention improvements necessary to serve such phase. Upon inspection, approval and acceptance, City shall maintain and operate the drainage and roadway improvements for the Property.
- 5.8 <u>Open Space Improvements.</u> Developer shall construct neighborhood or "pocket" parks as depicted on the Concept Plan (the "<u>Neighborhood Parks</u>"). The final size and location of each Neighborhood Park shall be established at time of plat approval for each phase of the Project. Neighborhood Parks shall be maintained by the HOA.
- 5.9 <u>Screening, Landscaping, and Entryways</u>. Before the recordation of the plat for any phase of the Project, Developer shall construct, in a good and workmanlike manner, standard screening in accordance the City Regulations along all perimeter roadways. Project entryways shall also include such monument signage with Project branding, shrubs, and additional landscaping as the Developer deems appropriate. All screening and landscaping is expected to be dedicated to and owned by the City, and shall be maintained by the HOA. Entryways shall be owned and maintained by the HOA.

SECTION 6 PAYMENT AND REIMBURSEMENT OF AUTHORIZED IMPROVEMENTS

6.1 PID Projects.

(a) <u>Improvement Account of the Project Fund</u>. The IAPF shall be administered and controlled by the City, or the trustee bank for the PID Bonds, and funds in the IAPF a shall be deposited and disbursed in accordance with the terms of the Indenture.

- (b) <u>Timing of Expenditures and Reimbursements</u>. Developer shall finance and undertake construction of the PID Projects in accordance with this Agreement, the SAP, or otherwise in conjunction with the construction of the Project prior to seeking reimbursement from the IAPF. Although the terms by which Developer will be entitled to reimbursement from the IAPF shall be detailed in one or more PID Reimbursement Agreement(s), Developer will generally be entitled to the maximum available funds within the IAPF up to the PID Projects Cost, plus interest, following the City's acceptance of the PID Projects.
- (c) <u>Cost Overrun</u>. Should the PID Projects Cost exceed the maximum PID Bond Proceeds deposited in the IAPF ("<u>Cost Overrun</u>"), the Developer shall be solely responsible to fund such part of the Cost Overrun, subject to the cost-underrun in subsection (d) below.
- (d) <u>Cost Underrun</u>. Upon the final acceptance by City of an Authorized Improvement and payment of all outstanding invoices for such Authorized Improvement, if the Authorized Improvement Cost is less than the Budgeted Cost (a "<u>Cost Underrun</u>"), any remaining funds in the Improvement Account of the Project Fund will be available to pay the cost of any other Authorized Improvement. The City shall promptly confirm to the Trustee that such remaining amounts are available to pay such costs, and the City, with input from the Developer, will decide how to use such moneys to secure the payment and performance of the work for other Authorized Improvements, if available. If a Cost Underrun exists after payment of all costs for all Authorized Improvements contemplated in the applicable Indenture, such unused funds will be used to pay Assessments on the Property.
- (e) <u>Infrastructure Oversizing</u>. Developer shall not be required to construct any Public Infrastructure so that it is oversized to provide a benefit to land outside the Property ("<u>Oversized Public Infrastructure</u>") unless (i) before the commencement of construction, the City has made arrangements to finance the City's portion of the costs of construction attributable to the oversizing requested by the City from sources other than PID Bond Proceeds or Assessments, and (ii) such oversizing will not cause any material delays in the Developer's development schedule. In the event Developer constructs or causes the construction of any Oversized Public Infrastructure on behalf of the City, the City shall be solely responsible for all costs attributable to oversized portions of the Oversized Public Infrastructure and that the PID shall not be utilized for financing the costs of Oversized Public Infrastructure. The Parties agree that the City shall not require the oversizing of the Sardis Water Improvements.
- (f) Reimbursement of PID Projects Cost. The Parties shall, prior to or substantially contemporaneously with the initial levy of assessments on the Project, enter into a PID Reimbursement Agreement (or similar agreement) to provide for reimbursement to Developer for PID Projects Cost from the PID Bond Proceeds or Assessments levied therefor.

6.2 <u>City Participation</u>.

(a) Impact Fees; Credits and Reimbursements. Impact Fees for the Project shall be assessed and collected at the rates adopted by the City Council in effect at the time the plat for a given phase of the Project is recorded in the Property Records; provided, however, that Developer shall be entitled to Impact Fee Credits to compensate and reimburse the Developer for Capital Improvements Costs incurred for the Collector Road, Oversized Public Infrastructure, and any costs associated with the Traffic Signal (as hereinafter defined) required in connection with the

(4)

Development pursuant to the Traffic Impact Analysis (as hereinafter defined). Developer may also apply Impact Fee Credits earned in a prior phase of the Project to the Impact Fees otherwise due from subsequent phases of the Project without any obligation to apply the credits pro rata or otherwise to spread the credits throughout the Project.

- the Property belong to Developer and may not be allocated to any other party without Developer's prior written consent, which consent shall be in the form of an assignment specifying the assignee and the categories and amounts of Impact Fee Credits assigned. Developer shall deliver a copy of any such assignment to the City within ten (10) days of its effective date, and Developer shall not make any claim to or have any entitlement to any such Impact Fee Credits once assigned. Except to the extent such assignment(s) has been provided by Developer and delivered to the City, the City shall collect Impact Fees from all third-party permit applicants within the Project regardless of any otherwise applicable Impact Fee Credits. At the conclusion of each annual quarter (January 1, April 1, July 1, and October 1), Developer may request reimbursement from the City for any Impact Fees collected by the City from the Project to offset any Impact Fee Credits acquired by Developer hereunder. All such requests shall include a certification that the Impact Fee Credits being requested have not been assigned to any third party(ies). The City shall remit such reimbursement to Developer within 30 days of receipt of Developer's request under this paragraph.
- (c) <u>CIP Projects</u>. The City will study and consider, no later than the next statutory required update to the CIP, the inclusion of the Collector Road, the Traffic Signal, and any Oversized Public Infrastructure constructed (or caused to be constructed) by Developer at the request of City as part of the City's CIP. If Developer incurs costs in connection with the Collector Road or any Oversized Public Infrastructure before they are included in the CIP, and such costs would otherwise qualify as Capital Improvements Costs, Developer shall be entitled to Impact Fee Credits for those costs as if the Collector Road and such Oversized Public Infrastructure were Capital Improvements as of the date Developer incurred such costs. In the event the City fails to include the Collector Road or such Oversized Public Infrastructure in the CIP, the City shall finance and/or reimburse Developer for the portion of the cost of the Collector Road or such Oversized Public Infrastructure that would otherwise be reimbursable through Impact Fee Credits from sources other than those derived from the PID.
- (d) <u>Parkland Dedication Credit</u>. Provided Developer reserves a minimum of approximately 42 acres as open space (including parks, open space, and dog parks) within the Project as generally depicted on the Concept Plan (the "<u>Open Space Acreage</u>"), Developer shall be deemed to have satisfied all applicable parkland dedication or improvement requirements of the City or fees required in lieu thereof, of any kind whatsoever. The Open Space Acreage, to the extent such acreage is not a Neighborhood Park shall be platted as open space and/or common area and may include or be improved with Private Improvements, including the Amenity Center.
- (e) <u>Traffic Signal</u>. The City and the Developer acknowledge that the Traffic Impact Analysis prepared by Traffic Impact Group, LLC dated December 8, 2020 (the "Traffic Impact Analysis"), recommends that a traffic signal be constructed at the intersection of WB Frontage Road and the Collector Road (referred to in the Traffic Impact Analysis as "Thoroughfare D") (the "Traffic Signal") when anticipated traffic volumes meet warrants. When and if the projected traffic volumes from the Development justify the installation of the Traffic Signal and

the City requires the Traffic Signal be constructed as a condition of furtherance of the Development, Developer agrees to construct such Traffic Signal provided that: (i) Developer's funding obligation of the Traffic Signal shall not exceed 63% of the Traffic Signal cost and (ii) the City has and contributes sufficient and available funds to finance the construction of the Traffic Signal. In the event the City cannot fulfill its share of the financing obligation for the Traffic Signal as required in this section, Developer shall not be required to construct the Traffic Signal to proceed with the Development. If the City includes the Traffic Signal on a future Texas Local Government Code Chapter 395 roadway capital improvement plan, and provided Developer incurred expenses toward the construction of the Traffic Signal, Developer shall immediately be entitled to credits for its share of the Traffic Signal cost as provided herein.

6.3 Payee Information. With respect to any and every type of payment/remittance due to be paid at any time by the City to Developer after the Effective Date under this Agreement, the name and delivery address of the payee for such payment shall be:

Montclair Waxahachie Development, LLC Attn: Terrance Jobe 2415 Somerfield Drive Midlothian TX 76065

Developer may change the name of the payee and/or address set forth above by delivering written notice to the City designating a new payee and/or address or through an assignment of Developer's rights hereunder.

SECTION 7 ADDITIONAL OBLIGATIONS AND AGREEMENTS

- 7.1 Administration of Construction of Public Infrastructure. Subject to the terms of this Agreement, the Parties agree that Developer will be solely responsible to construct all Public Infrastructure. The public on-site and off-site infrastructure and all other related improvements, other than the Sardis Water Improvements, will be considered City projects and the City will own all such Public Infrastructure upon completion and acceptance.
- 7.2 <u>Private Improvements</u>. Developer, at Developer's cost, will (or will cause) the design, construction, maintenance, and operation of the Private Improvements described in this Section 7.2.
- (a) Amenity Center and Amenities. The Private Improvements in the Development shall include an amenity center park area with a variety of private amenities to residents including a six foot wide trail system, two pergolas with benches and picnic tables, a sand volleyball court, playground equipment, parking, and a pool. The Amenity Center main building shall include within are two restrooms, a storage building, a covered patio, a covered porch, and a fireplace. The Amenity Center and amenity center park area shall be completed in accordance with the Developer's general development schedule for the Property. Upon completion, the Amenity Center will be owned and maintained by the HOA.
- 7.3 <u>Mandatory Homeowners Association</u>. Developer will, in a manner acceptable to the City, create the HOA, which shall be mandatory and shall levy and collect from homeowners

annual fees in an amount calculated to maintain the Private Improvements (including without limitation the Amenity Center and common areas), and other HOA owned improvements within the Project. Common areas, including, but not limited to, all landscaped entrances to the Project and right-of-way landscaping and signage, shall be maintained solely by the HOA. Maintenance of public rights-of-way by the HOA shall comply with City Regulations.

7.4 <u>Annexation and Zoning</u>.

- (a) Annexation. The City acknowledges that the Developer has submitted a voluntary irrevocable petition for annexation of the Annexed Property to the City in compliance with Chapter 43, Texas Local Government Code, or other applicable law, as amended (the "Annexation Petition") concurrently with the zoning application described in Section 7.4(b). Developer agrees to execute and supply any and all instruments and/or other documentation necessary for the City to legally annex the Annexed Property into the City's corporate limits, provided such instruments and/or documentation shall contain no conditions or limitations to annexation. The City shall, subject to Section 7.4(b) in accordance with applicable statutory requirements, take all steps necessary to complete the annexation of the Annexed Property immediately prior to the ordinance adopting the PD Zoning. Immediately upon the completion of the annexation, the City shall serve and provide the Property with all municipal services otherwise offered by the City within the city limits including, without limitation, water, sewer, solid-waste collection, and emergency response services as provided in the annexation service plan adopted by the City Council in connection with the annexation of the Annexed Property.
- (b) Zoning. The City acknowledges that an application to zone the Property as a planned development district has been submitted and, concurrently with its approval of this Agreement, the City shall consider planned development zoning for the Property consistent with the Development Standards, the Concept Plan, and applicable provisions of this Agreement (the "PD Zoning"). Through this Agreement, Developer expressly consents and agrees to the PD Zoning of the Property. Any such zoning of the Property shall otherwise be in accordance with all procedures set forth in the applicable City Regulations. Should the City fail to approve the PD Zoning, or approve zoning on the Property that is in any way more restrictive than the PD Zoning without Developer consent, Developer shall have the right to terminate this Agreement with notice to the City. Within thirty (30) days following delivery of such termination notice, the City shall disannex the Property from the City.
- 7.5 Conflicts. In the event of any direct conflict between this Agreement and any other ordinance, rule, regulation, standard, policy, order, guideline, or other City adopted or City enforced requirement, whether existing on the Effective Date or thereafter adopted, this Agreement, including its exhibits, as applicable, shall control. In the event of a conflict between the Concept Plan and the Development Standards, the Development Standards shall control to the extent of the conflict.
- 7.6 <u>Compliance with City Regulations</u>. Development and use of the Property, including, without limitation, the construction, installation, maintenance, repair, and replacement of all buildings and all other improvements and facilities of any kind whatsoever on and within the Property, shall be in compliance with City Regulations unless expressly stated to the contrary in

this Agreement. City Regulations shall apply to the development and use of the Property unless expressly set forth to the contrary in this Agreement.

- 7.7 <u>Phasing</u>. The Property may be developed in phases and Developer may submit a replat or amending plat for all or any portions of the Property in accordance with applicable law. Any replat or amending plat shall conformance with applicable City Regulations and subject to City approval.
- 7.8 Public Infrastructure, Generally. Except as otherwise expressly provided for in this Agreement, Developer shall provide all Public Infrastructure necessary to serve the Project, including streets, utilities, drainage, sidewalks, trails, street lighting, street signage, and all other required improvements, at no cost to the City except as expressly provided in this Agreement or the PID Reimbursement Agreement, and as approved by the City's engineer or his or her agent. Developer shall cause the installation of the Public Infrastructure within all applicable time frames in accordance with the City Regulations unless otherwise established in this Agreement. Developer shall provide engineering studies, plan/profile sheets, and other construction documents at the time of platting as required by City Regulations. Such plans shall be approved by the City's engineer or his or her agent prior to approval of a plat. Construction of any portion of the Public Infrastructure shall not be initiated until a pre-construction conference with a City representative has been held regarding the proposed construction and the City has issued a written notice to proceed. No plat may be recorded in the Real Property Records until construction of all Public Infrastructure shown thereon shall have been constructed, and thereafter inspected, approved, and accepted by the City.
- 7.9 <u>Maintenance Bonds</u>. For each construction contract for any part of the Public Infrastructure, Developer, or Developer's contractor, must execute a maintenance bond in accordance with applicable City Regulations that guarantees the costs of any repairs that may become necessary to any part of the construction work performed in connection with the Public Infrastructure, arising from defective workmanship or materials used therein, for a full period of two (2) years from the date of final acceptance of the Public Infrastructure constructed under such contract.

7.10 <u>Inspections, Acceptance of Public Infrastructure, and Developer's Remedy.</u>

(a) Inspections, Generally. The City shall have the right to inspect, at any time, the construction of all Public Infrastructure necessary to support the Project, including City water improvements, wastewater/sanitary sewer, drainage, roads, streets, alleys, park facilities, electrical, and street lights and signs. The City's inspections and/or approvals shall not release Developer from its responsibility to construct, or cause the construction of, adequate Authorized Improvements and Public Infrastructure in accordance with approved engineering plans, construction plans, and other approved plans related to development of the Property. Notwithstanding any provision of this Agreement, it shall not be a breach or violation of the Agreement if the City withholds building permits, certificates of occupancy or City utility services as to any portion of the Project until Developer has met its obligations to provide for required Public Infrastructure necessary to serve such portion according to the approved engineering plans and City Regulations and until such Public Infrastructure has been dedicated to and accepted by the City. Acceptance by the City shall not be unreasonably withheld, conditioned, or delayed.

- (b) <u>Acceptance</u>; <u>Ownership</u>. From and after the inspection and acceptance by the City of the Public Infrastructure and any other dedications required under this Agreement, such improvements and dedications shall be owned by the City. Acceptance of Public Infrastructure by the City shall be evidenced in a writing issued by the City Manager or his designee. The Sardis Water Improvements shall not be required to be accepted or owned by the City.
- Approval of Plats/Plans. Approval by the City, the City's engineer, or other City employee or representative, of any plans, designs, or specifications submitted by Developer pursuant to this Agreement or pursuant to applicable City Regulations shall not constitute or be deemed to be a release of the responsibility and liability of Developer, his engineer, employees, officers, or agents for the accuracy and competency of their design and specifications. Further, any such approvals shall not be deemed to be an assumption of such responsibility and liability by the City for any defect in the design and specifications prepared by Developer or Developer's engineer, or engineer's officers, agents, servants or employees, it being the intent of the parties that approval by the City's engineer signifies the City's approval on only the general design concept of the improvements to be constructed. In accordance with Chapter 245, all development related permits issued for the Project, including each plat, shall remain valid for two years from date of approval and shall not thereafter expire so long as progress has been made toward completion of the Project. Upon recordation of the plat for the Project, the Project shall not expire for the duration of this Agreement, provided that the Developer shall be required to finalize improvements in each phase of the Development in accordance with subdivision ordinance adopted by the City.
- Insurance. Developer or its contractor(s) shall acquire and maintain, during the period of time when any of the Public Infrastructure is under construction (and until the full and final completion of the Public Infrastructure and acceptance thereof by the City): (a) workers compensation insurance in the amount required by law; and (b) commercial general liability insurance including personal injury liability, premises operations liability, and contractual liability, covering, but not limited to, the liability assumed under any indemnification provisions of this Agreement, with limits of liability for bodily injury, death and property damage of not less than \$1,000,000.00. Such insurance shall also cover any and all claims which might arise out of the Public Infrastructure construction contracts, whether by Developer, a contractor, subcontractor, material man, or otherwise. Coverage must be on a "per occurrence" basis. All such insurance shall: (i) be issued by a carrier that is rated "A-1" or better by A.M. Best's Key Rating Guide and licensed to do business in the State of Texas; and (ii) name the City as an additional insured and contain a waiver of subrogation endorsement in favor of the City. Upon the execution of Public Infrastructure construction contracts, Developer shall provide to the City certificates of insurance evidencing such insurance coverage together with the declaration of such policies, along with the endorsement naming the City as an additional insured. Each such policy shall provide that, at least 30 days prior to the cancellation, non-renewal or modification of the same, the City shall receive written notice of such cancellation, non-renewal or modification.
- 7.12 <u>INDEMNIFICATION AND HOLD HARMLESS</u>. THE DEVELOPER, INCLUDING ITS RESPECTIVE SUCCESSORS AND ASSIGNS, HEREBY COVENANT AND AGREE TO RELEASE, DEFEND, HOLD HARMLESS, AND INDEMNIFY THE CITY AND ITS OFFICERS, AGENTS, REPRESENTATIVES, SERVANTS AND EMPLOYEES (COLLECTIVELY, THE "RELEASED PARTIES"), FROM AND AGAINST ALL THIRD-

PARTY CLAIMS, SUITS, JUDGMENTS, DAMAGES, AND DEMANDS (TOGETHER, "CLAIMS") AGAINST THE CITY OR ANY OF THE RELEASED PARTIES, WHETHER REAL OR ASSERTED INCLUDING WITHOUT LIMITATION REASONABLE ATTORNEY'S FEES, RELATED EXPENSES, EXPERT WITNESS FEES, CONSULTANT FEES, AND OTHER COSTS, ARISING OUT OF THE NEGLIGENCE OR OTHER WRONGFUL CONDUCT OF THE DEVELOPER, INCLUDING THE NEGLIGENCE OF ITS RESPECTIVE EMPLOYEES, CONTRACTORS, SUBCONTRACTORS, MATERIAL MEN, AND/OR AGENTS, IN CONNECTION WITH THE DESIGN OR CONSTRUCTION OF ANY INFRASTRUCTURE, OR STRUCTURES, OTHER **FACILITIES** IMPROVEMENTS THAT ARE REQUIRED OR PERMITTED UNDER THIS AGREEMENT. THE DEVELOPER SHALL NOT, HOWEVER, BE REQUIRED TO INDEMNIFY THE AGAINST CLAIMS CAUSED BY THE CITY'S CONCURRENT. CONTRIBUTORY, OR SOLE NEGLIGENCE, GROSS NEGLIGENCE OR WILLFUL MISCONDUCT. IF THE CITY INCURS CLAIMS THAT ARE CAUSED BY THE CONCURRENT NEGLIGENCE OF THE DEVELOPER AND THE CITY, THE DEVELOPER'S INDEMNITY OBLIGATION WILL BE LIMITED TO A FRACTION OF THE TOTAL CLAIMS EQUIVALENT TO THE DEVELOPER'S OWN PERCENTAGE OF RESPONSIBILITY.

7.13 <u>Status of Parties</u>. At no time shall the City have any control over or charge of Developer's design, construction or installation of any of the Public Infrastructure, nor the means, methods, techniques, sequences or procedures utilized for said design, construction or installation. This Agreement does not create a joint enterprise or venture or employment relationship between the City and Developer.

7.14 [Reserved].

- 7.15 <u>Vested Rights</u>. This Agreement shall constitute a "permit" (as defined in Chapter 245) that is deemed filed with the City on the Effective Date.
- 7.16 Sole Source of Funding. Notwithstanding any other provision of this Agreement, the only source of funding for which the City is obligated to use to reimburse Developer for Developer's obligations under this Agreement are PID Bond Proceeds in accordance with this Agreement and any future PID Reimbursement Agreements (or similar agreements), Assessments, and Impact Fee Credits. All other funding for Developer's obligations under this Agreement shall be the sole responsibility of Developer.

SECTION 8 EVENTS OF DEFAULT; REMEDIES

8.1 Events of Default. No Party shall be in default under this Agreement until notice of the alleged failure of such Party to perform has been given in writing (which notice shall set forth in reasonable detail the nature of the alleged failure) and until such Party has been given a reasonable time to cure the alleged failure (such reasonable time to be determined based on the nature of the alleged failure, but in no event more than thirty (30) days (or any longer time period to the extent expressly stated in this Agreement as relates to a specific failure to perform) after written notice of the alleged failure has been given. Notwithstanding the foregoing, no Party shall be in default under this Agreement if, within the applicable cure period, the Party to whom the

notice was given begins performance and thereafter diligently and continuously pursues performance until the alleged failure has been cured. Notwithstanding the foregoing, however, a Party shall be in default of its obligation to make any payment required under this Agreement if such payment is not made within twenty (20) business days after it is due.

8.2 <u>Remedies</u>. As compensation for the other party's default, an aggrieved Party is limited to seeking specific performance of the other party's obligations under this Agreement. However, the Parties agree that Developer will not be required to specifically perform under this Agreement in the event that Developer satisfies all of its obligations under <u>Section 4.1</u> and the City does not issue PID Bonds within one year of the Effective Date.

SECTION 9 ASSIGNMENT; ENCUMBRANCE

- 9.1 Assignment. This Agreement shall be binding upon and inure to the benefit of the successors and assigns of the parties hereto. The obligations, requirements, or covenants to develop the Property subject to this Agreement shall be freely assignable, in whole or in part, to any affiliate or related entity of Developer, or any lienholder on the Property, without the prior written consent of the City. Except as otherwise provided in this paragraph, the obligations, requirements or covenants to the development of the Property shall not be assigned, in whole or in part, by Developer to a non-affiliate or non-related entity of Developer without the prior written consent of the City Manager, subject to the advice and written consent of the Mayor, which consent shall not be unreasonably withheld, conditioned, or delayed. In connection with the foregoing, the City acknowledges that the Developer has executed a letter of intent with UnionMain Homes (the "Contract Party"), an unrelated entity, for the sale of a portion of the Property (the "Contract Property"), and the Developer expects that, if such sale is consummated, the Contract Party will be assigned the obligations to construct of a portion of the Public Improvements with respect to the Contract Property. The City hereby consents to such assignment relating to the Contract Property if the sale is consummated. An assignee shall be considered a "Party" for the purposes of this Agreement. Each assignment shall be in writing executed by Developer and the assignee and shall obligate the assignee to be bound by this Agreement to the extent this Agreement applies or relates to the obligations, rights, title, or interests being assigned. No assignment by Developer shall release Developer from any liability that resulted from an act or omission by Developer that occurred prior to the effective date of the assignment unless the City approves the release in writing. Developer shall maintain written records of all assignments made by Developer to assignees, including a copy of each executed assignment and, upon written request from any Party or assignee, shall provide a copy of such records to the requesting person or entity, and this obligation shall survive the assigning Party's sale, assignment, transfer, or other conveyance of any interest in this Agreement or the Property.
- 9.2 <u>Assignees as Parties</u>. An assignee authorized in accordance with this Agreement and for which notice of assignment has been provided in accordance herewith shall be considered a "Party" for the purposes of this Agreement. With the exception of: (a) the City, (b) an End User, (c) a purchaser of a Fully Developed and Improved Lot, any assignee named in an assignment under <u>Section 9.1</u> hereof shall be deemed to be a "Developer" and have all of the rights and obligations of Developer as set forth in this Agreement and all related documents to the extent of said ownership or ownership interest.

- 9.3 <u>Third Party Beneficiaries</u>. Except as otherwise provided herein, this Agreement inures to the benefit of, and may only be enforced by, the Parties. No other person or entity shall have any right, title, or interest under this Agreement or otherwise be deemed to be a third-party beneficiary of this Agreement.
- 9.4 Notice of Assignment. Subject to Section 9.1 of this Agreement, the following requirements shall apply in the event that Developer sells, assigns, transfers, or otherwise conveys the Property or any part thereof and/or any of its rights or benefits under this Agreement: (i) Developer must provide written notice to the City to the extent required under Section 9.1; (ii) said notice must describe the extent to which any rights or benefits under this Agreement will be sold, assigned, transferred, or otherwise conveyed; (iii) said notice must state the name, mailing address, telephone contact information, and, if known, email address, of the person(s) that will acquire any rights or benefits as a result of any such sale, assignment, transfer or other conveyance; and (iv) said notice must be signed by a duly authorized person representing Developer and a duly authorized representative of the person that will acquire any rights or benefits as a result of the sale, assignment, transfer or other conveyance.

SECTION 10 RECORDATION AND ESTOPPEL CERTIFICATES

- 10.1 <u>Binding Obligations</u>. This Agreement and all amendments thereto and assignments hereof shall be recorded in the Real Property Records. This Agreement binds and constitutes a covenant running with the Property and, upon the Effective Date, is binding upon Developer and the City, and forms a part of any other requirements for development within the Property. This Agreement, when recorded, shall be binding upon the Parties and their successors and assigns as permitted by this Agreement and upon the Property.
- 10.2 <u>Estoppel Certificates</u>. From time to time, upon written request of Developer or any future owner, the City Manager, or his/her designee will, in his/her official capacity and to his/her reasonable knowledge and belief, execute a written estoppel certificate identifying any obligations of an owner under this Agreement that are in default.

SECTION 11 GENERAL PROVISIONS

- 11.1 <u>Term.</u> Unless otherwise extended by mutual agreement of the Parties, the term of this Agreement shall be thirty-five (35) years after the Effective Date (the "<u>Original Term</u>"). Upon expiration of the Original Term, the City shall have no obligations under this Agreement with the exception of maintaining and operating the PID in accordance with the SAP and the Indenture.
- 11.2 <u>Recitals</u>. The recitals contained in this Agreement: (a) are true and correct as of the Effective Date; (b) form the basis upon which the Parties negotiated and entered into this Agreement; (c) reflect the final intent of the Parties with regard to the subject matter of this Agreement; and (d) are fully incorporated into this Agreement for all purposes. In the event it becomes necessary to interpret any provision of this Agreement, the intent of the Parties, as evidenced by the recitals, shall be taken into consideration and, to the maximum extent possible, given full effect. The Parties have relied upon the recitals as part of the consideration for entering

into this Agreement and, but for the intent of the Parties reflected by the recitals, would not have entered into this Agreement.

- 11.3 <u>Acknowledgments</u>. In negotiating and entering into this Agreement, the Parties respectively acknowledge and understand that:
- (a) Developer's obligations hereunder are primarily for the benefit of the Property;
- (b) the improvements to be constructed and the open space dedications and donations of real property that Developer is obligated to set aside and/or dedicate under this Agreement will benefit the Project by positively contributing to the enhanced nature thereof, increasing property values within the Project, and encouraging investment in and the ultimate development of the Project;
- (c) the Authorized Improvements will benefit the City and promote state and local economic development, stimulate business and commercial activity in the City for the development and diversification of the economy of the state, promote the development and expansion of commerce in the state, and reduce unemployment or underemployment in the state;
- (d) the PID Projects are public improvements and such PID Projects shall be dedicated to the City in accordance with the PID Act;
- (e) nothing contained in this Agreement shall be construed as creating or intended to create a contractual obligation that controls, waives, or supplants the City Council's legislative discretion or functions with respect to any matters not specifically addressed in this Agreement;
- (f) this Agreement is a development agreement under Section 212.172, Texas Local Government Code; and
- (g) pursuant to Section 395.023, Texas Local Government Code, Developer shall be entitled to Impact Fee Credits against roadway Impact Fees for Capital Improvement Costs incurred in connection with collector or arterial roadways shown on the City's master thoroughfare plan (or comparable planning document) regardless of whether the particular collector or arterial roadway is designated on the City's roadway CIP.
- 11.4 <u>Notices</u>. Any notice, submittal, payment or instrument required or permitted by this Agreement to be given or delivered to any party shall be deemed to have been received when delivered personally or upon the expiration of 72 hours following deposit of the same in any United States Post Office, registered or certified mail, postage prepaid, addressed as follows:

To the City:

City of Waxahachie, Texas Attn: City Manager Waxahachie City Hall 401 S. Rogers Waxahachie, Texas 75165

To Developer: Montclair Waxahachie Development, LLC

Attn: Terrance Jobe 2415 Somerfield Drive Midlothian, Texas 76065

With a copy to: Winstead PC

Attn: Drew Slone

2728 N. Harwood St., Suite 500

Dallas, Texas 75201

Any Party may change its address or addresses for delivery of notice by delivering written notice of such change of address to the other Party.

- 11.5 <u>Interpretation</u>. Each Party has been actively involved in negotiating this Agreement. Accordingly, a rule of construction that any ambiguities are to be resolved against the drafting Party will not apply to interpreting this Agreement. In the event of any dispute over the meaning or application of any provision of this Agreement, the provision will be interpreted fairly and reasonably and neither more strongly for nor against any Party, regardless of which Party originally drafted the provision.
- 11.6 <u>Time</u>. In this Agreement, time is of the essence and compliance with the times for performance herein is required.
- Authority and Enforceability. The City represents and warrants that this Agreement has been approved by official action by the City Council of the City in accordance with all applicable public notice requirements (including, but not limited to, notices required by the Texas Open Meetings Act) and that the individual executing this Agreement on behalf of the City has been duly authorized to do so. The Developer represents and warrants that this Agreement has been approved by appropriate action of Developer, and that each individual executing this Agreement on behalf of Developer has been duly authorized to do so. Each Party respectively acknowledges and agrees that this Agreement is binding upon such Party and is enforceable against such Party, in accordance with its terms and conditions.
- 11.8 <u>Limited Waiver of Immunity</u>. The Parties are entering into this Agreement in reliance upon its enforceability. Consequently, the City unconditionally and irrevocably waives all claims of sovereign and governmental immunity which it may have (including, but not limited to, immunity from suit and immunity to liability) to the extent, but only to the extent, that a waiver is necessary to enforce specific performance of this Agreement (including all of the remedies provided under this Agreement) and to give full effect to the intent of the Parties under this Agreement. Notwithstanding the foregoing, the waiver contained herein shall not waive any immunities that the City may have with respect to claims of injury to persons or property, which claims shall be subject to all of their respective immunities and to the provisions of the Texas Tort Claims Act. Further, the waiver of immunity herein is not enforceable by any party not a Party to this Agreement, or any party that may be construed to be a third-party beneficiary to this Agreement.
- 11.9 <u>Severability</u>. This Agreement shall not be modified or amended except in writing signed by the Parties. If any provision of this Agreement is determined by a court of competent



jurisdiction to be unenforceable for any reason, then: (a) such unenforceable provision shall be deleted from this Agreement; (b) the unenforceable provision shall, to the extent possible and upon mutual agreement of the parties, be rewritten to be enforceable and to give effect to the intent of the Parties; and (c) the remainder of this Agreement shall remain in full force and effect and shall be interpreted to give effect to the intent of the Parties.

- 11.10 Applicable Law; Venue. This Agreement is entered into pursuant to, and is to be construed and enforced in accordance with, the laws of the State of Texas, and all obligations of the Parties are performable in Ellis County. Exclusive venue for any action related to, arising out of, or brought in connection with this Agreement shall be in the Ellis County District Court.
- 11.11 Non Waiver. Any failure by a Party to insist upon strict performance by the other Party of any material provision of this Agreement shall not be deemed a waiver thereof, and the Party shall have the right at any time thereafter to insist upon strict performance of any and all provisions of this Agreement. No provision of this Agreement may be waived except by writing signed by the Party waiving such provision. Any waiver shall be limited to the specific purposes for which it is given. No waiver by any Party of any term or condition of this Agreement shall be deemed or construed to be a waiver of any other term or condition or subsequent waiver of the same term or condition.
- 11.12 <u>Counterparts</u>. This Agreement may be executed in any number of counterparts, each of which shall be deemed an original and constitute one and the same instrument.
- 11.13 Force Majeure. Each Party shall use good faith, due diligence and reasonable care in the performance of its respective obligations under this Agreement, and time shall be of the essence in such performance; however, in the event a Party is unable, due to force majeure, to perform its obligations under this Agreement, then the obligations affected by the force majeure shall be temporarily suspended. Within three (3) business days after the occurrence of a force majeure, the Party claiming the right to temporarily suspend its performance, shall give Notice to all the Parties, including a detailed explanation of the force majeure and a description of the action that will be taken to remedy the force majeure and resume full performance at the earliest possible time. The term "force majeure" shall include events or circumstances that are not within the reasonable control of the Party whose performance is suspended and that could not have been avoided by such Party with the good faith exercise of good faith, due diligence and reasonable care.
- 11.14 <u>Complete Agreement</u>. This Agreement embodies the entire Agreement between the Parties and cannot be varied or terminated except as set forth in this Agreement, or by written agreement of the Parties expressly amending the terms of this Agreement. By entering into this Agreement, any previous agreements or understanding between the Parties relating to the same subject matter are null and void.
- 11.15 <u>Consideration</u>. This Agreement is executed by the Parties hereto without coercion or duress and for substantial consideration, the sufficiency of which is hereby acknowledged.
- 11.16 Exhibits. The following exhibits are attached to this Agreement and are incorporated herein for all purposes:

Exhibit A	Metes and Bounds Description of the Property
Exhibit B	Depiction of the Property
Exhibit C	Concept Plan
Exhibit D	Authorized Improvements with Budgeted Cost
Exhibit E	Maps of Authorized Improvements
Exhibit F	Development Standards
Exhibit G	Home Buyer Disclosure Program
	-

[SIGNATURES PAGES AND EXHIBITS FOLLOW; REMAINDER OF THIS PAGE INTENTIONALLY LEFT BLANK]

EXECUTED BY THE PARTIES TO BE EFFECTIVE ON THE EFFECTIVE DATE:

CITY OF WAXAHACHIE, TEXAS

	By: Name: David Hill Title: Mayor Date:	
STATE OF TEXAS COUNTY OF ELLIS	\$	
	edged before me on this day of ahachie, Texas, on behalf of said City.	20, by
	Notary Public, State of Texas	
[SEAL]		

DEVELOPER:

MONTCLAIR WAXAHACHIE DEVELOPMENT, LLC, a Texas limited liability company

	,,,,,,,, .
	By: Alluvium Development Inc., a Texas corporation, its Manager
	By: Name: Terrance Jobe Its: President
STATE OF TEXAS § COUNTY OF §	
	vledged before me on this day of, of Montclair Waxahachie Development, v company, on behalf of said limited liability company.
	Notary Public in and for the State of Texas
[SEAL]	

Exhibit A

Legal Description

BEING a tract of land situated in the William Irwin Survey, Abstract No. 545, and the William Irwin Survey, Abstract No. 546, and the D.S. Gentry Survey, Abstract No. 409, in Ellis County, Texas, being a portion of that same tract of land as conveyed to Carolyn J. Haman Family Limited Partnership, by deed recorded in Volume 1320, Page 58 of the Deed Records of Ellis County, Texas (D.R.E.C.T.), and being all together more particularly described by metes and bounds as follows (Bearings and distances are based on the State Plane Coordinate System, Texas North Central Zone (4202) North American Datum of 1983 (NAD 83)(US Foot) with a combined scale factor of 1.000072449):

COMMENCING at a 1/2-inch rebar found for the Southwest corner of Lot 9 of Black Champ Estates, Phase 2, an addition to Ellis County, Texas, according to the Plat thereof recorded in Cabinet C, Page 169, of the Plat Records of Ellis County, Texas (P.R.E.C.T.), same being the Northwest Corner of Lot 10 of said Black Champ Estates, Phase 2, and lying on the East right-of-way line of Black Champ Road;

THENCE North 89 Degrees 16 Minutes 14 Seconds East, departing the East right-of-way line of said Black Champ Road, with the South line of said Lot 9, a distance of 824.46 feet to a point for the Southeast corner of said Lot 9, same being the Northeast corner of said Lot 10, same being the Northernmost Northwest corner of a Common Area of said Black Champ Estates, also being the Southwest corner of a tract of land conveyed to Jimmie W. and Erin S. Hallbauer, by deed recorded in Volume 2281, Page 2078 (D.R.E.C.T.);

THENCE North 88 Degrees 54 Minutes 14 Seconds East, with the North line of said Common Area, a distance of 342.26 feet to a 1/2-inch rebar with a cap stamped "ASC" set for the Northwest corner of the herein described tract, same being the Northeast corner of said Common Area, and the **POINT OF BEGINNING**;

THENCE North 89 Degrees 09 Minutes 00 Seconds East, with the North line of said Carolyn J. Haman Family Limited Partnership tract, a distance of 942.96 feet to a 1/2-inch rebar found for corner;

THENCE North 89 Degrees 38 Minutes 30 Seconds East, continuing with the North line of said Carolyn J. Haman Family Limited Partnership tract, a distance of 1337.47 feet to a point for the Southwest corner of Lot 2 of Marshall Road Estates, an addition to the City of Waxahachie, Ellis County, Texas, according to the Plat thereof recorded in Cabinet C, Page 647 (P.R.E.C.T.), same being the Southeast corner of a tract of land conveyed to Leo James, and Cynthia J. Hughes, by deed recorded in Instrument No. 1728155 (D.R.E.C.T.), from which a 1/2-inch rebar found for reference bears South 89 Degrees 17 Minutes 31 Seconds West, a distance of 2.72 feet;

THENCE North 88 Degrees 46 Minutes 39 Seconds East, with the South line of said Lot 2, a distance of 619.61 feet to a 1/2-inch rebar with a cap stamped "ASC" set for the Northeast corner of said Carolyn J. Haman Family Limited Partnership tract, same being the Northwest corner of a

tract of land conveyed to Susan Morton Calvert, by deed recorded in Volume 1431, Page 829 (D.R.E.C.T.);

THENCE South 00 Degrees 29 Minutes 27 Seconds East, with the West line of said Calvert tract, also with the West line of Lot 2R, of Ellis County Youth Expo, an addition to the City of Waxahachie, according to the Plat thereof recorded in Cabinet G, Page 359 (P.R.E.C.T.), a total distance of 2560.93 feet to a wood right-of-way monument found for the Southeast corner of the herein described tract, and lying on the North right-of-way line of U.S. Highway No. 287 (variable width right-of-way.)

THENCE South 88 Degrees 55 Minutes 18 Seconds West, continuing with the North right-of-way line of said U.S. Highway No. 287, passing at a distance of 611.65 feet, a wood R.O.W. monument found, and continuing for a total distance of 1053.29 feet to a point for corner from which a wood R.O.W. monument found for corner bears North 79 Degrees 05 Minutes 01 Seconds West, a distance of 0.71 feet;

THENCE North 86 Degrees 30 Minutes 42 Seconds West, continuing with the North right-of-way line of said U.S. Highway No. 287, a distance of 501.60 feet to a wood R.O.W. monument found for corner;

THENCE South 88 Degrees 55 Minutes 18 Seconds West, continuing with the North right-of-way line of said U.S. Highway No. 287, a distance of 425.00 feet to a 1/2-inch rebar with a cap stamped "ASC" set for corner;

THENCE North 80 Degrees 34 Minutes 42 Seconds West, continuing with the North right-of-way line of said U.S. Highway No. 287, a distance of 1161.41 feet to point for corner from which a wood R.O.W. monument found bears North 71 Degrees 37 Minutes 16 Seconds East, a distance of 0.70 feet;

THENCE North 73 Degrees 06 Minutes 12 Seconds West, continuing with the North right-of-way line of said U.S. Highway No. 287, a distance of 354.46 feet to a 1/2-inch rebar with a cap stamped "ASC" set for the Southeast corner of Lot 18 of said Black Champ Estates, Phase 2;

THENCE departing the North right-of-way line of said U.S. Highway 287, with the East line of said Black Champ Estates, Phase 2, the following courses and distances to 1/2-inch rebar's with cap's stamped "ASC" set for corner:

North 19 Degrees 53 Minutes 42 Seconds West, a distance of 550.08 feet;

North 28 Degrees 43 Minutes 18 Seconds East, a distance of 377.39 feet;

North 21 Degrees 09 Minutes 18 Seconds East, a distance of 229.42 feet;
North 57 Degrees 37 Minutes 18 Seconds East, a distance of 173.26 feet;
North 57 Degrees 05 Minutes 18 Seconds East, a distance of 205.18 feet;
North 70 Degrees 03 Minutes 29 Seconds East, a distance of 137.90 feet;
North 45 Degrees 54 Minutes 16 Seconds East, a distance of 91.79 feet;
North 26 Degrees 18 Minutes 01 Seconds East, a distance of 45.92 feet;
North 66 Degrees 37 Minutes 36 Seconds West, a distance of 450.33 feet;
North 42 Degrees 43 Minutes 46 Seconds West, a distance of 203.87 feet;
North 89 Degrees 16 Minutes 14 Seconds East, a distance of 333.49 feet;

THENCE North 17 Degrees 16 Minutes 14 Seconds East, with the East line of said Common Area, a distance of 500.83 feet to the **POINT OF BEGINNING** and containing a total of 8,209,099 square feet, or 188.455 acres of land, more or less.

[14]

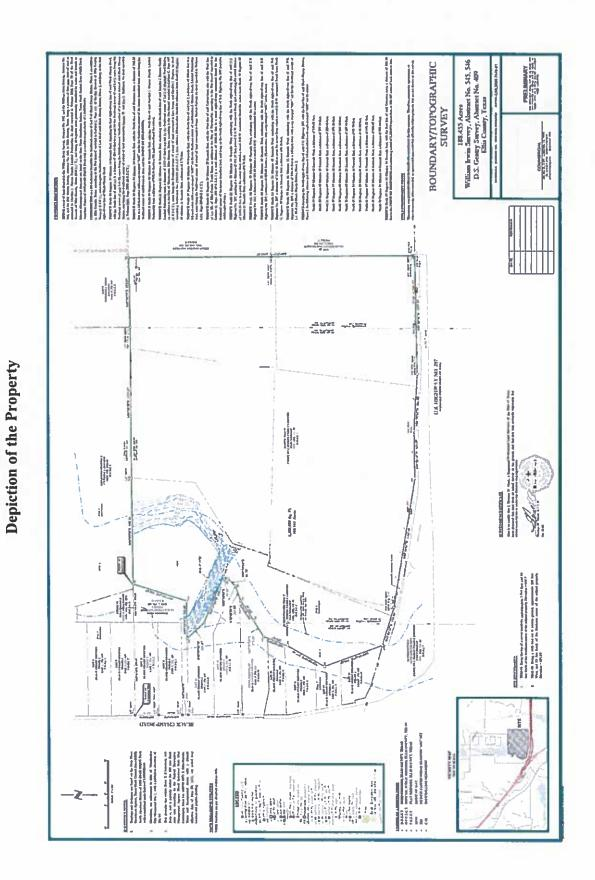
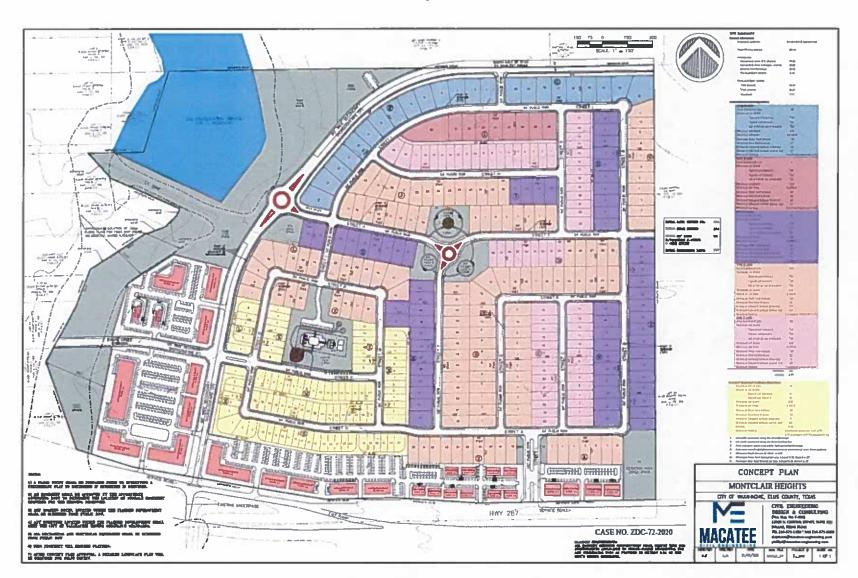


Exhibit B

Exhibit C

Concept Plan



(4)

Exhibit D

Authorized Improvements

WATER SYSTEM (SARDIS-LONE ELM)				
ITEM	QUANTITY	UNIT	UNIT PRICE	TOTAL
12" P.V.C. Water Pipe	4,300	LF	28.00	\$120,400.00
8" P.V.C. Water Pipe	18,480	LF	23.00	\$425,040.00
12" Gate Valves	18	EA	2,200.00	\$39,600.00
8" Gate Valves	80	EA	1,250.00	\$100,000.00
Fire Hydrant W/6" Valve	42	EA	4,000.00	\$168,000.00
Cast Iron Fittings & Blocking	23	TN	3,000.00	\$68,340.00
1" Water Service (DOM)	383	EA	700.00	\$268,100.00
1" Water Service (IRR)	13	EA	900.00	\$11,700.00
Connect to Existing Water Pipe	9	EA	100.00	\$900.00
4" Conduit for Gas/Electric/Irrigation Crossings	4,500	LF	10.00	\$45,000.00
Test Water Line	22,780	LF	1.50	\$34,170.00
Trench Safety	22,780	LF	1.50	\$34,170.00
Misc, Items	1,315,420	PER	5.0%	\$65,771.00
City Bonds	1,381,191	PER	3.0%	\$41,435.73
Insepction Fee	1,381,191	PER	4.00%	\$55,247.64
TOTAL SARDIS-LONE ELM SYSTEM				\$1,477,874.37
WATER SYSTEM (City Extension)				
ITEM	QUANTITY	UNIT	UNIT PRICE	TOTAL
12" P.V.C. Water Pipe (Hwy Frontage)	4,600	LF	28.00	\$128,800.00
8" P.V.C. Water Pipe (Offsite)	4,900	LF	23.00	\$112,700.00
8" P.V.C. Water Pipe (Onsite)	4,194	LF	23.00	\$96,462.00
12" Gate Valves	20	EA	2,200.00	\$44,000.00
Bore with 18" Steel Casing Pipe	600	LF	125.00	\$75,000.00
Bore with 12" Steel Casing Pipe	250	LF	100.00	\$25,000.00
8" Gate Valves	40	EA	1,250.00	\$50,000.00
Fire Hydrant W/6" Valve	20	EA	4,000.00	\$80,000.00
Cast Iron Fittings & Blocking	10	TN	3,000.00	\$28,500.00
1" Water Service (DOM)	40	EA	700.00	\$28,000.00

(
	I
	<u></u>

1" Water Service (IRR)	3	EA	900.00	\$2,700.00
Connect to Existing Water Pipe	1	EA	100.00	\$100.00
Test Water Line	9,500	LF	1.50	\$14,250.00
Trench Safety	9,500	LF	1.50	\$14,250.00
Misc. Items	699,762	PER	5.0%	\$34,988.10
City Bonds	734,750	PER	3.0%	\$22,042.50
Insepction Fee	734,750	PER	4.00%	\$29,390.00
TOTAL CITY SYSTEM				\$786,182.61
WATER TOTAL				\$2,264,056.98
SANITARY SEWER SYSTEM				
ONSITE SANITARY SEWER				
ITEM	QUANTITY	UNIT	UNIT PRICE	TOTAL
8" P.V.C. Pipe SDR-35	15,300	LF	28.00	\$428,400.00
10" P.V.C. Pipe SDR-35	2,000	LF	35.00	\$70,000.00
12" P.V.C. Pipe SDR-35	4,200	LF	42.00	\$176,400.00
4' Dia. Manhole	50	EA	4,000.00	\$200,000.00
5' Dia. Manhole	15		5,000.00	\$75,000.00
Conn to Existing	4	EA	1,000.00	\$4,000.00
Conn to Ex MH	2	EA	2,500.00	\$5,000.00
6" SS Lateral	383	EA	750.00	\$287,250.00
TV & Test Sewer Line	21,500	LF	2.00	\$43,000.00
Trench Safety	21,500	LF	1.50	\$32,250.00
Misc. Items	1,321,300	PER	5.0%	\$66,065.00
City Bonds	1,387,365	PER	3.0%	\$41,620.95
Inspection Fee	1,387,365	PER	4.00%	\$55,494.60
ONSITE SANITARY SEWER TOTAL				\$1,484,480.55
OFFSITE SANITARY SEWER				
ITEM	QUANTITY	UNIT	UNIT PRICE	TOTAL
27" P.V.C. Pipe SDR-35	3,500	■LF	135.00	\$472,500.00
24" P.V.C. Pipe SDR-35	3,000	LF	106.00	\$318,000.00
18" P.V.C. Pipe SDR-35	225	LF	72.00	\$16,200.00
8" P.V.C. Pipe SDR-35	150	LF	28.00	\$4,200.00

Bore with 32" Steel Casing Pipe	1,250	LF	200.00	\$250,000.00
6' Dia Manhole	13	EA	7,000.00	\$91,000.00
5' Dia. Manhole	10	EA	5,500.00	\$55,000.00
Conn to Existing Manhole	1	EA	2,500.00	\$2,500.00
TV & Test Sewer Line	3,150	LF	2.00	\$6,300.00
Trench Safety	3,150	LF	1.50	\$4,725.00
Misc. Items	747,925	PER	15.0%	\$112,188.75
City Bonds	860,114	PER	3.0%	\$25,803.41
Inspection Fee	860,114	PER	4.00%	\$34,404.55
OFFSITE SANITARY SEWER TOTAL				\$1,392,821.71
SANITARY SEWER TOTAL				\$2,877,302.26
DRAINAGE SYSTEM ITEM	QUANTITY	UNIT	UNIT PRICE	TOTAL
10' Curb Inlet	54	EA	3,500.00	\$189,000.00
21" Class III RCP	1,097	LF	61.00	\$66,917.00
24" Class III RCP	8,270	LF	72.00	\$595,440.00
30" Class III RCP	3,810	LF	93.00	\$354,330.00
36" Class III RCP	2,045	LF	125.00	\$255,625.00
42" Class III RCP	1,860	LF	130.00	\$241,800.00
48" Class III RCP	100	LF	150.00	\$15,000.00
4' Manholes	8	EA	4,000.00	\$32,000.00
Type B Headwalls	6	EA	6,000.00	\$36,000.00
Grade to Drain	500	LF	50.00	\$25,000.00
Detention Outfall Structure	2	EA	35,000.00	\$70,000.00
Riprap at Det Outfall	500	SY	60.00	\$30,000.00
Rock Rip Rap at Outfall	200	SY	60.00	\$12,000.00
Trench Safety	17,182	LF	1.00	\$17,182.00
Misc. Items	1,940,294	PER	5.0%	\$97,014.70
City Bonds	2,037,309	PER	3.0%	\$61,119.26
Insepction Fee	2,037,309	PER	4.0%	\$81,492.35
DRAINAGE TOTAL				\$2,179,920.31
STREET PAVING				
RESIDENTIAL STREETS				
ITEM	QUANTITY	UNIT	UNIT PRICE	TOTAL
I I EIVI	COMMITT	CITI	OITH FRICE	IVIAL

	_

`	

6" 3600 psi Reinf. Conc. Pvmt. w/6" Curb (31' B-B)	62,533	SY	35.00	\$2,188,655.00	
8" Stabilized Subgrade	67,785	SY	3.00	\$203,355.00	
Hydrated Lime Material (6% - 36#/SY)	1,220	Tons	160.00	\$195,220.80	
Stamped Concrete at Roundabout	600	SY	100.00	\$60,000.00	
6" 3600 psi Reinf. Conc. Alley Pavement	8,300	SY	35.00	\$290,500.00	
6" Stabilized Subgrade	9,150	SY	3.00	\$27,450.00	
Hydrated Lime Material (6% - 36#/SY)	165	Tons	160.00	\$26,400.00	
5" 3000 psi Reinf. Conc. Pvmt (Parking)	760	SY	32.00	\$24,320.00	
6" Compacted Subgrade (Parking)	915	SY	3.00	\$2,745.00	
Stamped Conc. At Entry	50	SY	100.00	\$5,000.00	
Barrier Free Ramp	58	EA	1,800.00	\$104,400.00	
5' Conc. Sidewalk	13,250	SF	5.00	\$66,250.00	
Traffic Control During Paving	4	LS	2,000.00	\$8,000.00	
Conn., To Ex. Concrete Pavement	7	EA	2,500.00	\$17,500.00	
End of Road Barricade	185	LF	30.00	\$5,550.00	
Misc. Items	3,225,346	PER	5.0%	\$161,267.29	
City Bonds	3,386,613	PER	3.0%	\$101,598.39	
Inspection Fee	3,386,613	PER	4.0%	\$135,464.52	
SUBTOTAL				\$3,623,676.01	
SUBTOTAL Thoroughfare Type 'D'					
Thoroughfare Type 'D' ITEM	QUANTITY	UNIT	UNIT PRICE	TOTAL	
Thoroughfare Type 'D'	24,600	SY	45.00	TOTAL \$1,107,000.00	
Thoroughfare Type 'D' ITEM 8" 4000 psi Reinf. Conc. Pvmt. w/6" Curb (48' wide) 8" Stabilized Subgrade	24,600 25,830	SY SY	45.00 2.50	TOTAL \$1,107,000.00 \$64,575.00	
Thoroughfare Type 'D' ITEM 8" 4000 psi Reinf. Conc. Pvmt. w/6" Curb (48' wide)	24,600 25,830 465	SY SY Tons	45.00 2.50 150.00	TOTAL \$1,107,000.00 \$64,575.00 \$69,741.00	
Thoroughfare Type 'D' ITEM 8" 4000 psi Reinf. Conc. Pvmt. w/6" Curb (48' wide) 8" Stabilized Subgrade Hydrated Lime Material (6% - 36#/SY) Stamped Conc. at Roundabout	24,600 25,830 465 900	SY SY Tons SY	45.00 2.50 150.00 100.00	TOTAL \$1,107,000.00 \$64,575.00 \$69,741.00 \$90,000.00	
Thoroughfare Type 'D' ITEM 8" 4000 psi Reinf. Conc. Pvmt. w/6" Curb (48' wide) 8" Stabilized Subgrade Hydrated Lime Material (6% - 36#/SY)	24,600 25,830 465 900 10	SY SY Tons SY EA	45.00 2.50 150.00 100.00 1,200.00	TOTAL \$1,107,000.00 \$64,575.00 \$69,741.00 \$90,000.00 \$12,000.00	
ITEM 8" 4000 psi Reinf. Conc. Pvmt. w/6" Curb (48' wide) 8" Stabilized Subgrade Hydrated Lime Material (6% - 36#/SY) Stamped Conc. at Roundabout Barrier Free Ramp 8' Conc. Sidewalk	24,600 25,830 465 900	SY SY Tons SY EA SF	45.00 2.50 150.00 100.00 1,200.00 5.00	TOTAL \$1,107,000.00 \$64,575.00 \$69,741.00 \$90,000.00 \$12,000.00 \$280,000.00	
ITEM 8" 4000 psi Reinf. Conc. Pvmt. w/6" Curb (48' wide) 8" Stabilized Subgrade Hydrated Lime Material (6% - 36#/SY) Stamped Conc. at Roundabout Barrier Free Ramp 8' Conc. Sidewalk Conn. To Ex. Concrete Pavement	24,600 25,830 465 900 10 56,000	SY SY Tons SY EA SF EA	45.00 2.50 150.00 100.00 1,200.00 5.00 2,500.00	TOTAL \$1,107,000.00 \$64,575.00 \$69,741.00 \$90,000.00 \$12,000.00 \$280,000.00 \$2,500.00	
ITEM 8" 4000 psi Reinf. Conc. Pvmt. w/6" Curb (48' wide) 8" Stabilized Subgrade Hydrated Lime Material (6% - 36#/SY) Stamped Conc. at Roundabout Barrier Free Ramp 8' Conc. Sidewalk Conn. To Ex. Concrete Pavement Deceleration Lane to TxDot Specs	24,600 25,830 465 900 10 56,000 1	SY SY Tons SY EA SF EA LS	45.00 2.50 150.00 100.00 1,200.00 5.00 2,500.00 200,000.00	\$1,107,000.00 \$64,575.00 \$69,741.00 \$90,000.00 \$12,000.00 \$280,000.00 \$2,500.00 \$200,000.00	
ITEM 8" 4000 psi Reinf. Conc. Pvmt. w/6" Curb (48' wide) 8" Stabilized Subgrade Hydrated Lime Material (6% - 36#/SY) Stamped Conc. at Roundabout Barrier Free Ramp 8' Conc. Sidewalk Conn. To Ex. Concrete Pavement Deceleration Lane to TxDot Specs End of Road Barricades	24,600 25,830 465 900 10 56,000	SY SY Tons SY EA SF EA LS	45.00 2.50 150.00 100.00 1,200.00 5.00 2,500.00 200,000.00	\$1,107,000.00 \$64,575.00 \$69,741.00 \$90,000.00 \$12,000.00 \$280,000.00 \$2,500.00 \$200,000.00 \$3,300.00	
ITEM 8" 4000 psi Reinf. Conc. Pvmt. w/6" Curb (48' wide) 8" Stabilized Subgrade Hydrated Lime Material (6% - 36#/SY) Stamped Conc. at Roundabout Barrier Free Ramp 8' Conc. Sidewalk Conn. To Ex. Concrete Pavement Deceleration Lane to TxDot Specs	24,600 25,830 465 900 10 56,000 1	SY SY Tons SY EA SF EA LS LF	45.00 2.50 150.00 100.00 1,200.00 5.00 2,500.00 200,000.00 30.00 2,000.00	\$1,107,000.00 \$64,575.00 \$69,741.00 \$90,000.00 \$12,000.00 \$280,000.00 \$2,500.00 \$200,000.00 \$3,300.00 \$2,000.00	
ITEM 8" 4000 psi Reinf. Conc. Pvmt. w/6" Curb (48' wide) 8" Stabilized Subgrade Hydrated Lime Material (6% - 36#/SY) Stamped Conc. at Roundabout Barrier Free Ramp 8' Conc. Sidewalk Conn. To Ex. Concrete Pavement Deceleration Lane to TxDot Specs End of Road Barricades Traffic Control During Paving Operations Conn. To Ex Asphalt Pavement	24,600 25,830 465 900 10 56,000 1 1 110 1	SY SY Tons SY EA SF EA LS LF LS	45.00 2.50 150.00 100.00 1,200.00 5.00 2,500.00 200,000.00 30.00 2,000.00 2,500.00	\$1,107,000.00 \$64,575.00 \$69,741.00 \$90,000.00 \$12,000.00 \$280,000.00 \$2,500.00 \$200,000.00 \$3,300.00 \$2,000.00 \$2,500.00	
ITEM 8" 4000 psi Reinf. Conc. Pvmt. w/6" Curb (48' wide) 8" Stabilized Subgrade Hydrated Lime Material (6% - 36#/SY) Stamped Conc. at Roundabout Barrier Free Ramp 8' Conc. Sidewalk Conn. To Ex. Concrete Pavement Deceleration Lane to TxDot Specs End of Road Barricades Traffic Control During Paving Operations Conn. To Ex Asphalt Pavement Misc. Items	24,600 25,830 465 900 10 56,000 1 1 110 1 1,833,616	SY SY Tons SY EA SF EA LS LF LS EA	45.00 2.50 150.00 100.00 1,200.00 5.00 2,500.00 200,000.00 30.00 2,000.00 2,500.00 5.0%	\$1,107,000.00 \$64,575.00 \$69,741.00 \$90,000.00 \$12,000.00 \$280,000.00 \$2,500.00 \$200,000.00 \$3,300.00 \$2,000.00 \$2,500.00 \$2,500.00 \$91,680.80	
ITEM 8" 4000 psi Reinf. Conc. Pvmt. w/6" Curb (48' wide) 8" Stabilized Subgrade Hydrated Lime Material (6% - 36#/SY) Stamped Conc. at Roundabout Barrier Free Ramp 8' Conc. Sidewalk Conn. To Ex. Concrete Pavement Deceleration Lane to TxDot Specs End of Road Barricades Traffic Control During Paving Operations Conn. To Ex Asphalt Pavement Misc. Items City Bonds	24,600 25,830 465 900 10 56,000 1 1 110 1 1,833,616 1,925,297	SY SY Tons SY EA SF EA LS LF LS EA PER	45.00 2.50 150.00 100.00 1,200.00 5.00 2,500.00 200,000.00 30.00 2,000.00 2,500.00 5.0% 3.0%	\$1,107,000.00 \$64,575.00 \$69,741.00 \$90,000.00 \$12,000.00 \$2,500.00 \$2,500.00 \$2,500.00 \$2,000.00 \$2,500.00 \$2,500.00 \$2,700.00 \$2,500.00 \$2,500.00 \$2,500.00 \$2,500.00	
ITEM 8" 4000 psi Reinf. Conc. Pvmt. w/6" Curb (48' wide) 8" Stabilized Subgrade Hydrated Lime Material (6% - 36#/SY) Stamped Conc. at Roundabout Barrier Free Ramp 8' Conc. Sidewalk Conn. To Ex. Concrete Pavement Deceleration Lane to TxDot Specs End of Road Barricades Traffic Control During Paving Operations Conn. To Ex Asphalt Pavement Misc. Items	24,600 25,830 465 900 10 56,000 1 1 110 1 1,833,616	SY SY Tons SY EA SF EA LS LF LS EA	45.00 2.50 150.00 100.00 1,200.00 5.00 2,500.00 200,000.00 30.00 2,000.00 2,500.00 5.0%	\$1,107,000.00 \$64,575.00 \$69,741.00 \$90,000.00 \$12,000.00 \$280,000.00 \$2,500.00 \$200,000.00 \$3,300.00 \$2,000.00 \$2,500.00 \$2,500.00 \$91,680.80	

FUTURE THOROUGHFARE F				\$1,200,319.70
PAVING TOTAL				\$6,884,063.28
EARTHWORK				
Clearing & Grubbing	138	AC	500.00	\$69,000.00
Unclassified Excavation	355,000	CY	3.25	\$1,153,750.00
Lot Benching/Fine Grading	390	EA	500.00	\$195,000.00
Retaining Walls	30,000	FF	12.00	\$360,000.00
Misc. Items	1,777,750	PER	10.0%	\$177,775.00
EARTHWORK TOTAL				\$1,955,525.00
EROSION CONTROL				
Open Top Inlet Protection	54	EA	250.00	\$13,500.00
Standard Inlet Protection	54	EA	250.00	\$13,500.00
8' Wide Curlex in Parkways	46,500	SY	2.50	\$116,250.00
Post-Construction Erosion Control	399	Lots	1,000.00	\$399,000.00
Stone Contruction Entrance	4	EA	4,000.00	\$16,000.00
Silt Fence	14,200	LF	2.50	\$35,500.00
Stone Overflow Structure	6	EA	4,000.00	\$24,000.00
Misc. Items	617,750	PER	5.0%	\$30,887.50
EROSION CONTROL TOTAL				\$648,637.50
OPEN SPACES (LANDSCAPE/HARDSCAPE)				
Phase 1				
Landscaping Roundabout #1 and Collector Road	1	LS	200,000.00	\$200,000.00
Landscaping Roundabout #2 and Collector Road	1	LS	400,000.00	\$400,000.00
Screening Wall and Entry Feature	1	LS	450,000.00	\$450,000.00
Landscaping & Trails for Public Park at Amenity Center	1	LS	300,000.00	\$300,000.00
Phase 2 Dog Park and Fencing	1	LS	300,000.00	\$300,000.00
Remainder of Screening Wall & Landscaping Collector	1	LS	350,000.00	\$350,000.00

_		
(7	

OPEN SPACES TOTAL				\$2,000,000.00
SOFT COSTS				
SWPPP + NOI	3	LS	1,500.00	\$4,500.00
SWPPP Inspections & Repairs	36	Months	1,000.00	\$36,000.00
Materials Testing	383	Lots	450.00	\$172,350.00
Platting	1	LS	37,000.00	\$37,000.00
Final Engineering	1	LS	470,000.00	\$470,000.00
Downstream Assessment	1	LS	30,000.00	\$30,000.00
Construction Phase Services	1	LS	60,000.00	\$60,000.00
Construction Surveying	1	LS	210,000.00	\$210,000.00
Topographic Data	1_	LS	24,000.00	\$24,000.00
Set Final Iron Rods	1	LS	19,000.00	\$19,000.00
Screening wall Adjacent to Thoroughfare (6'				
Masonry)	5,950	LF	120.00	\$714,000.00
Gas Services	383	Lots	1,200.00	\$459,600.00
Street Signs & Street Lights	1	LS	55,000.00	\$55,000.00
TCEQ Inspections	1	LS	180,000.00	\$180,000.00
QC Inspections	1	LS	90,000.00	\$90,000.00
SOFT COST TOTAL				\$2,561,450.00
TOTAL COST WITHIN PID			· ·	\$21,370,955.33
CONTINGENCY			10%	\$2,137,095.53
CONSTRUCTION MANAGEMENT FEE			4%	\$752,380.21

\$24,260,431.08

Exhibit E

Maps of Authorized Improvements



WATER LINE EXHIBIT







SANITARY SEWER EXHIBIT

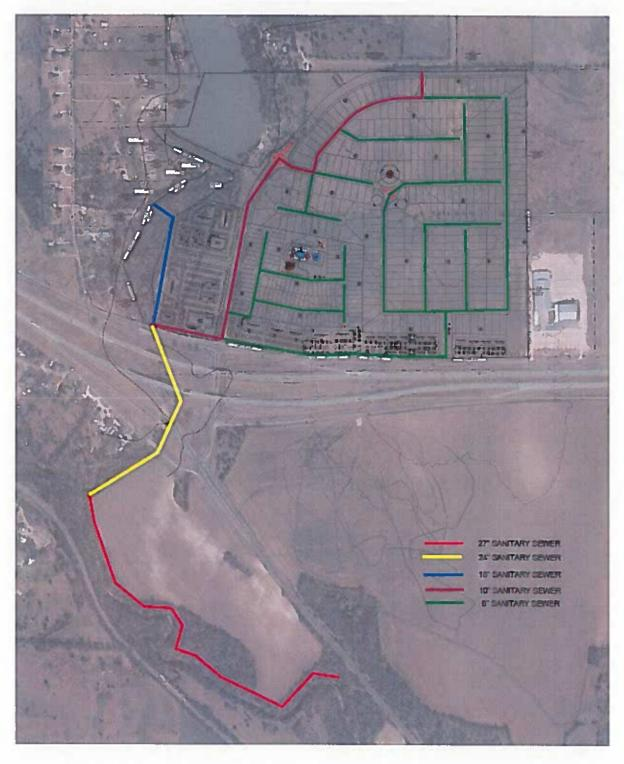


Exhibit F

Development Standards

PLANNED DEVELOPMENT REGULATIONS FOR ZDC-72-2020

General Description

Montclair Heights is a master planned community comprising of residential, retail and office uses. It will provide housing diversity in the form of single family detached homes and cottages. There will be extensive parks and open space, including a central amenity park, several pocket parks and a dog park throughout the community. The shops, restaurants and offices that are part of this development will provide employment opportunities and sustain the community with neighborhood services.

Based Zoning - Single-Family Residential-3 (SF3)

Permitted Uses - Single family detached dwellings and uses permitted in the GR, General Retail District.

Development Acreage and Density - Refer to Site Summary in Concept Plan

Single Family Residential Development Standards

Type 'A' Lots

- Minimum Lot Area 13,500 SF
- Minimum Lot Width 90' interior lot; 95' corner lot; 65' for lots with predominate frontage on a curve radius measuring along front building line
- Minimum Lot Depth 140'; 120' for lots with predominate frontage on a curve radius
- Minimum Front Yard 30'
- Minimum Rear Yard 25'
- Minimum Side Yard (interior) 10'
- Minimum Side Yard (exterior on corner lots) 15'

Article I. Type 'B' Lots

- Minimum Lot Area 12,000 SF
- Minimum Lot Width 80' interior lot; 85' corner lot; 55' for lots with predominate frontage on a curve radius measuring along front building line
- Minimum Lot Depth 140'; 120' for lots with predominate frontage on a curve radius including but not limited to Lot 20, Block I
- Minimum Front Yard 30'
- Minimum Rear Yard 25'

- Minimum Side Yard (interior) 10'
- Minimum Side Yard (exterior on corner lots) 15'

Type 'C' Lots

- Minimum Lot Area 10,000 SF
- Minimum Lot Width 70' interior lot; 75' corner lot; 55' for lots with predominate frontage on a curve radius measuring along front building line
- Minimum Lot Depth 140'; 120' for lots with predominate frontage on a curve radius
- Minimum Front Yard 30'
- Minimum Rear Yard 25'
- Minimum Side Yard (interior) 10"
- Minimum Side Yard (exterior on corner lots) 15'

Type 'D' Lots

- Minimum Lot Area 9,500 SF
- Minimum Lot Width 65' interior lot; 70' corner lot; 55' for lots with predominate frontage on a curve radius measuring along front building line
- Minimum Lot Depth 140'; 120' for lots with predominate frontage on a curve radius
- Minimum Front Yard 30'
- Minimum Rear Yard 25'
- Minimum Side Yard (interior) 7.5'
- Minimum Side Yard (exterior on corner lots) 10'

Type 'E' Lots

- Minimum Lot Area 7,250 SF
- Minimum Lot Width 50' interior lot; 55' corner lot; 40' for lots with predominate frontage on a curve radius measuring along front building line
- Minimum Lot Depth 140'; 120' for lots with predominate frontage on a curve radius
- Minimum Front Yard 30'
- Minimum Rear Yard 25'
- Minimum Side Yard (interior) 5'
- Minimum Side Yard (exterior on corner lots) 10'

•

For all Type 'A' 'B' 'C' 'D' and 'E' Lots

- Maximum Lot Coverage 50% by main and accessory buildings not including drives and walks
- Maximum Height 2 stories for the main building; 1 story for accessory buildings without garages
- Minimum Parking 2 enclosed spaces per lot
- Minimum Dwelling Unit Area 1,750 SF

- Garage Door Orientation or Placement 50% of the dwellings shall have garage doors served by side-entry or j-swing drives, or shall be 3' behind the front building face
- Maximum Garage Width Garages for 85% of total dwellings shall not exceed 50% of the total width of the house; 15% of dwellings may have garages that constitute up to 60% of the total width of the house, to allow for 3-car garages
- Minimum Roof Pitch 8:12 with laminated 3-dimensional architectural shingles with a 30 year minimum
- Minimum Number of Elevations No single building elevation shall be duplicated within 6 lots either direction on the same blockface
- Minimum Number of Design Elements Shall comply with the requirements applicable to SF3 zoning in Section 5.01, Exterior Construction Requirements of the City's Zoning Ordinance
- Landscaping Requirements Shall comply with the requirements applicable to SF3 zoning as provided in Section 5.04 of the City's Zoning Ordinance.
- Accessory Structures and Uses Shall comply with the requirements applicable to accessory structures and uses in SF3 zoning
- Masonry Exterior Construction Shall comply with the requirements applicable to single-family residential use as provided in Section 5.01 of the City's Zoning Ordinance.

Detached Residential (Cottage) Development Standards

- Minimum Lot Area 4,400 SF
- Minimum Lot Width 40' interior lot; 45' corner lot
- Minimum Lot Depth 110'
- Minimum Front Yard 10'; 20' for lots without alleys
- Minimum Rear Yard 20"; 10' for lots without alleys
- Minimum Side Yard (interior) 5'
- Minimum Side Yard (exterior on corner lots) 10'
- Maximum Lot Coverage 55% by main and accessory buildings not including drives and walks
- Maximum Height Two (2) stories; 1 story for accessory buildings
- Minimum Parking 2 enclosed spaces per dwelling units, plus 0.45 space per dwelling unit for guests
- Minimum Dwelling Unit Area 1,450 SF
- Garage Door Orientation or Placement On lots without alleys, no j-swing drives shall be required and garages shall not be required to be 3 feet behind the front building face.
- Maximum Garage Width On lots without alleys, garages shall not exceed 3 of the total width of the house. No width restriction on lots with alleys.
- Minimum Roof Pitch 8:12 with laminated 3-dimensional architectural shingles with a 30 year minimum

- Minimum Number of Elevations No single building elevation shall be duplicated within 6 lots either direction on the same blockface
- Minimum Number of Design Elements Shall comply with the requirements applicable to SF3 zoning in Section 5.01, Exterior Construction Requirements of the City's Zoning Ordinance
- Landscaping Requirements Shall comply with the requirements applicable to SF3 zoning as provided in Section 5.04 of the City's Zoning Ordinance.
- Accessory Structures and Uses Shall comply with the requirements applicable to accessory structures and uses in SF3 zoning
- Masonry Exterior Construction Shall comply with the requirements applicable to single-family residential use as provided in Section 5.01 of the City's Zoning Ordinance.

Screening and Buffer Requirements

- Along the 80' thoroughfare shall be a 6' high masonry wall and a 10' wide landscape buffer with one 3" caliper tree every 40'
- Between the General Retail and residential uses shall comply with the requirements applicable to GR zoning in Section 5.03 of the City's Zoning Ordinance

Commercial Development Standards

- The future retail, office or commercial development shall comply with the regulations applicable to General Retail (GR) District.
- Parking shall be provided as required by Section 4.03 of the City's Zoning Ordinance
- Access to the retail area along the highway frontage road will comply with TxDOT guidelines and will require drive approach permits from TxDOT
- To enhance cross access, a common access easement will be provided along most of the commercial lot frontage, where it is appropriate, parallel to the highway frontage road.
- Loading docks shall be screened from public right-of-way
- Dumpsters shall be located and screened in compliance with the City's Zoning Ordinance requirements
- Mechanical and electrical equipment shall be screened from public right-of-way
- Masonry Exterior Construction Shall comply with the requirements applicable to commercial uses as provided in Section 5.01 of the City's Zoning Ordinance.

Amenities or Improvements within Parks and Open Space:

- Pockets parks / open space among the single family residential lots
 - a. Shade trees, playground equipment and benches



- b. Trees and seasonal colors in the two open space areas that form the gateway from the 80' thoroughfare into the single-family residential lots
- Amenities Park shall have at least one (1) swimming pool and one (1) playground, plus a minimum of four (4) of the following amenities: trees, pool cabana, volleyball court, shade structures, picnic benches, grills.
- Dog Park 4' high vinyl coated chain link fence along the perimeter with benches and pet waste stations
- Detention Areas Trees planted in clusters around the ponds

Signage - The proposed signage for the residential subdivision and non-residential uses shall comply with the Sign Regulations in Section 5.08 of the City's Zoning Ordinance.

Lighting - All proposed lighting shall comply with the Lighting and Glare Standards in Section 6.03 of the City's Zoning Ordinance.

Maintenance of Private Improvements and Common Areas

The developer will establish a mandatory Homeowner's Association (HOA) to be responsible for the maintenance of the private parks, amenities, landscaping and common areas.

Exhibit G

Home Buyer Disclosure Program

The Administrator (as defined in the Service and Assessment Plan) for the PIDs shall facilitate notice to prospective homebuyers in accordance with the following minimum requirements:

- 1. Record notice of the PID in the appropriate land records for the property.
- 2. Require builders to include notice of the Single Family PID in addendum to contract on brightly colored paper.
- 3. Collect a copy of the addendum signed by each buyer in the Single Family PID from builders and provide to the City.
- 4. Require signage indicating that the property for sale is located in a special assessment district and require that such signage be located in conspicuous places in all model homes.
- 5. Prepare and provide to builders an overview of the Single Family PID for those builders to include in each sales packets.
- 6. Notify builders who estimate monthly ownership costs of the requirement that they must disclose Assessments separately with estimated property taxes.
- 7. Notify settlement companies through the builders that they are required to include Assessments on HUD 1 forms and include separately with total estimated taxes for the purpose of setting up tax escrows.
- 8. Include notice of the Single Family PID in the homeowner association documents in conspicuous bold font.
- 9. The City will include announcements of the PIDs on the City's web site.
- 10. The disclosure program shall be monitored by Developer and Administrator.

(B+16)

ORDINANCE	NO.	

AN ORDINANCE PROVIDING FOR THE VOLUNTARY ANNEXATION OF PROPERTY ID 185971, ABSTRACT 546 & 409 OF THE WM IRWIN D S GENTRY SURVEY, AND PROPERTY ID 185866, ABSTRACT 545 OF THE WM IRWIN SURVEY, APPROXIMATELY 150.11 ACRES, SITUATED EAST OF BLACK CHAMP ROAD AND NORTH OF U.S. HIGHWAY 287 BUSINESS, OF THE CITY OF WAXAHACHIE, ELLIS COUNTY, TEXAS.

BE IT ORDAINED BY THE CITY COUNCIL OF THE CITY OF WAXAHACHIE, TEXAS:

SECTION 1. That the following described land and territory lying adjacent to the City of Waxahachie and being within its extraterritorial jurisdiction (ETJ), be, and the same is hereby added and annexed to the City of Waxahachie, and that said territory hereinafter described shall hereafter be included within the boundary limits of the City of Waxahachie, at the various points contiguous to the area hereinafter described, are altered and amended so as to include said area within the corporate limits of the City of Waxahachie to-wit:

All that Property ID 185971, Abstract 546 & 409 of the WM Irwin D S Gentry Survey, and Property ID 185866, Abstract 545 of the WM Irwin Survey, situated in Ellis County, Texas, and being more particularly described in Exhibit A – Legal Description, describing portions of the annexation, made a part of hereof and attached hereto for all purposes.

SECTION 2. That the above described additional territory and area so annexed shall be a part of the City of Waxahachie, and the property so added therein shall bear its pro rata part of the taxes levied by the City of Waxahachie, and the inhabitants hereof shall be entitled to all the rights and privileges of all the citizens and shall be bound by the acts, ordinances, resolutions, and regulations of the City of Waxahachie, Texas.

SECTION 3. Municipal services shall be rendered as described in the attached Annexation Service Plan.

SECTION 4. An emergency is declared to exist, in that this annexation should be completed and made final so that the boundaries of the City shall be determined without delay, and this ordinance is effective immediately upon passage.

(15+1le)

PASSED, APPROVED AND ADOPTED on this 19th day of January, 2021.

	MAYOR	
ATTEST:		
City Secretary		

(15+14)

SERVICE PLAN FOR

PROPOSED VOLUNTARY ANNEXATION OF APPROXIMATELY 150.5 ACRES SITUATED EAST OF BLACK CHAMP ROAD AND NORTH OF U.S. HIGHWAY 287 BUSINESS

The following is a plan whereby full municipal services as defined in Section 43.056 of the Texas Local Government Code will be provided by the City of Waxahachie (the "City") in territory to be annexed, being approximately 150.11 acres of land located adjacent to the City limits, as depicted in the attached annexation exhibit.

Municipal facilities and services will be provided to the annexed area at the following levels and in accordance with the following schedule:

A. Police Protection:

The City provides municipal police protection to its residents, including routine patrols throughout the City and law enforcement services upon call. Upon the effective date of the annexation, said services will also be made available to the annexed area on the same basis as they are made available to other parts of the City with land uses and population densities similar to those reasonably contemplated or projected in the annexed area.

B. Fire Protection and Emergency Medical Services:

The City provides full-time fire protection. Upon the effective date of the annexation, said services will also be made available to the annexed area on the same basis as they are made available to other parts of the City with land uses and population densities similar to those reasonably contemplated or projected in the proposed annexation area.

The City contracts with American Medical Response ("AMR") for Emergency Medical Service. Upon the effective date of the annexation, said services will also be made available to the annexed area on the same basis as they are made available to other parts of the City with land uses and population densities similar to those reasonably contemplated or projected in the proposed annexation area.

C. Solid Waste Collection:

The City's solid waste collection is currently provided by Waste Connections ("Waste Connections"). Upon the effective date of the annexation, the City will provide solid waste collection to the annexed area on the same basis as it is made available to other parts of the city with land uses and population densities similar to those reasonably contemplated or projected in the annexed area.

D. Water and Wastewater Service and Maintenance:

The area to be annexed is an unplatted area within the City's ETJ. Portions of the area to be annexed lies within the City of Waxahachie's Water Certificate of Convenience and Necessity Service Area (Number 10915). Portions of the area to be annexed also lie within the Sardis-Lone Elm Water Supply Corporation, Water Certificate of Convenience and Necessity Service Area (Number 10058). All of the area to be annexed lies within the City of Waxahachie's Wastewater Masterplan Service Area.

At this time water and wastewater services are not available within the area, and the City does not have plans to extend services to the area. The developer will be responsible for

(5+1le)

the extension of any water and wastewater services necessary to service the property. In the event water services are extended to the property, the services within the City's Water Certificate of Convenience and Necessity Service Area will be dedicated to the City, and the City will be responsible for their maintenance and upkeep once inspected and accepted by the City. In the event wastewater services are extended to the property, the services within the City's Wastewater Masterplan Service Area will be dedicated to the City, and the City will be responsible for their maintenance and upkeep once inspected and accepted by the City.

Should City plans be changed and water and or wastewater service infrastructure be extended to this area, said services will also be made available to the annexed area on the same basis as they are made available to other parts of the City with land uses and population densities similar to those reasonably contemplated or projected in the annexed area.

E. Maintenance of Roads, Streets and Street Lighting:

The City shall begin to make provision for the maintenance of current roads and streets within the annexed areas upon the effective date of the annexation*. Such streets and roads shall be maintained in their current condition and shall be included in the City's Capital Improvements Plan for upgrading, resurfacing and/or improvement on the same basis as other areas in the City with topography, land uses and population densities similar to those reasonably contemplated or projected in the annexed area. Any such resurfacing or upgrade shall be made in accordance with current City policies or the City's Subdivision Ordinance, adopted as Ordinance 3151, and as amended from time to time.

Improvements will be made in conjunction with new development in accordance with City policies contained in the City's Subdivision Ordinance after installation and dedication of such improvements by the relevant property owner and acceptance by the City. Future streets within the annexed area will be upgraded in accordance with an approved Capital Improvements Program, as may be amended from time to time, on the same basis as other areas in the City with land uses and population densities to those reasonably contemplated or projected in the annexed area.

* State-owned facilities will continue to be maintained by the State of Texas, Department of Transportation.

F. Parks, Playgrounds and other Public Facilities and Services:

All parks, playgrounds, and other recreation facilities within the annexed area will be private property and will be the responsibility of the developer or home owner's associated to maintain. No public dedication of parks, playgrounds, and other recreation facilities will be made to the City. Property owners and residents of the annexed area may use the existing public parks, playgrounds, and other recreation facilities and services of the City on the same basis as other residents of the City.

G. Public Library Services and Other Publicly Owned Facilities, Buildings and Services:

Property owners and residents of the annexed area may use the existing public library and other publicly owned facilities, buildings, and services within the City on the same basis as other residents of the City.

(15416)

H. City Regulations and Code Enforcement

The annexed areas will upon the date of annexation, be subject to all City regulations as specified within the City of Waxahachie Code of Ordinances. Further, the City's codes and regulations will be enforced in a manner like other similar parts of the corporate city limits.

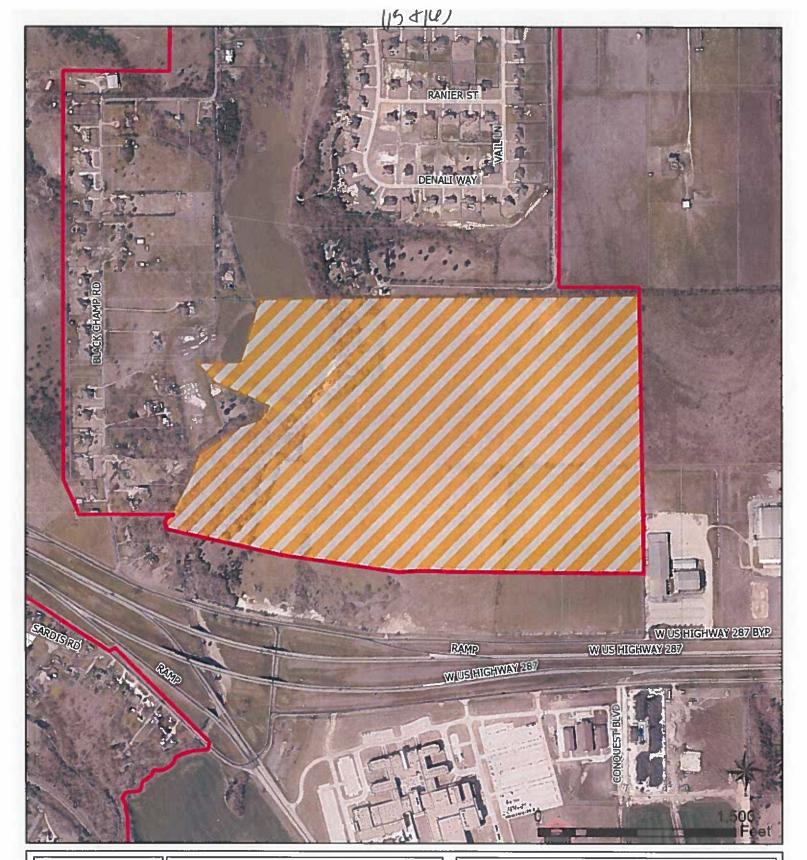
I. General Municipal Administration:

General municipal administration services will be available to the annexed area upon the effective date of the annexation. This Service Plan provides for full municipal services to the annexed area on the same basis as municipal services are made available to other parts of the City with land uses and population densities similar to those reasonably contemplated or projected in the annexed area. Further, said municipal services are equal to or greater than the services and level of such services in existence in the annexed area are immediately preceding the effective date of the annexation. This Service Plan does not constitute a right to a superior level of services in the annexed area. The City retains its authority to adjust programs on a city-wide basis to provide more effective services through changes in operating procedures and standards. The City also retains the authority to adjust services on a city-wide basis should economic or emergency circumstances dictate.

Upon annexation to the city of Waxahachie, this tract, similar to other newly annexed lands, will be assigned the Future Development (FD) zoning district designation. This zoning designation shall remain until such time as a separate zoning action by City Council has taken place to change it.

This plan is presented the 19th day of January, 2021.

Michael Scott City Manager





Montclair Heights Annexation Exhibit

Based on the Boundary/Topographic Survey provided during the 1st Submittal

Date: 12/17/2020

Legend

Montclair Heights Property

Outside City Limits - 150.11 acres

Exhibit A - Legal Description

BEING a tract of land situated in the William Irwin Survey, Abstract No. 545, and the William Irwin Survey, Abstract No. 546, and the D.S. Gentry Survey, Abstract No. 409, in Ellis County, Texas, being a portion of that same tract of land as conveyed to Carolyn J. Haman Family Limited Partnership, by deed recorded in Volume 1320, Page 58 of the Deed Records of Ellis County, Texas (D.R.E.C.T.), and being all together more particularly described by metes and bounds as follows (Bearings and distances are based on the State Plane Coordinate System, Texas North Central Zone (4202) North American Datum of 1983 (NAD 83)(US Foot) with a combined scale factor of 1.000072449):

COMMENCING at a 1/2-inch rebar found for the Southwest corner of Lot 9 of Black Champ Estates, Phase 2, an addition to Ellis County, Texas, according to the Plat thereof recorded in Cabinet C, Page 169, of the Plat Records of Ellis County, Texas (P.R.E.C.T.), same being the Northwest Corner of Lot 10 of said Black Champ Estates, Phase 2, and lying on the East right-of-way line of Black Champ Road;

THENCE North 89 Degrees 16 Minutes 14 Seconds East, departing the East right-of-way line of said Black Champ Road, with the South line of said Lot 9, a distance of 824.46 feet to a point for the Southeast corner of said Lot 9, same being the Northeast corner of said Lot 10, same being the Northernmost Northwest corner of a Common Area of said Black Champ Estates, also being the Southwest corner of a tract of land conveyed to Jimmie W. and Erin S. Hallbauer, by deed recorded in Volume 2281, Page 2078 (D.R.E.C.T.);

THENCE North 88 Degrees 54 Minutes 14 Seconds East, with the North line of said Common Area, a distance of 342.26 feet to a 1/2-inch rebar with a cap stamped "ASC" set for the Northwest corner of the herein described tract, same being the Northeast corner of said Common Area, and the POINT OF BEGINNING;

THENCE North 89 Degrees 09 Minutes 00 Seconds East, with the North line of said Carolyn J. Haman Family Limited Partnership tract, a distance of 942.96 feet to a 1/2-inch rebar found for corner;

THENCE North 89 Degrees 38 Minutes 30 Seconds East, continuing with the North line of said Carolyn J. Haman Family Limited Partnership tract, a distance of 1337.47 feet to a point for the Southwest corner of Lot 2 of Marshall Road Estates, an addition to the City of Waxahachie, Ellis County, Texas, according to the Plat thereof recorded in Cabinet C, Page 647 (P.R.E.C.T.), same being the Southeast corner of a tract of land conveyed to Leo James, and Cynthia J. Hughes, by deed recorded in Instrument No. 1728155 (D.R.E.C.T.), from which a 1/2-inch rebar found for reference bears South 89 Degrees 17 Minutes 31 Seconds West, a distance of 2.72 feet;

THENCE North 88 Degrees 46 Minutes 39 Seconds East, with the South line of said Lot 2, a distance of 619.61 feet to a 1/2-inch rebar with a cap stamped "ASC" set for the Northeast corner of said Carolyn J. Haman Family Limited Partnership tract, same being the Northwest corner of a

(15+110)

tract of land conveyed to Susan Morton Calvert, by deed recorded in Volume 1431, Page 829 (D.R.E.C.T.);

THENCE South 00 Degrees 29 Minutes 27 Seconds East, with the West line of said Calvert tract, also with the West line of Lot 2R, of Ellis County Youth Expo, an addition to the City of Waxahachie, according to the Plat thereof recorded in Cabinet G, Page 359 (P.R.E.C.T.), a total distance of 2560.93 feet to a wood right-of-way monument found for the Southeast corner of the herein described tract, and lying on the North right-of-way line of U.S. Highway No. 287 (variable width right-of-way.)

THENCE South 88 Degrees 55 Minutes 18 Seconds West, continuing with the North right-of-way line of said U.S. Highway No. 287, passing at a distance of 611.65 feet, a wood R.O.W. monument found, and continuing for a total distance of 1053.29 feet to a point for corner from which a wood R.O.W. monument found for corner bears North 79 Degrees 05 Minutes 01 Seconds West, a distance of 0.71 feet;

THENCE North 86 Degrees 30 Minutes 42 Seconds West, continuing with the North right-of-way line of said U.S. Highway No. 287, a distance of 501.60 feet to a wood R.O.W. monument found for corner;

THENCE South 88 Degrees 55 Minutes 18 Seconds West, continuing with the North right-of-way line of said U.S. Highway No. 287, a distance of 425.00 feet to a 1/2-inch rebar with a cap stamped "ASC" set for corner;

THENCE North 80 Degrees 34 Minutes 42 Seconds West, continuing with the North right-of-way line of said U.S. Highway No. 287, a distance of 1161.41 feet to point for corner from which a wood R.O.W. monument found bears North 71 Degrees 37 Minutes 16 Seconds East, a distance of 0.70 feet;

THENCE North 73 Degrees 06 Minutes 12 Seconds West, continuing with the North right-of-way line of said U.S. Highway No. 287, a distance of 354.46 feet to a 1/2-inch rebar with a cap stamped "ASC" set for the Southeast corner of Lot 18 of said Black Champ Estates, Phase 2;

THENCE departing the North right-of-way line of said U.S. Highway 287, with the East line of said Black Champ Estates, Phase 2, the following courses and distances to 1/2-inch rebar's with cap's stamped "ASC" set for corner:

North 19 Degrees 53 Minutes 42 Seconds West, a distance of 550.08 feet;

North 28 Degrees 43 Minutes 18 Seconds East, a distance of 377.39 feet;

North 21 Degrees 09 Minutes 18 Seconds East, a distance of 229.42 feet;

North 57 Degrees 37 Minutes 18 Seconds East, a distance of 173.26 feet;

(15+14)

North 57 Degrees 05 Minutes 18 Seconds East, a distance of 205.18 feet;

North 70 Degrees 03 Minutes 29 Seconds East, a distance of 137.90 feet;

North 45 Degrees 54 Minutes 16 Seconds East, a distance of 91.79 feet;

North 26 Degrees 18 Minutes 01 Seconds East, a distance of 45.92 feet;

North 66 Degrees 37 Minutes 36 Seconds West, a distance of 450.33 feet;

North 42 Degrees 43 Minutes 46 Seconds West, a distance of 203.87 feet;

North 89 Degrees 16 Minutes 14 Seconds East, a distance of 333.49 feet;

THENCE North 17 Degrees 16 Minutes 14 Seconds East, with the East line of said Common Area, a distance of 500.83 feet to the **POINT OF BEGINNING** and containing a total of 8,209,099 square feet, or 188.455 acres of land, more or less.

(11)

Planning & Zoning Department Zoning Staff Report

Case: ZDC-72-2020



MEETING DATE(S)

Planning & Zoning Commission:

January 12, 2021

City Council:

January 19, 2021 (continued from December 21, 2020 City

Council meeting)

ACTION SINCE INITIAL STAFF REPORT

At the Planning & Zoning Commission meeting, held December 15, 2020, the Commission voted 7-0 to recommend denial of case number ZDC-72-2020.

At the December 21, 2020 City Council meeting, due to the applicant making significant changes to the Concept Plan from the Planning and Zoning meeting to the City Council meeting, City Council voted 5-0 to return the case (ZDC-72-2020) to the Planning and Zoning Commission for review at the January 12, 2021 Planning and Zoning meeting.

At the Planning & Zoning Commission meeting, held January 12, 2021, the Commission voted 6-0 to recommend denial of case number ZDC-72-2020.

*It should be noted that this request is for a Planned Development (PD) Concept Plan. The second part of the PD process is the Detailed Site Plan. If the Concept Plan ordinance is adopted, then the applicant's Detailed Site Plan will be administratively reviewed and can be approved in accordance with the Concept Plan.

CAPTION

Public Hearing on a request by Phillip Fisher, Macatee Engineering LLC, for a **Zoning Change** from a Future Development and General Retail zoning district to Planned Development-Mixed-Use Residential, located W of 2374 W Highway 287 Bypass (Property IDs 185971, 185972, 185886, 185978) - Owner: CAROLYN J HAMAN (ZDC-72-2020)

APPLICANT REQUEST

The applicant is requesting approval of a Planned Development to allow development of single family homes, cottage style homes, retail/office, and park/open space on 188.46 acres.

*The proposed zoning change is contingent upon City Council approving the proposed annexation case (ANX-DNX-145-2020) for this property. City Council is scheduled to take action on the item on January 19, 2021.

CASE INFORMATION

Applicant:

Terrance Jobe, Alluvium Development

Property Owner(s):

Carolyn Haman

Site Acreage:

188.46 acres

Current Zoning:

Future Development & General Retail

Requested Zoning:

Planned Development-Mixed Use Residential

SUBJECT PROPERTY

General Location:

West of 2374 W Highway 287 Bypass

Parcel ID Number(s):

185971, 185972, 185886, 185978

Existing Use:

Currently Undeveloped

Development History:

N/A

Table 1: Adjoining Zoning & Uses

Direction	Zoning	Current Use
North	N/A (Ellis County)	Single Family Residences
East	SF1 & PD-C	Undeveloped Land & Cowboy Church of Ellis County
South		US Highway 287
West	N/A (Ellis County)	Single Family Residences

Future Land Use Plan:

Low Density Residential and Highway Commercial

Comprehensive Plan:

Low Density Residential: This category is representative of smaller single family homes and some duplex units. The majority of Waxahachie's current development is of similar density. It is appropriate to have approximately 3.5 dwelling

units per acre.

Highway Commercial: Highway Commercial areas are intended to allow for traditional commercial land sues, but such uses should be developed to a higher standard. For example, outside storage may be permitted, but would have to be screened and not visible from the road. In addition, a more limited array of commercial uses would be permitted. Hotels, motels, and car dealerships would be permitted, for example, but manufactured home sales and self-storage buildings would not. The idea is for these areas to show a positive image of Waxahachie and make visitors want to travel into the main part of the City.

(11)

Thoroughfare Plan:

The subject property is accessible via US Highway 287 Service Road.

Site Image:



PLANNING ANALYSIS

Purpose of Request:

The applicant is requesting approval of a Planned Development to allow development of single family homes, cottage style homes, retail/office, and park/open space on 188.46 acres. Per the City of Waxahachie Zoning Ordinance, the Planned Development requires approval from City Council.

Proposed Use:

The purpose of this Planned Development district is to create zoning that will allow the development of 394 total lots. Of which, 296 lots will fall within the categories A, B, C, D, and E (as identified on the attached PD Concept Plan and listed in the "Proposed Planned Development Regulations" section of the staff report below) and 98 lots will be developed as 40' wide "Cottage Style" lots. Four general retail tracts are also proposed adjacent to Highway 287 and the proposed thoroughfares.

The applicant intends to create a walkable, interactive and high-end development by creating several open spaces, including pocket parks, a 3.5 acre amenity park, and a dog park.

<u>Staff Note:</u> The proposed zoning change is contingent upon City Council approving the proposed annexation case (ANX-DNX-145-2020) for this property. City Council is scheduled to take action on the item on January 19, 2021.

CHANGES FROM THE 12/21/20 CC MEETING

- Removal of alleys for majority of the Type A-E lots and a small number of the Cottage lots.
 - Alleys reduced from 77% to 34%
- Total lots within the Planned Development increased from 384 to 394
- Type B lots decreased from 17 to 9
- Type C lots decreased from 70 to 65
- Type D lots:
 - Minimum lot area for Type D lots increased from 9,150 to 9,500 with the removal of alleys.
 - Type D lots increased from 117 to 131
 - Lot depth increased from 120 ft. to 140 ft.

- Type E lots increased from 61 to 68
- Cottage lots increased from 96 to 98

Proposed Planned Development Regulations

*Items highlighted in bold indicates a variation request from the Single Family-3 (SF3) requirements.

Type 'A' Lots

- Minimum Lot Area 13.500 SF
- Minimum Lot Width 90' interior lot; 95' corner lot; 65' for lots with predominate frontage on a curve radius measuring along front building line
- Minimum Lot Depth 140'; 120' for lots with predominate frontage on a curve radius
- Minimum Front Yard 30'
- Minimum Rear Yard 25'
- Minimum Side Yard (interior) 10'
- Minimum Side Yard (exterior on corner lots) 15'

Type 'B' Lots

- Minimum Lot Area 12,000 SF
- Minimum Lot Width 80' interior lot; 85' corner lot; 55' for lots with predominate frontage on a curve radius measuring along front building line
- Minimum Lot Depth 140'; 120' for lots with predominate frontage on a curve radius
- Minimum Front Yard 30'
- Minimum Rear Yard 25'
- Minimum Side Yard (interior) 10'
- Minimum Side Yard (exterior on corner lots) 15'

Type 'C' Lots

- Minimum Lot Area 10,000 SF
- Minimum Lot Width 70' interior lot; 75' corner lot; 55' for lots with predominate frontage on a curve radius measuring along front building line
- Minimum Lot Depth 140'; 120' for lots with predominate frontage on a curve radius
- Minimum Front Yard 30'
- Minimum Rear Yard 25'
- Minimum Side Yard (interior) 10"
- Minimum Side Yard (exterior on corner lots) 15'

Type 'D' Lots

- Minimum Lot Area 9,500 SF
- Minimum Lot Width 65' interior lot; 70' corner lot; 55' for lots with predominate frontage on a curve radius measuring along front building line
- Minimum Lot Depth 140'; 120' for lots with predominate frontage on a curve radius
- Minimum Front Yard 30'
- Minimum Rear Yard 25'
- Minimum Side Yard (interior) 7.5'
- Minimum Side Yard (exterior on corner lots) 10'

Type 'E' Lots

- Minimum Lot Area 7,250 SF
- Minimum Lot Width 50' interior lot; 55' corner lot; 40' for lots with predominate frontage on a curve radius measuring along front building line
- Minimum Lot Depth 140'; 120' for lots with predominate frontage on a curve radius
- Minimum Front Yard 30'
- Minimum Rear Yard 25'
- Minimum Side Yard (interior) 5'
- Minimum Side Yard (exterior on corner lots) 10'

For all Type 'A' 'B' 'C' 'D' and 'E' Lots

- Maximum Lot Coverage 50% by main and accessory buildings not including drives and walks
- Maximum Height 2 stories for the main building; 1 story for accessory buildings without garages
- Minimum Parking 2 enclosed spaces per lot
- Minimum Dwelling Unit Area 1,750 SF
- Garage Door Orientation or Placement 50% of the dwellings shall have garage doors served by side-entry or j-swing drives, or shall be 3' behind the front building face
- Maximum Garage Width Garages for 85% of total dwellings shall not exceed 50% of the total width of the house; 15% of dwellings may have garages that constitute up to 60% of the total width of the house, to allow for 3-car garages
- Minimum Roof Pitch 8:12 with laminated 3-dimensional architectural shingles with a 30 year minimum
- Minimum Number of Elevations No single building elevation shall be duplicated within 6 lots either direction on the same blockface
- Minimum Number of Design Elements Shall comply with the requirements applicable to
 SF3 zoning in Section 5.01, Exterior Construction Requirements of the City's Zoning Ordinance
- Landscaping Requirements Shall comply with the requirements applicable to SF3 zoning as provided in Section 5.04 of the City's Zoning Ordinance.
- Accessory Structures and Uses Shall comply with the requirements applicable to accessory structures and uses in SF3 zoning
- Masonry Exterior Construction Shall comply with the requirements applicable to single-family residential use as provided in Section 5.01 of the City's Zoning Ordinance.

Detached Residential (Cottage) Development Standards

*It should be noted that the City of Waxahachie Zoning Ordinance does not contain regulations regarding cottage lots.

- Minimum Lot Area 4,400 SF
- Minimum Lot Width 40' interior lot; 45' corner lot
- Minimum Lot Depth 110'
- Minimum Front Yard 10'; 20' for lots without alleys
- Minimum Rear Yard 20"; 10' for lots without alleys
- Minimum Side Yard (interior) 5'
- Minimum Side Yard (exterior on corner lots) 10'
- Maximum Lot Coverage 55% by main and accessory buildings not including drives and walks
- Maximum Height Two (2) stories; 1 story for accessory buildings

(11)

- Minimum Parking 2 enclosed spaces per dwelling units, plus 0.45 space per dwelling unit for guests
- Minimum Dwelling Unit Area 1,450 SF
- Garage Door Orientation or Placement On lots without alleys, no j-swing drives shall be required and garages shall not be required to be 3 feet behind the front building face.
- Maximum Garage Width On lots without alleys, garages shall not exceed ¾ of the total width
 of the house. No width restriction on lots with alleys.
- Minimum Roof Pitch 8:12 with laminated 3-dimensional architectural shingles with a 30 year
- Minimum Number of Elevations No single building elevation shall be duplicated within 6 lots either direction on the same blockface
- Minimum Number of Design Elements Shall comply with the requirements applicable to
 SF3 zoning in Section 5.01, Exterior Construction Requirements of the City's Zoning Ordinance
- Landscaping Requirements Shall comply with the requirements applicable to SF3 zoning as provided in Section 5.04 of the City's Zoning Ordinance.
- Accessory Structures and Uses Shall comply with the requirements applicable to accessory structures and uses in SF3 zoning
- Masonry Exterior Construction Shall comply with the requirements applicable to single-family residential use as provided in Section 5.01 of the City's Zoning Ordinance.

Screening and Buffer Requirements

- Along the 80' thoroughfare shall be a 6' high masonry wall and a 10' wide landscape buffer with one 3" caliper tree every 40'
- Between the General Retail and residential uses shall comply with the requirements applicable to GR zoning in Section 5.03 of the City's Zoning Ordinance

Commercial Development Standards

- The future retail, office or commercial development shall comply with the regulations applicable to General Retail (GR) District.
- Parking shall be provided as required by Section 4.03 of the City's Zoning Ordinance
- Access to the retail area along the highway frontage road will comply with TxDOT guidelines and will require drive approach permits from TxDOT
- To enhance cross access, a common access easement will be provided along most of the commercial lot frontage, where it is appropriate, parallel to the highway frontage road.
- Loading docks shall be screened from public right-of-way
- Dumpsters shall be located and screened in compliance with the City's Zoning Ordinance requirements
- Mechanical and electrical equipment shall be screened from public right-of-way
- Masonry Exterior Construction Shall comply with the requirements applicable to commercial uses as provided in Section 5.01 of the City's Zoning Ordinance.

Amenities or Improvements within Parks and Open Space:

- Pockets parks / open space among the single family residential lots -
- a. Shade trees, playground equipment and benches
- b. Trees and seasonal colors in the two open space areas that form the gateway from the 80' thoroughfare into the single-family residential lots

- Amenities Park shall have at least one (1) swimming pool and one (1) playground, plus a minimum of four (4) of the following amenities: trees, pool cabana, volleyball court, shade structures, picnic benches, grills.
- Dog Park 4' high vinyl coated chain link fence along the perimeter with benches and pet waste stations
- Detention Areas Trees planted in clusters around the ponds

The Concept Plan depicts a development that includes amenities such as:

- Parks/Open Space
- Amenity Ponds

Conformance with the Comprehensive Plan:

The proposed development is consistent with the following goals and objectives in the 2016 Comprehensive Plan Addendum:

- Growth Strategies Goal 1: Encourage the most desirable, efficient use of land while maintaining and enhancing local aesthetics.
- Growth Strategies Goal 2: Encourage a balance of land uses to serve the needs
 of citizens and to ensure a diverse economic base
- Growth Strategies Goal 12: Promote growth of the community where infrastructure exists.
- Growth Strategies Goal 15: Identify areas for strategic annexations to occur.

Development Standards:

Allowed uses shall be those provided within the City of Waxahachie Zoning Ordinance with additional changes listed below.

Permitted Uses:

- Single family
- Cottage style homes
- Retail/Office
- Park/Open Space

SPECIAL EXCEPTION/VARIANCE REQUEST:

Lot Size

The minimum lot size requirement per SF3 zoning is 10,000 sq. ft.

- Type D Lots: The applicant is proposing a minimum lot size of 9,500 sq. ft.
- Type E Lots: The applicant is proposing a minimum lot size of 7,250 sq. ft.

Lot Width

The minimum lot width requirement per SF3 zoning is 80ft.

- Type A Lots: The applicant is proposing a minimum lot width of 65' for lots with predominate frontage on a curve radius measuring along front building line
- Type B Lots: The applicant is proposing a minimum lot width of 55' for lots with predominate frontage on a curve radius measuring along front building line
- Type C Lots: The applicant is proposing a minimum lot width of 70' interior lot; 75' corner lot;
 55' for lots with predominate frontage on a curve radius measuring along front building line
- Type D Lots: The applicant is proposing a minimum lot width of 65' interior lot; 70' corner lot;
 55' for lots with predominate frontage on a curve radius measuring along front building line

(11)

Type E Lots: The applicant is proposing a minimum lot width of 50' interior lot; 55' corner lot;
 40' for lots with predominate frontage on a curve radius measuring along front building line

Side Yard Setback

The minimum side yard setback requirement per SF3 zoning is 10ft. (15ft. adjacent to ROW)

- Type D Lots: The applicant is proposing a minimum side yard setback of 7.5ft. and 10ft. on corner lots.
- Type E Lots: The applicant is proposing a minimum side yard setback of 5ft. and 10ft. on corner lots.

Garage Setback

Garages shall be setback 25ft. from the front property line

The applicant is proposing 20ft. setback for garages for cottage lots without alleys

Garage Width

The garage width for single family residential shall not be more than 50% of the total width of the house

- For Type 'A' thru 'E' Lots, max. width will apply to 85% of the dwellings; 15% may have garages up to 60% of the total width of the house to allow for 3-car garages
- For Cottage Lots without alleys, garage shall not exceed ¾ of the total width of the house

Garage Door Orientation

If the width of the lot allows, 50% of all dwellings shall have garages with at least one of the following: rear entry; j-swing drive or garage 3' behind the front building face

 Due to the 40' lot width, Cottage Lots without alleys will not be able to comply with these requirements

PUBLIC NOTIFICATIONS

To comply with State law contained in Local Government Code Chapter 211 and the City's public hearing notice requirements, 19 notices were mailed to property owners within 200 feet of the request. In addition, a notice was published in the Waxahachie Sun and a sign was visibly posted at the property.

PROPERTY OWNER NOTIFICATION RESPONSES

Inside 200ft. Notification Area: Staff received two (2) letters of opposition within the 200ft. notification area.

Outside 200ft. Notification Area: Staff received one (1) letter of opposition, and two (2) letters of support outside of the 200ft. notification area.

RECOMMENDATION

Based on the details provided in this Staff Report and the present status of the documents subject to the request, the Planning and Zoning Department recommends:

DenialApproval, as presented.

Approval, per the following comments:

 If approved, a mutually agreed upon Development Agreement must be signed by the applicant.

ATTACHED EXHIBITS

- 1. Property Owner Notification Responses
- 2. Ordinance
- 3. Planned Development Regulations
- 4. Location Exhibit
- 5. Concept Plan
- 6. Park Concept Plans

APPLICANT REQUIREMENTS

- 1. If approved by City Council, within 30 days the applicant shall provide the Planning Department one revised electronic plan set that incorporates all comments.
- 2. Once the revised plans are provided, staff will verify all outstanding comments were satisfied.
 - a. If comments were not satisfied, then applicant will be notified to make corrections.
 - b. If all comments satisfied, applicant shall provide a set of drawings that incorporate all comments.

STAFF CONTACT INFORMATION

Prepared by:
Colby Collins
Senior Planner
ccollins@waxahachie.com

Reviewed by:
Shon Brooks, AICP
Director of Planning
sbrooks@waxahachie.com

Conn. 20C-72-3020 Responses Received Inside Required 2007 Hotelscalus Area Thomast R. Connes 2

100								
Transmitted.		forwage	Lager Description	Descrip Address	Design Chr. 1	Server's States	Denne's ZP	Physical Address
	HAMAN CAROLYN JEE HAMAN CAROLYN FAMLY LID FRINS		545 WIM BOWIN 28.00 ACRES	3608 GAREZA DE VACA CIRE	IEANC?	TH	75052	HIGHWAY 247 WAXAHACHIE TX 75165
	CALVERT SUSAN M	47.507	645 WM SRWIN 47 507 ACRES	PO BOX ESS	WAXAHACHE	TX	76100	FM 884 WAXAHACHE TX 75167
18597†	HAMAN CARCLYN JEJE HAMAN CARCLYN FAMILY PRITIP	130,179	846 408 WM RIWIN D B GENTRY 130 179 ACRES	3808 CABEZA DE VACA CIR	IRVING	TX.	75062	HICHWAY 287 WAXAHACHE EX 75/65
185072	HAMAN CAROLYN J EÆ HAMAN CAROLYN FAMILY LTD PRTNS	25.30	540 WM RWW 25 39 ACRES	3808 CABEZA DE VACA CIR	IRVING	TH	75082	HIGHWAY 207 WAXAHACHIE TX 75105
185.074	HALLBALER JAME W & ERIN S	2.54	548 L JIRWIN 2.54 ACRES	3846 BLACK CHAMP RE)	MOLOTHIAN	TH	70005	3840 BLACK CHAMP RD WAXAHACHE TX 75187
185975	HUGHES LEO J & CYNTIGA J		546 L JIRWIN 33 121 ACRES	2481 MARSHALL RD	WAXAHACHIE	TH	75167	2451 MARSHALL RD WAXAHACHE TX 75 HIZ
185976	HAMAN CARCLYN JEJE HAMAN CARCLYN FAMILY L1D PRINS	6.0	645 WM IRWIN 64 ACRES	JIDB CABEZA DE VACA CIR	RYNG	TX	75002	HIGHWAY 287 WAXAHACHIE TX 75185
197951	BYARS RANDY L & JANES F	4 \$31	TR 1 BLACK CHAMP ESTS 4 631 ACRES	4270 BLACK CHAMP RD	MOLOTHIAN	174	78005	4770 BLACK CHAMP REI WAXAHACHIE TX 75167
TOURTH	TICERTOON	2.104	DOT STRUMEN CHAMP ESTS PROF S TRUMS	ATOM BLACK CHARLE NO	THE CONTROL	18	THORS	CONTRACT CHAMP RETWINDOWN ON TX 75 HET
	BICYMS PHILIP H	.50m	LOT IS BLACK CHAMP ESTS PHIZ 2,095 AC.	ACCOUNT ACA CHAMP HO	THE COLUMN	IX.	79000	4230 BLACK CHAMP RD WALMHACHE, DX 75:167
190016	LINDSEY MICHAEL S & VIVO	2 601	LOT 16 BLACK CHAMP ESTS PH 2 2 KH AC	4410 BLACK CHAMP RD	MELOTHAN	TH	70005	44 NO BLACK CHAMP RO WAXAMACHEE TX 75-H27
1988017	DAVIES CYNTHA		LOT 17 BLACK CHAMP ESTS PH 2 2.001 AC	4430 BLACK CHAMP RD	MICLOTHIAN	TH	70065	4430 BLACK CHAMP REI WAXAHACHE TX 75167
189018	HULSEY ZACHARY N.A. CHRISTINA V	279	LOT 18 BLACK CHAMP ESTS PH 2 IZ 78 AC	4450 BLACK CHAMP RD	MOLOTHIAN	£16	79065	4450 BLACK CHAMP RD WAXAHACHE TX 75167
198022	BROWN MARK R	4	LOT 11 BLACK CHAMP ESTS PH 2 4 B AC	4970 BLACK CHAMP RD	MERLITHIAM	TX	79005	4070 BLACK CHAMP RD WAXAHACHEE TX 75167
190023	STIEPHOFF FAMILY LIVING TRUST CHARLES VIA MARY ESTIEPHOFF TRUSTEES	5 723	LOT 12 BLACK CHAMP ESTS PH 2 B.725 AC	4230 BLACKCHAMP RD	MEDICITHIAN	TR.	70055	4230 BLACK CHAMP RO WAXAHACHE TX 75167
190031	BLACK CHAMP ESTATES HOMEOWHERS ASSOCICED MARK BROWN	3.867	BLACK CHAMP EST PH 3 COMMON AREA 3 867 ACRES	4070 BLACK CHAMP RD	BRICLOTHIAN	TX	Tecros	BLACK CHAMP RD WAXAHACHRE TX 78167
200405	FEDORIKO THLIDY E	26.294	§ MARSHALL RD ESTS 26 201 ACRES	7357 MARSHALL RD	WAXAHACHIE	3.8	75167	2367 MARSHALL RD WAXAHACHIE TX 75167
	FEDORIO TRUDY E	28.566	2 MARSHALL RD ESTS 26 558 ACRES	2367 MARSHALL RD	WAXAHACHIE	TX	75167	MARSHALL RD WAXAHACHE TX 75167
219310	COWBOY BAPTIST CHURCH OF MIDLOTHIAN	8 916	LOT W PT 2R ELLIS COUNTY YOUTH EXPO 8 818 AC	2374 W HICHWAY 267 BYP	WAXAHACHIE	TX	75167	2374 W HICHWAY 267 BYPASS. WAXAHACHIE TX 75 HS7

Case ZDC-72-2020 Responses Received OUTSIDE Required 200' Notification Area Support: 2 Oppose: 1

PropertyID	Owner's Name	Physical Address
241486	JIM AND SHELIA HOOD	3841 BLACKCHAMP RD
225711	CHRIS NOWELS	3811 BLACKCHAMP RD
241487	PATRICK AND CHRISTI DAVIDSON	3851 BLACKCHAMP RD



City of Waxahachie, Texas Notice of Public Hearing Case Number: <u>ZDC-72-2020</u>

ROZIER RICHARD 4250 BLACK CHAMP RD MIDLOTHIAN, TX 76065 RECEIVED NOV = 4 2020

The Waxahachie Planning & Zoning Commission will hold a Public Hearing on Tuesday, November 10, 2020 at 7:00 p.m. and the Waxahachie City Council will hold a Public Hearing on Monday, November 16, 2020 at 7:00 p.m. in the Council Chamber at the Waxahachie City Hall, 401 South Rogers Street, Waxahachie, Texas to consider the following:

 Request by Phillip Fisher, Macatee Engineering LLC, for a Zoning Change from a Future Development and General Retail zoning district to Planned Development-Mixed-Use Residential, located W of 2374 W Highway 287 Bypass (Property IDs 185971, 185972, 185886, 185978) - Owner: CAROLYN J HAMAN (ZDC-72-2020)

You received this notice because your property is within the area of notification as required by law. As an interested party you are welcome to make your views known by attending the hearings. If you cannot attend the hearings, you may express your views by filling in and returning the bottom portion of this notice. Please contact the Planning Department at (469) 309-4290 or via email: Planning@Waxahachie.com for additional information on this request.

Case Number: ZDC-72-2020

City Reference: 199014

Your response to this notification is optional. If you choose to respond, please return this form by 5:00 P.M. on Wednesday, November 4, 2020 to ensure inclusion in the Agenda Packet. Forms can be e-mailed to Planning@Waxahachie.com or you may drop off/mail your form to City of Waxahachie, Attention: Planning, 401 South Rogers Street, Waxahachie, TX 75165.

SUPPORT

OPPOSE

Comments:

11/2 /2020

Date

415D Black Champ R.

It is a crime to knowingly submit a false zoning reply form. (Texas Penal Code 37.10)

If you are not the addressee at the top of this form, but would like to submit a response, please contact the City for a blank form.

City Council and P&Z Commission,

I am writing today to express my opposition to zoning case ZDC-72-2020. As you know the Proposed Planned Development know as Montclair Heights is very dense single-family homes with poorly planned office/retail. Let me say from the time we purchased our property 16 years ago we have always known and understood that the property would develop one day. We are not opposed to its development but feel that the current proposal is not the highest and best use for the property. Below are some reasons why we feel this way.

- 1. Current Zoning: Approximately 500 ft. along HWY 287 is in the city and is zoned GR. The developer proposes to build small office and retail across the front with less than 200 ft. deep in most places. This is 60% less retail than envisioned in the current plan. Given the large institutional uses east and the new high school across the highway to the south, the city should stay with its desire for substantial GR.
- 2. Density: The developer proposes to construct 399 homes on just 120 acres. 105 houses on just 20 acres. The residential that adjoins this property is all large rural lots. The smallest is 1 acer while many are much larger. The properties within 200 ft. to the west are on average over 4 acres. This development is too crowded and in keeping with the nature of existing homes.
- 3. Cottages: This is not a zoning category that currently exists in the city's zoning ordinance. Small houses on 4,000 sq. ft. is extremely dense. On a 40 ft. wide lot the maximum width of a house would be 25 ft. This is smaller than a double wide mobile home.
- 4. SF3: The 294 lots listed as SF3 do not meet the minimum requirement for width and the side setbacks.
- 5. Need for Annexation: If the developer follows county requirements for single family, city zoning and boundary there is no need for annexation. As you are aware county development regulations require a minimum of one acre for a residential home. The adjoining properties has been developed under this standard. The only reason the developer is requesting to be annexed is to get as many lots as possible on as few acers as possible.
- 6. Retail Development: The retail development on the west side of the proposed development is very speculative. The property allocated for this development has extreme differences in elevation, making it expensive to develop.
- 7. Classic Transect Development: Long held as a standard of development and zoning philosophy. This concept calls for a dense urban core transitioning to less dense rural residential and agricultural as you move out from the core. This is not that!

Again, we understand this property will develop but this proposal is too dense and does not come close to meeting the current zoning goals for this property. We respectfully request that the city deny this requested zoning and annexation.

Sincerely, Richard Rozier





City of Waxahachie, Texas Notice of Public Hearing Case Number: ZDC-72-2020

BLEVINS PHILLIP M 4290 BLACK CHAMP RD MIDLOTHIAN, TX 76065

The Waxahachie Planning & Zoning Commission will hold a Public Hearing on Tuesday, November 10, 2020 at 7:00 p.m. and the Waxahachie City Council will hold a Public Hearing on Monday, November 16, 2020 at 7:00 p.m. in the Council Chamber at the Waxahachie City Hall, 401 South Rogers Street, Waxahachie, Texas to consider the following:

 Request by Phillip Fisher, Macatee Engineering LLC, for a Zoning Change from a Future Development and General Retail zoning district to Planned Development-Mixed-Use Residential, located W of 2374 W Highway 287 Bypass (Property IDs 185971, 185972, 185886, 185978) - Owner: CAROLYN J HAMAN (ZDC-72-2020)

You received this notice because your property is within the area of notification as required by law. As an interested party you are welcome to make your views known by attending the hearings. If you cannot attend the hearings, you may express your views by filling in and returning the bottom portion of this notice. Please contact the Planning Department at (469) 309-4290 or via email: Planning@Waxahachie.com for additional information on this request.

Case Number: ZDC-72-2020 City Reference: 199015

Your response to this notification is optional. If you choose to respond, please return this form by 5:00 P.M. on *Wednesday*, *November 4, 2020* to ensure inclusion in the Agenda Packet. Forms can be e-mailed to Planning@Waxahachie.com or you may drop off/mail your form to City of Waxahachie, Attention: Planning, 401 South Rogers Street, Waxahachie, TX 75165.

SUPPORT	OPPOSE
Comments:	about solential negative impact
My Concerns are	apour gotarra negatur empao
to thy moresty valo	LO 4 TENEGRE
(Full Ble	12/17/20
Signature	AZQO BLACK CHAMP RD
PHILLIP BLEVINS	MIDLOTHIAN, TX, 76065
Printed Name and Title	Address



Wright, Destiny

From:

sheliahood1203@sbcglobal.net

Sent:

Wednesday, November 4, 2020 2:22 PM

To:

Planning@waxahachie.com

Subject:

Case Number: ZDC-72-2020

I am writing to express our opposition to the above referenced case. While myself and my neighbors on Blackchamp Road recognized that the property would certainly be developed some day, we did not imagine nor do we welcome the proposed density level of the Proposed Planned Development of Montclair Heights.

In addition to a poorly planned and thought out office a retail space, the size and density of the housing development is certainly not in keeping with the surrounding residential areas of minimum acre properties and as much as 5 acre properties. This certainly feels like the opposite of a Classic Transect Development plan.

Not only is the housing density not in keeping with the surrounding residential areas, but the proposed tiny cottages on extremely small lots is certainly outside the purview of good municipal planning in this area. It appears the only reason annexation has been proposed is in order to skirt the county requirement of 1 acre lots.

As residents of the area, we make our purchasing decisions with a certain amount of faith, trust and confidence in City Council and officials to make decisions based on the best and highest use of the properties using proven and accepted planning models and not based on profit margins of the developers.

We look forward to future plans for much more fitting development in this area and respectfully and earnestly request you deny this proposal for zoning and annexation.

Jim and Shelia Hood 3841 Blackchamp Rd. Midlothian, TX 76065 972-809-4711

Outside Notification Area

To the honorable, Planning Director, Planning and Zoning Committee, and City Council,

I want all parties to know I am in support of ZCC-72-2020 - Montclair Heights PD.

I am the owner of the property located at the address of 3811 Blackchamp Rd. Midlothian, TX 76065.

RECEIVED DEC 1 5 2020

Approximate Acreage: 2.5 acres

Thank you,

Outside Notification Area

Chris Nowels

Wright, Destiny

From:

Christi Davidson <cpdavidson04@gmail.com>

Sent:

Tuesday, January 12, 2021 10:07 AM

To: Subject:

Planning@waxahachie.com
Opposition letter to Case ZDC-72-2020

RECEIVED JAN 1 2 2021

Outside Notification Area
PID: 24 (487)

City Council and Planning & Zoning Commission,

I would like to express my opposition to the zoning case number *ZDC-72-2020*. I am extremely concerned with the proposed development. I live at 3851 Black Champ Road. My husband and I spent over a year looking for the right property in Waxahachie/Midlothian. Prior to building our home on Black champ Road, we had built a home and lived on Northgate Drive in Waxahachie for twenty years. Being a resident of Waxahachie for so long, I have witnessed many changes. When we went in search of a quieter and larger property, we didn't' realize how difficult that would be to find in Waxahachie. What I found in my lengthy search is that Waxahachie has an over-saturated market with dense sub-divisions of single-family and multi family homes. It seemed everywhere I looked; I could not find many options for a minimum of one-acre lots. Fast-forward to building our home on a peaceful one-acre lot, right outside the city limits.

I oppose this project in its current form. I understand the property on 287 will be developed at some point, but I agree with my neighbors that the current proposal is not the best use of the property and should be denied.

What I oppose is the developer proposing construction of 399 homes on 120 acres. This is proposed in close proximity to a semi-rural community where the homeowners chose to live on 1-4 acre lots. Before you approve such a misuse of land, would you personally like to live that close to people? Over 100 houses built on just 20 acres? Please consider the nature of why people living on Black Champ and in the surrounding neighborhood chose to build their homes with space in mind. This proposed development completely compromises that.

We completely understand that the land will be developed at some point, we just ask that you require it to be developed the right way with the right project. Please deny this change to the zoning and annexation and hold the developer to the standards that should be required of this area.

Sincerely,

Patrick and Christi Davidson

ORDINANCE NO.	

AN ORDINANCE AUTHORIZING A ZONING CHANGE FROM FUTURE DEVELOPMENT (FD) AND GENERAL RETAIL (GR) TO PLANNED DEVELOPMENT-MIXED USE RESIDENTIAL (PD-MUR), LOCATED WEST OF 2374 W HIGHWAY 287 BYPASS, IN THE CITY OF WAXAHACHIE, ELLIS COUNTY, TEXAS, BEING 188.46 ACRES KNOWN AS A PORTION OF PROPERTY ID 185971, 185972, 185886, 185978, AND ORDERING THE CHANGING OF THE ZONING MAP THEREOF IN ACCORDANCE WITH SAID CHANGE.

BE IT ORDAINED BY THE CITY COUNCIL OF THE CITY OF WAXAHACHIE, TEXAS:

WHEREAS, the City Council of the City of Waxahachie having heretofore adopted a zoning ordinance and map showing the classification of the various property located within the city limits of said City; and

WHEREAS, a proper application for a PD, with Concept Plan has been made in accordance with the zoning ordinances in the City of Waxahachie and said application has been assigned case number ZDC-72-2020. Said application, having been referred to the Planning and Zoning (P&Z) Commission for their final report, was recommended by the P&Z Commission for zoning change denial of the subject property from FD & GR to PD-MUR, with Concept Plan; and

WHEREAS, proper notification has been published for the time and in the manner as prescribed by the city ordinance of the City of Waxahachie for a public hearing thereon; and

WHEREAS, a proper hearing was held as required by law and the Council having heard all arguments for and against said zoning amendment;

NOW, THEREFORE, this property is rezoned from FD & GR to PD-MUR, with Concept Plan in order to facilitate development of the subject property in a manner that allows single family homes, cottage style homes, retail/office/restaurant, and park/open space uses on the following property: a portion of Property ID 185971, 185972, 185886, 185978, which is shown on Exhibit A, Concept Plan shown as Exhibit B, and Park Concept Plan shown as Exhibit C.

PLANNED DEVELOPMENT

Purpose and Intent

The purpose of this planned development to create a mixed use development that includes single family homes, cottage style homes, retail/office/restaurant, and park/open space uses, and to establish appropriate restrictions and development controls necessary to ensure predictable land development, safe and efficient vehicular and pedestrian circulation, compatible uses of land and compliance with appropriate design standards.

Development Standards

All development on land located within the boundaries of this Planned Development District shall adhere to the rules and regulations set forth in this Ordinance/Development Agreement/Planned Development Regulations. The locations of buildings, driveways, parking areas, amenity areas, trails, fencing, and other common areas shall substantially conform to the locations shown on the approved Concept Plan (Exhibit B), and Park Concept Plan (Exhibit C).

Development Regulations

- 1. A mutually agreed upon Development Agreement will be required for the property.
- 2. The Concept Plan shall conform as approved by the City Council under case number ZDC-72-2020.
- 3. Any zoning, land use requirement, or restriction not contained within this zoning Ordinance/Development Agreement/Planned Development Regulations shall conform to those requirements and/or standards prescribed in Concept Plan (Exhibit B), and Park Concept Plan (Exhibit C). Where regulations are not specified in Exhibits B, C, or in this Ordinance/Development Agreement/Planned Development Regulations, the regulations of Mixed Use Residential zoning of the City of Waxahachie Zoning Ordinance shall apply to this development.
- 4. A detailed Site Plan packet shall be administratively reviewed and approved in accordance with the Concept Plan.
- The development shall maintain compliance with all Federal, State and Local regulations; including, but not necessarily limited to, all applicable standards and regulations of the City of Waxahachie Municipal Code and City of Waxahachie Zoning Ordinance.

An emergency is declared to exist in that needed and approved improvements will be unnecessarily delayed if this ordinance is not effective upon passage and this ordinance is to be effective upon passage.

The zoning map of the City of Waxahachie is hereby authorized and directed to be demarked in accordance therewith.

PASSED, APPROVED, AND ADOPTED on this 19th day of January, 2021.

	MAYOR	
ATTEST:		
City Secretary		

PLANNED DEVELOPMENT REGULATIONS FOR ZDC-72-2020

General Description

Montclair Heights is a master planned community comprising of residential, retail and office uses. It will provide housing diversity in the form of single family detached homes and cottages. There will be extensive parks and open space, including a central amenity park, several pocket parks and a dog park throughout the community. The shops, restaurants and offices that are part of this development will provide employment opportunities and sustain the community with neighborhood services.

Based Zoning - Single-Family Residential-3 (SF3)

Permitted Uses - Single family detached dwellings and uses permitted in the GR, General Retail District.

Development Acreage and Density - Refer to Site Summary in Concept Plan

Single Family Residential Development Standards

Type 'A' Lots

- Minimum Lot Area 13,500 SF
- Minimum Lot Width 90' interior lot; 95' corner lot; 65' for lots with predominate frontage on a curve radius measuring along front building line
- Minimum Lot Depth 140'; 120' for lots with predominate frontage on a curve radius
- Minimum Front Yard 30'
- Minimum Rear Yard 25'
- Minimum Side Yard (interior) 10'
- Minimum Side Yard (exterior on corner lots) 15'

Type 'B' Lots

- Minimum Lot Area 12,000 SF
- Minimum Lot Width 80' interior lot; 85' corner lot; 55' for lots with predominate frontage on a curve radius measuring along front building line
- Minimum Lot Depth 140'; 120' for lots with predominate frontage on a curve radius including but not limited to Lot 20, Block I
- Minimum Front Yard 30'
- Minimum Rear Yard 25'
- Minimum Side Yard (interior) 10'
- Minimum Side Yard (exterior on corner lots) 15'



Type 'C' Lots

- Minimum Lot Area 10,000 SF
- Minimum Lot Width 70' interior lot; 75' corner lot; 55' for lots with predominate frontage on a curve radius measuring along front building line
- Minimum Lot Depth 140'; 120' for lots with predominate frontage on a curve radius
- Minimum Front Yard 30'
- Minimum Rear Yard 25'
- Minimum Side Yard (interior) 10"
- Minimum Side Yard (exterior on corner lots) 15'

Type 'D' Lots

- Minimum Lot Area 9,500 SF
- Minimum Lot Width 65' interior lot; 70' corner lot; 55' for lots with predominate frontage on a curve radius measuring along front building line
- Minimum Lot Depth 140'; 120' for lots with predominate frontage on a curve radius
- Minimum Front Yard 30'
- Minimum Rear Yard 25'
- Minimum Side Yard (interior) 7.5'
- Minimum Side Yard (exterior on corner lots) 10'

Type 'E' Lots

- Minimum Lot Area 7,250 SF
- Minimum Lot Width 50' interior lot; 55' corner lot; 40' for lots with predominate frontage on a curve radius measuring along front building line
- Minimum Lot Depth 140'; 120' for lots with predominate frontage on a curve radius
- Minimum Front Yard 30'
- Minimum Rear Yard 25'
- Minimum Side Yard (interior) 5'
- Minimum Side Yard (exterior on corner lots) 10'

For all Type 'A' 'B' 'C' 'D' and 'E' Lots

- Maximum Lot Coverage 50% by main and accessory buildings not including drives and walks
- Maximum Height 2 stories for the main building; 1 story for accessory buildings without garages
- Minimum Parking 2 enclosed spaces per lot
- Minimum Dwelling Unit Area 1,750 SF

- Garage Door Orientation or Placement 50% of the dwellings shall have garage doors served by side-entry or j-swing drives, or shall be 3' behind the front building face
- Maximum Garage Width Garages for 85% of total dwellings shall not exceed 50% of the total width of the house; 15% of dwellings may have garages that constitute up to 60% of the total width of the house, to allow for 3-car garages
- Minimum Roof Pitch 8:12 with laminated 3-dimensional architectural shingles with a 30 year minimum
- Minimum Number of Elevations No single building elevation shall be duplicated within 6 lots either direction on the same blockface
- Minimum Number of Design Elements Shall comply with the requirements applicable to SF3 zoning in Section 5.01, Exterior Construction Requirements of the City's Zoning Ordinance
- Landscaping Requirements Shall comply with the requirements applicable to SF3 zoning as provided in Section 5.04 of the City's Zoning Ordinance.
- Accessory Structures and Uses Shall comply with the requirements applicable to accessory structures and uses in SF3 zoning
- Masonry Exterior Construction Shall comply with the requirements applicable to single-family residential use as provided in Section 5.01 of the City's Zoning Ordinance.

Detached Residential (Cottage) Development Standards

- Minimum Lot Area 4,400 SF
- Minimum Lot Width 40' interior lot; 45' corner lot
- Minimum Lot Depth 110'
- Minimum Front Yard 10'; 20' for lots without alleys
- Minimum Rear Yard 20"; 10' for lots without alleys
- Minimum Side Yard (interior) 5'
- Minimum Side Yard (exterior on corner lots) 10'
- Maximum Lot Coverage 55% by main and accessory buildings not including drives and walks
- Maximum Height Two (2) stories; 1 story for accessory buildings
- Minimum Parking 2 enclosed spaces per dwelling units, plus 0.45 space per dwelling unit for guests
- Minimum Dwelling Unit Area 1,450 SF
- Garage Door Orientation or Placement On lots without alleys, no j-swing drives shall be required and garages shall not be required to be 3 feet behind the front building face.
- Maximum Garage Width On lots without alleys, garages shall not exceed ¾ of the total width of the house. No width restriction on lots with alleys.
- Minimum Roof Pitch 8:12 with laminated 3-dimensional architectural shingles with a 30 year minimum

- Minimum Number of Elevations No single building elevation shall be duplicated within 6 lots either direction on the same blockface
- Minimum Number of Design Elements Shall comply with the requirements applicable to SF3 zoning in Section 5.01, Exterior Construction Requirements of the City's Zoning Ordinance
- Landscaping Requirements Shall comply with the requirements applicable to SF3 zoning as provided in Section 5.04 of the City's Zoning Ordinance.
- Accessory Structures and Uses Shall comply with the requirements applicable to accessory structures and uses in SF3 zoning
- Masonry Exterior Construction Shall comply with the requirements applicable to single-family residential use as provided in Section 5.01 of the City's Zoning Ordinance.

Screening and Buffer Requirements

- Along the 80' thoroughfare shall be a 6' high masonry wall and a 10' wide landscape buffer with one 3" caliper tree every 40'
- Between the General Retail and residential uses shall comply with the requirements applicable to GR zoning in Section 5.03 of the City's Zoning Ordinance

Commercial Development Standards

- The future retail, office or commercial development shall comply with the regulations applicable to General Retail (GR) District.
- Parking shall be provided as required by Section 4.03 of the City's Zoning Ordinance
- Access to the retail area along the highway frontage road will comply with TxDOT guidelines and will require drive approach permits from TxDOT
- To enhance cross access, a common access easement will be provided along most of the commercial lot frontage, where it is appropriate, parallel to the highway frontage road.
- Loading docks shall be screened from public right-of-way
- Dumpsters shall be located and screened in compliance with the City's Zoning Ordinance requirements
- Mechanical and electrical equipment shall be screened from public right-of-way
- Masonry Exterior Construction Shall comply with the requirements applicable to commercial uses as provided in Section 5.01 of the City's Zoning Ordinance.

Amenities or Improvements within Parks and Open Space:

- Pockets parks / open space among the single family residential lots
 - a. Shade trees, playground equipment and benches

- b. Trees and seasonal colors in the two open space areas that form the gateway from the 80' thoroughfare into the single-family residential lots
- Amenities Park shall have at least one (1) swimming pool and one (1) playground, plus a
 minimum of four (4) of the following amenities: trees, pool cabana, volleyball court, shade
 structures, picnic benches, grills.
- Dog Park 4' high vinyl coated chain link fence along the perimeter with benches and pet waste stations
- Detention Areas Trees planted in clusters around the ponds

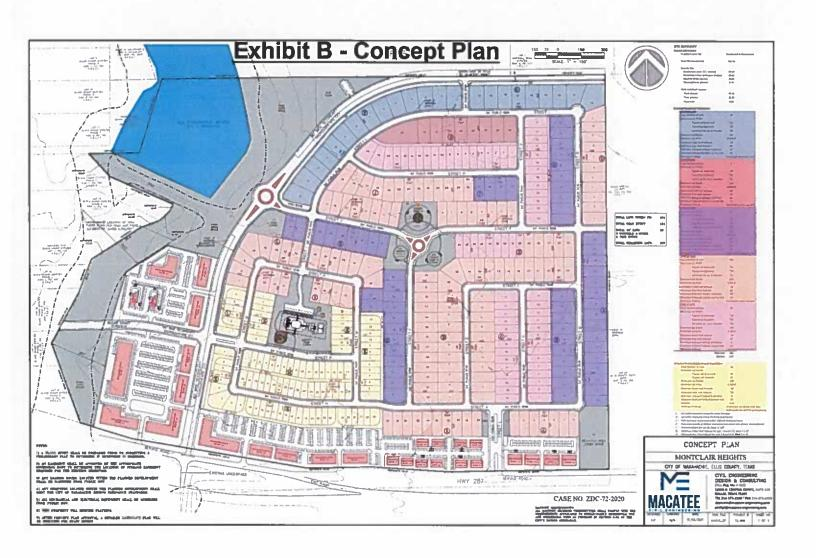
Signage - The proposed signage for the residential subdivision and non-residential uses shall comply with the Sign Regulations in Section 5.08 of the City's Zoning Ordinance.

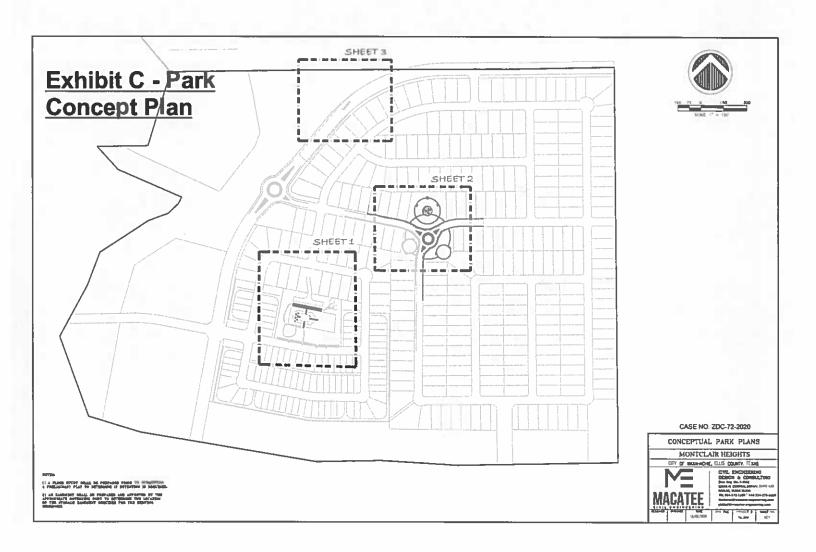
Lighting - All proposed lighting shall comply with the Lighting and Glare Standards in Section 6.03 of the City's Zoning Ordinance.

Maintenance of Private Improvements and Common Areas

The developer will establish a mandatory Homeowner's Association (HOA) to be responsible for the maintenance of the private parks, amenities, landscaping and common areas.













плусконня вханеця

Exhibit C - Park Concept Plan CASE NO. ZDC-72-2020

CONCEPTUAL PARK PLANS

MONTCLAIR HEIGHTS



CIVIL DOGSHEEMEND SEEMEN & CONSTITUTION OF THE PROPERTY AND THE PROPERTY AND THE PROPERTY OF T

POTES

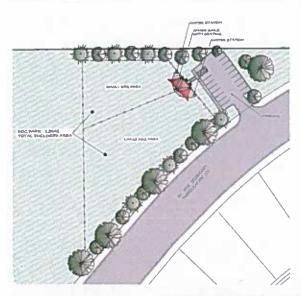
() A PARTIE STEEP SHALL ON PERPANSE FROM THE PROSECTION

A PERLECUCATE PLAY TO ACTUMINED IN SECURITY

() AND ADMINISTRY OBJECTS FOR THE APPROPRIATE CONTRIBUTION FOR THE PROSECUTION OF THE PROSECUTION OF THE SECURITY OF THE CONTRIBUTION OF THE PROSECUTION OF THE SECURITY OF THE CONTRIBUTION OF THE PROSECUTION OF THE SECURITY OF THE CONTRIBUTION OF THE PROSECUTION OF THE CONTRIBUTION OF THE PROSECUTION OF THE CONTRIBUTION OF THE SECURITY OF THE CONTRIBUTION OF THE PROSECUTION OF THE CONTRIBUTION OF THE SECURITY OF THE CONTRIBUTION OF THE PROSECUTION OF THE SECURITY OF THE SECURI



Exhibit C - Park Concept Plan









CASE NO. ZDC-72-2020

CONCEPTUAL PARK PLANS



) A PLAND DICTOR DELLAL DE PERFANDO FOUDE TO STRUCTYPIO-PRINCICAMOT PLAZ TO DECIMINADO SE OCCUPATION TO GASCIMIO LA PERFANCICATO REAL REF PROPEDIO AND APPEAR OF THE PROPERTY CONTRIBUTION CONTRIBUTION THE LOCATION OF THE STRUCKE EXPERIENT CONCERNO FOR THE EXCUSTOR-CONTRIBUTION.

(19)

Planning & Zoning Department Zoning Staff Report

Case: ZDC-159-2020



MEETING DATE(S)

Planning & Zoning Commission:

January 12, 2021

City Council:

January 19, 2021 (continued from December 21, 2020 City

Council meeting)

ACTION SINCE INITIAL STAFF REPORT

At the Planning & Zoning Commission meeting, held December 15, 2020, the Commission voted 7-0 to recommend denial of case number ZDC-159-2020.

At the December 21, 2020 City Council meeting, due to the applicant making significant changes to the Concept Plan from the Planning and Zoning meeting to the City Council meeting, City Council voted 5-0 to return the case (ZDC-159-2020) to the Planning and Zoning Commission for review at the January 12, 2021 Planning and Zoning meeting.

At the Planning & Zoning Commission meeting, held January 12, 2021, the Commission voted 6-0 to recommend approval of case number ZDC-159-2020, subject to staff comments.

*It should be noted that this request is for a Planned Development (PD) Concept Plan. The second part of the PD process is the Detailed Site Plan. If the Concept Plan ordinance is adopted, then the applicant's Detailed Site Plan will be administratively reviewed and can be approved in accordance with the Concept Plan.

CAPTION

Public Hearing on a request by Nicholas Balsamo, Kalterra Capital Partners, for a **Zoning Change** from a Multiple-Family Residential-2 zoning district to Planned Development-Multiple-Family Residential-2, located near the SW corner of Park Place Blvd at Garden Valley Pkwy (Property ID 275563) - Owner: KALTERRA CAPITAL PARTNERS LLC (ZDC-159-2020)

APPLICANT REQUEST

The applicant is requesting approval of a Planned Development to allow for construction of 184 multifamily residential units on approximately 12.9 acres.

CASE INFORMATION

Applicant:

Clint Nolen, Kalterra Capital Partners, LLC

Property Owner(s):

Kalterra Capital Partners, LLC

Site Acreage:

13.17 acres

Current Zoning:

MF2

(19)

Requested Zoning:

PD-MF2

SUBJECT PROPERTY

General Location:

SW corner of Park Place Blvd at Garden Valley Pkwy

Parcel ID Number(s):

275563

Existing Use:

Currently Undeveloped

Development History:

N/A

Table 1: Adjoining Zoning & Uses

Direction	Zoning	Current Use
North	PD-SF2	Park Place Phase 2
East	NS	Promise Child Development Center
South	PD-MF2	The Hamilton at Garden Valley
West	MF2	Park Place Apartments

Future Land Use Plan:

Low Density Residential and Public/Semi-Public

Comprehensive Plan:

Low Density Residential: This category is representative of smaller single family homes and some duplex units. The majority of Waxahachie's current development is of similar density. It is appropriate to have approximately 3.5 dwelling units per acre.

Public/Semi-Public: This land use category includes uses that are educational, governmental or institutional in nature. This type of land use is generally permitted within any area, therefore, only the current Public/Semi-Public uses are shown on the map.

Thoroughfare Plan:

The subject property is accessible via Park Place Blvd.



Site Image:

PLANNING ANALYSIS

Purpose of Request:

The purpose of this request is to create a multi-family residential development within a Multi-Family zoning district. The existing zoning permits multi-family development, however, the applicant seeks variance requests to allow for the development.

Proposed Use:

The applicant is requesting approval for a Planned Development to accommodate development of a 184 unit multi-family residential complex on 12.9 acres located at the Southwest corner of Park Place Blvd and Garden Valley Pkwy. The development will consist of four (4) apartment buildings with a maximum height of three (3) stories. If approved, the project is anticipated to be constructed in a single phase, with construction expected to commence approximately one year from zoning approval.

CHANGES FROM THE 12/21/20 CC MEETING

- Increased unit count from 175 to 184
 - o One Bedroom: 122 to 128 units
 - o Two Bedroom: 53 to 56 units
- Note: Due to the increased unit count, the required parking for the development increased from 262.5 to 276 total spaces and 138 attached garages.
- Increased landscape screening between Building 1 and the day care.
- Increased density to 14.30 DU per acre (Orig. 13.57 DU per acre)
- Decreased side setback to 50 ft. along eastern boundary (Orig. 100 ft. along eastern boundary;
 30 ft. proposed along western boundary)
- Building length for Building 1 increased from 282 ft. to 307 ft.

The Concept Plan depicts a residential development that includes elements such as (but not limited to):

- Pool
- Community Green Space
- Dog Park
- Walk/Jog Trail
- Resident Clubhouse (Fitness Center, Coffee Bar, Conference Room, Game Room, Mail Room, Bicycle Storage/Repair)

Conformance with the Comprehensive Plan:

Residential developments can include low density residential, medium density residential, and high density residential. The proposed development is consistent with the following goals and objectives in the 2016 Comprehensive Plan Addendum:

- Growth Strategies Goal 1: Encourage the most desirable, efficient use of land while maintaining and enhancing local aesthetics.
- Growth Strategies Goal 12: Promote growth of the community where infrastructure exists.

Development Standards:

The applicant is proposing a base zoning district of Multi Family-2 (MF2). Allowed uses shall be those provided within the City of Waxahachie Zoning Ordinance for Multi Family-2 with additional changes listed below.

Permitted Uses:

Multi-Family Apartments

Table 2: Proposed Multi-Family Residential (per MF2 standards)

Items highlighted in bold do not meet the City of Waxahachie MF2 requirements

Standard	City of Waxahachie	The Fitzgerald	Meets
Max. Density	18 DU per acre	Updated to 14.30 DU per acre (orig. 13.57 DU per acre)	Yes
Min. Lot Area (SF)	2,420 SF/Unit	2,741 SF/Unit	Yes
Min. Dwelling Unit (SF)	1 Bedroom – 600 2 Bedroom – 700	1 Bedroom – 650 2 Bedroom – 950	Yes
Max. Unit Count	232	Updated to 184 (orig. 175)	Yes
Min. Lot Width	60 ft.	705 ft.	Yes
Min. Lot Depth	120 ft.	250 ft.	Yes
Min. Front Setback	75 ft. if over two stories (adj. to SF)	75 ft.	Yes
Min. Interior Setback	100 ft. if over 2 stories (adj. to MF or non res.)	Updated to 50 ft. along eastern boundary (orig. 100 ft. along eastern boundary; 30 ft. along western boundary)	No
Min. Rear Setback	75 ft. if over two stories	30 ft.	No
Max. Height	3 stories (main structure); 1 story (accessory structure)	3 stories (main structure); 1 story (accessory structure)	Yes
Max. Lot Coverage	40%	38%	Yes
Parking	Updated to 276 total (orig. 262.5) Updated to 138 attached enclosed garages (orig. 131.25)	Total: 276 spaces (orig. 267) 138 surface area (orig. 135) 69 attached garages (orig. 66) 69 carports (orig. 66)	No

Note: Per the Elevation/Façade Plan, the exterior of the façade will consist of stucco and stone.

Table 3: Apartment Unit Breakdown

Unit Description	Unit Count	Percentage Breakdown
1 Bedroom/1 Bath	128 (orig. 122)	70%
2 Bedroom/2 Bath	56 (orig. 53)	30%
Total	184	100%

NEIGHBORHOOD OUTREACH/KEY DATES

9/25/20 - Initial neighborhood meeting (via Zoom) / pre-design meeting to discuss feedback on Park Place Apartments and opportunities to improve next project.

10/28/20 - Neighborhood meeting (via Zoom) to review and agree on proposed Site Plan in response to comments received at 9/25/20 meeting.

(19)

11/5/20 - Application made to city proposing Planned Development (PD) based on agreed site plan outlining specific improvements proposed and variances requested.

12/1/20 - Neighborhood meeting (via Zoom) to update on status of application, review of latest site plan, 3D-colored renderings, and updated PD.

12/15/20 - At the December 15, 2020 Planning and Zoning meeting, the Planning and Zoning Commission requested that the applicant revise the submitted plan(s) for the proposed development to further address the commissions concerns, as well as be more conducive to the surrounding area. Per the commission's request, changes were made by the applicant.

12/17/20 - Per the Planning and Zoning Commission request, the applicant submitted revised plans to staff to address the Planning and Zoning Commission's concerns.

12/21/20 - At the December 21, 2020 City Council meeting, due to the applicant making significant changes to the Concept Plan from the Planning and Zoning meeting to the City Council meeting, City Council voted 5-0 to return the case (ZDC-000159-2020) to the Planning and Zoning Commission for review at the January 12, 2021 Planning and Zoning meeting.

1/11/21 - Applicant submitted updated revisions to staff for the January 12, 2021 Planning and Zoning meeting.

1/12/21 - At the Planning & Zoning Commission meeting, held January 12, 2021, the Commission voted 6-0 to recommend approval of case number ZDC-159-2020, subject to staff comments.

PUBLIC NOTIFICATIONS

To comply with State law contained in Local Government Code Chapter 211 and the City's public hearing notice requirements, <u>32</u> notices were mailed to property owners within 200 feet of the request. In addition, a notice was published in the Waxahachie Sun and a sign was visibly posted at the property.

PROPERTY OWNER NOTIFICATION RESPONSES

Staff has received four (4) letters of support and three (3) letters of opposition for the proposed development.

Special Exception/Variance Request:

Side Setback

For Multi-Family zoning, any side setback adjacent to Multi-Family or Nonresidential shall be 100 ft.

 The applicant is proposing a side yard setback of 30 ft. along the western boundary of the property, and a 50 ft. setback along the eastern boundary.

Rear Setback

For Multi-Family zoning, any rear setback over two stories shall be a minimum of 75 ft.

The applicant is proposing rear yard setback of 30 ft.

Parking (Garages)

The applicant is required to provide 50% attached enclosed garages of the required parking for the site.

- The applicant is proposing 25% attached enclosed garages (69) of the 138 required attached enclosed garages.
 - The applicant also intends to provide 25% carports (69) for the development.

Roof Pitch

The minimum roof pitch allowed for MF2 zoning is 7:12.

• The applicant is proposing a roof pitch of 4:12.

Screening

Due to being adjacent to Multi-Family zoning (along the side and rear of the property), a min. 6ft. masonry wall is required.

• The applicant is proposing a 6 ft. ornamental iron fence with masonry columns spaced every 30 ft.

Building Length

No Mutli Family building length shall exceed 200 ft. in length.

The applicant is requesting a building length of 307' for the main clubhouse building

RECOMMENDATION

Based on the details provided in this Staff Report and the present status of the documents subject to the request, the Planning and Zoning Department recommends:

☐ Denial

Approval, as presented.

Approval, per the following comments:

 A mutually agreed upon Development Agreement shall be required for the development.

ATTACHED EXHIBITS

- 1. Property Owner Notification Responses
- 2. Development Agreement/Ordinance
- 3. Location Exhibit
- 4. Planned Development Packet

APPLICANT REQUIREMENTS

- If approved by City Council, within 30 days the applicant shall provide the Planning Department one revised electronic plan set that incorporates all comments.
- Once the revised plans are provided, staff will verify all outstanding comments were satisfied.
 - a. If comments were not satisfied, then applicant will be notified to make corrections.
 - b. If all comments satisfied, applicant shall provide a set of drawings that incorporate all comments.

STAFF CONTACT INFORMATION

Prepared by:
Colby Collins
Senior Planner
ccollins@waxahachie.com

Reviewed by:
Shon Brooks, AICP
Director of Planning
sbrooks@waxahachie.com

(19)

Cano (DC-159-203) Responses Respond (SVM Nothcates Assa States A. Cannon 1

and the	Dreed fans	Janian .	Total Basiciphia	Descript Address	Design State 13	Secret Street	Decree 5 III	Photos Address.
	WARANICHE COMMENTY DEVELOPMENT COMP		LOT IR BROADIE AD ROAD SPORTS COMPLEX IN 35 AC	PO 80x 757	WAXAHACHE	TX	75148	101 BROADHEAD RD WAZAHACHE TH 75165
	DAVISON JANE, A	# 1942	I I GARCEN VALLEY RANCH PHI B 1912 ACRES	185 VALLEY BANCH CT	WAXAHACHE	TX.	TE HAS	HIS VALLEY RANCH CT WASANACHE TX 75 166
	CNERO HERRERA & BREHOA		Z I GARGEN VALLEY GANCH PHIL & 1912 ACRES	113 VALLEY RANCH CT	WAXAMACHE	22	75166	TES VALLEY RANCH CT WARANACHE TH JENS
12246	MERCER LABRY WAYNE & BRANA LEY.		3 GARDEN VALLET RANCH PH F B 1641 ACRES	111 VALLEY BANCH CT	WAXAMACHEE	131	75.105	THE VALLEY BANCH CT WARANACHUP TO THEIR
32247	DELEGIN ARTURO L 6 EMILY A	0.3100	LOT I BLK I GANDEN VALLEY BANCH PH I BUNN AC	100 VALLEY BANCH CT	WALMWACHE	TX	25165	HIS VALLEY BANCH OT WAXAHACHE THE PARK
2346	SOULES HELDDY	B 1313	LOT B BLK II GARDEN VALLEY RANCH PH 1 8 1313 AC	134 VALLEY RANCH DR	WAXAMACHE	78	75106	131 VALLEY RANCH DR WAXAHACHE 1x 75165
2348	DETERMINATION	0 1313	LOT FISHER GARDEN VALLEY RANCH PH1 # 1313 AC	129 WALLEY RANGE DR	WAZAHACHE	12	75166	129 VALLEY RANCH DR WAXAHACHE TX 75165
2366	LUTTRALL DETTE JO	0 1313	B & GARDEN VALLEY RANCH PH 1 B 1313 ACRES	127 VALLEY BANCH DR	WAXAMACHIE	Ex	75106	127 VALLEY BANCH DR WAXAHAZHE TX 75 HS.
2361	SARZA LORI A	8 1667	NA GARDEN VALLET BANCH PH 1 B 1067 ACRES	125 VALLEY BANCH DIS	WAXAHACHE	13	P5165	125 VALLEY RANCH DR WAXANACHE 12 75105
2362	GOLTER GARY A & JOY BURN & ALF & GOLTER	E 10E2	LOT 10 BLK & CARDEN VALLEY BANCH PH 1 6 YOU AC	LUI COYOTE PLAN	WATAHACHE	12	75.164	IZI VALLEY RANCH DR WAXANACHE TE TEIGL
2763	VICIONY ACHIE	8.1057	LOT 11 BLK 6 GARDEN VALLEY BANCH PH 1 B 1967 AC	E3E SARAL VO RO	MELOTIMAN	TH	TODAK	121 VALLEY BANGO DE WAZAMACHE EZ TEMA
	SEYMORE JON & JEMMPER	6 1667	LOT SERLE & SMERRY VALLEY RANCH PHIL & HIST AC	STERNONCH N DIE	WARRACHE	72	75166	THE WALLEY RANGED OR WALKINGCOME TO THE MA
CHOICE.	THE RESIDENCE OF THE PERSON NAMED IN COLUMN TWO IS NOT THE PERSON NAMED IN COLUMN TWO IS NAMED IN COLUMN	EUR	TOTAL PROFESSIONAL PROFESSION STORES	THE SALES THE SECOND STREET	WATERSTON.	- 10	2000	THE REAL PROPERTY OF THE PARTY OF THE PARTY.
	GARDEN VALLEY RANCH HOME DWHERS ASSOCIATION CAD GOODWIN MANAGEMENT INC		LOT PT IN BUT I GARDEN VALLEY AMERITY CENTER REV & 75 AC	PG 803 301316	Al/STOL	TX	P1730	THE CARGE IN VALLEY FRAME WARRANGE OF THE PAR
2230	CAMERN VALLEY APARTMENT'S LLC	419	6 JB A A ADAMS 110 ACRES	STYL BANKLING ST STE THE	BALLAS	178	75719	THE PARK PLACE BLVD WARANACHIE TE PANS
DMT.	THEODIMITEE	100	THE REPORT OF THE PARTY AND ADDRESS OF THE PARTY OF THE P	PORCE OF THE PROPERTY OF THE P	MERCONSE	100	TOTAL .	THE PERSON NAMED IN COLUMN TWO IS NOT THE OWNER. THE PERSON NAMED IN COLUMN TWO IS NOT THE OWNER.
	BALVADOR FAMILY HIS DINGS LTD		LOT 1 BLIL 1 PARK PLACE PH 2 386 AC	COMP IN BITE RESTATE HIGHWAY MA	WAXANACHIE	TX	PENS	NO SCIETH STARTH WAXAMACHE TX TAMA
1858	PERMANEL OF A PERMANENTE	8.197	LOT 2 SLK 1 PARK PLACE PH 7 L197 AC	902 NORTH STAR LN	MANAGER	TX	7566.5	HOT MORTH STAR LIN BRAZAHACHIE TH 75 MG
8758	BROCK DIE A C & B ELIZABETH	0 190	LOT 3 BLK 1 PARK PLACE PH 2 198 AC	104 HORTH STAFF LIN	WAZAHACHE	18	75166	654 NORTH STAR IN WAXANACHE SY 25 MA
8701	THOMAS MEDIAZI, N	6.216	LOT 1 IN IS 3 PARK PLACE PN 2 216 AC	101 BLUE MCKIN DR	WAXAHACHE	18	75.105	101 BLUE MOON OF WAXAHACHE TX 75 HA
878Z	LEST TEMPS R & CASSANDRA B	9,193	LOT 2 SUL 3 PARK PLACE PH 2 HIZ AC	103 BLUE MOION DIR	WARANACHE	TH	75165	HIS BLUE MICKINER WARMACHEE IN THIS
8783	ADAMS PALLA	6 192	LCT 3 GLK 3 PARK PLACE PH 2 192 AC	TES GLUE MOON DR	WALAHACHE	TH	75 HIG	HE BLUE MOON OR WANAHACHE TE PLINE
B794	SOME MINUTES I A GREAT SHALL	8 112	HOT 4 BH K 3 PARK PLACE PH 2 HE AC	107 BLUE MOON DR	MAXAMACHE.	77	PARKE	807 BLUE MOON OR MANAGEMENT TO JSHIS
OS.	DECORPORATE AND ADDRESS OF THE PARTY OF THE	10.000	DESCRIPTION OF THE PARTY OF THE	SECURITY SECURITY	WATHERDER	100	THE REAL PROPERTY.	COLUMN TWO IS NOT THE OWNER. THE PARTY OF
4618	TORRES NATALE N'E CHRISTOPIEN C	6.37	LOT 6 BLA 3 PARK PLACE PH 2 .37 AC	201 BTAROUST TRE	WATAHACHE	10	75.164	201 STARCUST OR WAXAMACHIE TO FINE
347%	GARDERI VALLET RANCH HOMEDWIERS ARBOCKITON INC CITS GODDWIN MANAGEMENT INC	8 664	LOT PT IN BLK 1 DARGEN VALLEY AMENITY CENTEN REV # 584 AC	PG BOX 283318	AUTHOR	tor	79736	GARDEN VALLEY PRINT WARRANCHER TO TRAIL
7687	D R HORTON TERAS LTD	0.20	LOT 20 BLK 3 GARDEN VALLEY WEST 6/20 AC	4205 MR.LED DD	ROWLETT	731	Philippi	262 WESTWOOD ER WAXAHACHE TX 75 MA
2010	DR HORTON TEAAS LTD	0.15	LOT 21 BLK 3 GARDEN VALLEY WEST. 16 AC.	4395 WALES RD	ROWLETT	11	75000	ZEP WESTWOOD OR WALANACHE TX 75164
72689	RODRIGUEZ CHRISTINA L	B 12	LOT 22 BLK 3 GARDEN VALLEY WEST & 12 AC	ZU WESTWOOD DR	WALAHACHE	tii	75 MM	254 WESTWOLED OR WAXAHACHE TX 25166
2000	ROLLINE ME GAM	8 12	LOT 23 BLK 3 GARDEN VALLEY WEST 12 AC	254 WESTWOOD DR	WATAHACHE	Di	75.005	258 WESTWOOD DR WALAHACHE TX PSNEL
7001	D.R. HORTON TEXAS LTD	6.12	LOT 24 BLE 3 GARDEN VALLEY WEST 9.12 AC	430LARL FR (2)	ROMESTY	73.	75004	254 WESTWOOD ON WAXAMACHE TX 75MA
2002	PUTHAN JARCH & COURTNEY R	0.19	LOT 25 MK 3 GARDEN VALLEY WEST 8 19 AC	ZSZ WESTWOOD DR	WALAHACHE	ii.	2614.5	252 WESTWOOD OR WALLANACHIE TX 76.886
2003	DIR HORFON TERASLETO	8.23	LOT 26 BLK 3 GARDEN VALLEY WEST 8 21 AC	4305 MILLER RD	ROMETT	10.	75905	101 GARDEN CROVE DRI WAXAMACHE 12 TEMA
7894	RODRICUEZ RODNEY A S.JEAN L.		LOT 27 BLE 3 GARDEN VALLEY WEST & 14 AC	ISE CARDY IS CROWN DIS	WATAHACHE	18	75,165	WE GARDEN CREVE OR WAXAMACHE TX IS HS
PARTY.	KALTERNA CAPITAL PARTNERS LLC	7.67	B JE A ADAME? AT ACTUS	3710 RAWLINS ST STE 1300	DALLAS	Th.	75219	BANKS H VALLEY PERFY WALANGER IT FLORE
PEARL	MALTERNA CAPITAL PARTHERS LLC		& JS & A ADAMS 1217 ACRES	37 IO RAMENS 57 STE 1200	DALLAS	111	75719	PARK PL WALMACHEL TX 7516

(19)



City of Waxahachie, Texas Notice of Public Hearing Case Number: <u>ZDC-159-2020</u>

LETT KAYLA N & JAMES R 117 VALLEY RANCH DR WAXAHACHIE, TX 75165

The Waxahachie Planning & Zoning Commission will hold a Public Hearing on Tuesday, December 15, 2020 at 7:00 p.m. and the Waxahachie City Council will hold a Public Hearing on Monday, December 21, 2020 at 7:00 p.m. in the Council Chamber at the Waxahachie City Hall, 401 South Rogers Street, Waxahachie, Texas to consider the following:

 Request by Clint Nolen, Kalterra Capital Partners LLC, for a Zoning Change from a Multiple-Family Residential-2 zoning district to Planned Development-Multiple-Family Residential-2, located near the SW corner of Park Place Blvd at Garden Valley Pkwy (Property ID 275563) - Owner: KALTERRA CAPITAL PARTNERS LLC (ZDC-159-2020)

You received this notice because your property is within the area of notification as required by law. As an interested party you are welcome to make your views known by attending the hearings. If you cannot attend the hearings, you may express your views by filling in and returning the bottom portion of this notice. Please contact the Planning Department at (469) 309-4290 or via email: Planning@Waxahachie.com for additional information on this request.





City of Waxahachie, Texas Notice of Public Hearing Case Number: <u>ZDC-159-2020</u>

GARDEN VALLEY APARTMENTS LLC 3710 RAWLINS ST STE 1390 DALLAS, TX 75219

The Waxahachie Planning & Zoning Commission will hold a Public Hearing on Tuesday, December 15, 2020 at 7:00 p.m. and the Waxahachie City Council will hold a Public Hearing on Monday, December 21, 2020 at 7:00 p.m. in the Council Chamber at the Waxahachie City Hall, 401 South Rogers Street, Waxahachie, Texas to consider the following:

 Request by Clint Nolen, Kalterra Capital Partners LLC, for a Zoning Change from a Multiple-Family Residential-2 zoning district to Planned Development-Multiple-Family Residential-2, located near the SW corner of Park Place Blvd at Garden Valley Pkwy (Property ID 275563) - Owner: KALTERRA CAPITAL PARTNERS LLC (ZDC-159-2020)

You received this notice because your property is within the area of notification as required by law. As an interested party you are welcome to make your views known by attending the hearings. If you cannot attend the hearings, you may express your views by filling in and returning the bottom portion of this notice. Please contact the Planning Department at (469) 309-4290 or via email: Planning@Waxahachie.com for additional information on this request.

Case Number: ZDC-159-2020	City Reference: 242239
5:00 P.M. on Wednesday, December 9, 2020 to cre-mailed to Planning@Waxahachic.com or you Attention: Planning, 401 South Rogers Street, V	f you choose to respond, please return this form by isure inclusion in the Agenda Packet. Forms can be may drop off/mail your form to City of Waxahachie Vaxahachie, TX 75165.
SUPPORT	OPPOSE
Comments:	
Alily: Sf Signature	12/1/2020 Date
PHILLIP SANCHEZ MANAGER	3710 RMLWS STE 1390 A.
PIHILIP SANCIFEZ, MANAGEN. Printed Name and Title	3710 RM/LWS, STE 1390 D. Address





RECEIVED DEC - 2 2020

City of Waxahachie, Texas Notice of Public Hearing Case Number: ZDC-159-2020

PROMISE MINISTRIES PO BOX 801 WAXAHACHIE, TX 75168

The Waxahachie Planning & Zoning Commission will hold a Public Hearing on Tuesday, December 15, 2020 at 7:00 p.m. and the Waxahachie City Council will hold a Public Hearing on Monday, December 21, 2020 at 7:00 p.m. in the Council Chamber at the Waxahachie City Hall, 401 South Rogers Street, Waxahachie, Texas to consider the following:

 Request by Clint Nolen, Kalterra Capital Partners LLC, for a Zoning Change from a Multiple-Family Residential-2 zoning district to Planned Development-Multiple-Family Residential-2, located near the SW corner of Park Place Blvd at Garden Valley Pkwy (Property ID 275563) - Owner: KALTERRA CAPITAL PARTNERS LLC (ZDC-159-2020)

You received this notice because your property is within the area of notification as required by law. As an interested party you are welcome to make your views known by attending the hearings. If you cannot attend the hearings, you may express your views by filling in and returning the bottom portion of this notice. Please contact the Planning Department at (469) 309-4290 or via email: Please contact the Planning@Waxahachie.com for additional information on this request.

Case Number	r: <u>ZDC-159-2020</u>	City Reference: 253043
5:00 P.M. on e-mailed to <u>P</u>	Wednesday, December 9, 2020 to ensure	choose to respond, please return this form by inclusion in the Agenda Packet. Forms can be trop off/mail your form to City of Waxahachie, nachie, TX 75165.
Comments:	SUPPORT	OPPOSE
HW Signature	late de D'aut	12-1-20 Date
Printed Name	Waishes-Director	980 Garden Valley YK



City of Waxahachie, Texas
Notice of Public Hearing

Case Number: ZDC-159-2020

BERNARD LISA B & JAMES R 102 NORTH STAR LN WAXAHACHIE, TX 75165

The Waxahachie Planning & Zoning Commission will hold a Public Hearing on Tuesday, December 15, 2020 at 7:00 p.m. and the Waxahachie City Council will hold a Public Hearing on Monday, December 21, 2020 at 7:00 p.m. in the Council Chamber at the Waxahachie City Hall, 401-South Rogers Street, Waxahachie, Texas to consider the following:

 Request by Clint Nolen, Kalterra Capital Partners LLC, for a Zoning Change from a Multiple-Family Residential-2 zoning district to Planned Development-Multiple-Family Residential-2, located near the SW corner of Park Place Blvd at Garden Valley Pkwy (Property ID 275563) - Owner: KALTERRA CAPITAL PARTNERS LLC (ZDC-159-2020)

You received this notice because your property is within the area of notification as required by law. As an interested party you are welcome to make your views known by attending the hearings. If you cannot attend the hearings, you may express your views by filling in and returning the bottom portion of this notice. Please contact the Planning Department at (469) 309-4290 or via email: Planning@Waxahachie.com for additional information on this request.

Case Number: ZDC-159-2020	City Reference: 258757
5:00 P.M. on Wednesday, December 9, 2020	al. If you choose to respond, please return this form by to ensure inclusion in the Agenda Packet. Forms can be you may drop off/mail your form to City of Waxahachie et, Waxahachie, TX 75165.
Comments:	OPPOSE
Hou Bernard	11 30 2020 Date
Printed Name and Title	102 Northstarla Address

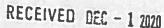
Case Number: ZDC-159-2020 City Reference: 258785

Your response to this notification is optional. If you choose to respond, please return this form by 5:00 P.M. on *Wednesday*, *December 9, 2020* to ensure inclusion in the Agenda Packet. Forms can be e-mailed to <u>Planning@Waxahachie.com</u> or you may drop off/mail your form to City of Waxahachie, Attention: Planning, 401 South Rogers Street, Waxahachie, TX 75165.

SUPPORT Comments:	OPPOSE RECEIVED DEC - 3 2020
Kathun Ewentus	12-1-20
Signature	Date
Kothryn Burch Field	109 Blue Moon Dr
Printed Name and Title Home entred	Address

It is a crime to knowingly submit a false zoning reply form. (Texas Penal Code 37.10)

If you are not the addressee at the top of this form, but would like to submit a response, please contact the City for a blank form.





City of Waxahachie, Texas Notice of Public Hearing Case Number: <u>ZDC-159-2020</u>

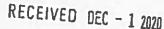
KALTERRA CAPITAL PARTNERS LLC 3710 RAWLINS ST STE 1390 DALLAS, TX 75219

The Waxahachie Planning & Zoning Commission will hold a Public Hearing on Tuesday, December 15, 2020 at 7:00 p.m. and the Waxahachie City Council will hold a Public Hearing on Monday, December 21, 2020 at 7:00 p.m. in the Council Chamber at the Waxahachie City Hall, 401 South Rogers Street, Waxahachie, Texas to consider the following:

 Request by Clint Nolen, Kalterra Capital Partners LLC, for a Zoning Change from a Multiple-Family Residential-2 zoning district to Planned Development-Multiple-Family Residential-2, located near the SW corner of Park Place Blvd at Garden Valley Pkwy (Property ID 275563) - Owner: KALTERRA CAPITAL PARTNERS LLC (ZDC-159-2020)

You received this notice because your property is within the area of notification as required by law. As an interested party you are welcome to make your views known by attending the hearings. If you cannot attend the hearings, you may express your views by filling in and returning the bottom portion of this notice. Please contact the Planning Department at (469) 309-4290 or via email: Planning@Waxahachie.com for additional information on this request.

Case Number: ZDC-159-2020	City Reference: 275562
5:00 P.M. on Wednesday, December 9, 2020 to en	f you choose to respond, please return this form by sure inclusion in the Agenda Packet. Forms can be nay drop off/mail your form to City of Waxahachie Yaxahachie, TX 75165.
Comments:	OPPOSE
Signature Signature	12/1/2020 Date
PITILLIP SANCHEZ, MN4GEN_ Printed Name and Title	3710 RAWLINS, STE 1390, Am





City of Waxahachie, Texas Notice of Public Hearing Case Number: <u>ZDC-159-2020</u>

KALTERRA CAPITAL PARTNERS LLC 3710 RAWLINS ST STE 1390 DALLAS, TX 75219

The Waxahachie Planning & Zoning Commission will hold a Public Hearing on Tuesday, December 15, 2020 at 7:00 p.m. and the Waxahachie City Council will hold a Public Hearing on Monday, December 21, 2020 at 7:00 p.m. in the Council Chamber at the Waxahachie City Hall, 401 South Rogers Street, Waxahachie, Texas to consider the following:

 Request by Clint Nolen, Kalterra Capital Partners LLC, for a Zoning Change from a Multiple-Family Residential-2 zoning district to Planned Development-Multiple-Family Residential-2, located near the SW corner of Park Place Blvd at Garden Valley Pkwy (Property ID 275563) - Owner: KALTERRA CAPITAL PARTNERS LLC (ZDC-159-2020)

You received this notice because your property is within the area of notification as required by law. As an interested party you are welcome to make your views known by attending the hearings. If you cannot attend the hearings, you may express your views by filling in and returning the bottom portion of this notice. Please contact the Planning Department at (469) 309-4290 or via email: Planning@Waxahachie.com for additional information on this request.

Case Number: ZDC-159-2020	City Reference: 275563
5:00 P.M. on Wednesday, December 9, 2020 to e	If you choose to respond, please return this form by ensure inclusion in the Agenda Packet. Forms can be may drop off/mail your form to City of Waxahachie, Waxahachie, TX 75165.
Comments:	OPPOSE
Signature Signature	12/1/2020 Date
PHILIP SANGAEZ, MANAGEN. Printed Name and Title	3710 ZANLINS STE 1390 DA



ORDINANCE	NO.	

AN ORDINANCE AUTHORIZING A ZONING CHANGE FROM MULTI FAMILY-2 (MF2) TO PLANNED DEVELOPMENT-MUTI FAMILY-2 (PD-MF2), LOCATED AT THE SOUTHWEST CORNER OF PARK PLACE BLVD AND GARDEN VALLEY PKWY, IN THE CITY OF WAXAHACHIE, ELLIS COUNTY, TEXAS, BEING 13.17 ACRES KNOWN AS A PORTION OF PROPERTY ID 275563 OF ABSTRACT 5 OF THE JB AND A ADAMS SURVEY, AND ORDERING THE CHANGING OF THE ZONING MAP THEREOF IN ACCORDANCE WITH SAID CHANGE.

BE IT ORDAINED BY THE CITY COUNCIL OF THE CITY OF WAXAHACHIE, TEXAS:

WHEREAS, the City Council of the City of Waxahachie having heretofore adopted a zoning ordinance and map showing the classification of the various property located within the city limits of said City; and

WHEREAS, a proper application for a PD, with Concept Plan has been made in accordance with the zoning ordinances in the City of Waxahachie and said application has been assigned case number ZDC-159-2020. Said application, having been referred to the Planning and Zoning (P&Z) Commission for their final report, was recommended by the P&Z Commission for zoning change approval of the subject property from MF2 to PD-MF2, with Concept Plan; and

WHEREAS, proper notification has been published for the time and in the manner as prescribed by the city ordinance of the City of Waxahachie for a public hearing thereon; and

WHEREAS, a proper hearing was held as required by law and the Council having heard all arguments for and against said zoning amendment;

NOW, THEREFORE, this property is rezoned from MF2 to PD-MF2, with Concept Plan in order to facilitate development of the subject property in a manner that allows multi family residential (apartments) structures on the following property: a portion of Property ID 275563 of Abstract 5 of the JB and A Adams Survey, which is shown on Exhibit A, and Planned Development Packet shown as Exhibit B.

PLANNED DEVELOPMENT

Purpose and Intent

The purpose of this planned development to create a multi family residential (apartments) development, and to establish appropriate restrictions and development controls necessary to ensure predictable land development, safe and efficient vehicular and pedestrian circulation, compatible uses of land and compliance with appropriate design standards.

(20)

Development Standards

All development on land located within the boundaries of this Planned Development District shall adhere to the rules and regulations set forth in this ordinance. The locations of buildings, driveways, parking areas, amenity areas, trails, fencing, and other common areas shall substantially conform to the locations shown on the approved Planned Development Regulations (Exhibit B).

Development Regulations

- 1. A mutually agreed upon Development Agreement will be required for the property.
- 2. The minimum side yard setback shall be 30ft. along the western boundary of the property. The eastern boundary side yard setback shall be 50ft.
- 3. The minimum rear yard setback shall be 30ft.
- 4. A minimum of 69 attached enclosed garages, 69 carports, and 138 surface area parking spaces shall be provided for the development.
- 5. The minimum roof pitch shall be 4:12.
- 6. A 6ft. ornamental iron fence with masonry columns spaced every 30ft. shall be constructed adjacent to Single Family and Multi Family zoning properties (side(s) and rear).
- 7. Every multi-family dwelling unit shall be located within 330 ft.
- 8. The maximum unit count shall be 184 units.
- 9. The maximum density shall be 14.30 dwelling units per acre.
- 10. The exterior of the project shall consist of 70% stucco and 30% stone.
- 11. The Site Plan shall conform as approved by the City Council under case number ZDC-159-2020.
- 12. Any zoning, land use requirement, or restriction not contained within this zoning ordinance or Development Agreement shall conform to those requirements and/or standards prescribed in Exhibits B Planned Development Packet. Where regulations are not specified in Exhibits B or in this ordinance, the regulations of Multi Family-2 zoning of the City of Waxahachie Zoning Ordinance shall apply to this development.
- 13. A detailed Site Plan packet shall be administratively reviewed and approved in accordance with the Site/Concept Plan.
- 14. The development shall maintain compliance with all Federal, State and Local regulations; including, but not necessarily limited to, all applicable standards and regulations of the City of Waxahachie Municipal Code and City of Waxahachie Zoning Ordinance.

An emergency is declared to exist in that needed and approved improvements will be unnecessarily delayed if this ordinance is not effective upon passage and this ordinance is to be effective upon passage.

The zoning map of the City of Waxahachie is hereby authorized and directed to be demarked in accordance therewith.

(30)

PASSED, APPROVED, AND ADOPTED on this 19th day of January, 2021.

	MAYOR	
ATTEST:		
City Secretary		

STATE OF TEXAS § DEVELOPMENT AGREEMENT FOR THE FITZGERALD APARTMENTS COUNTY OF ELLIS §

This Development Agreement for The Fitzgerald Apartments ("<u>Agreement</u>") is entered into between Kalterra Capital Partners, LLC ("KCP") and the City of Waxahachie, Texas ("<u>City</u>"). KCP and the City are sometimes referred herein together as the "<u>Parties</u>" and individually as a "<u>Party</u>."

Recitals:

- 1. KCP is the owner of approximately 13.17 acres of real property generally located at the Southwest corner of Park Place Blvd and Garden Valley Pkwy, parcel number 275563, in the City of Waxahachie, Texas (the "Property"), for which he has requested a change in the Property's Multi Family-2 zoning to a Planned Development ("PD") Multi Family-2 zoning, revising specific development standards. The Property is currently zoned Multi Family-2 by the City, and is anticipated to have the zoning changed to a new PD zoning on January 19, 2021.
- 2. The planned use of the Property is to create a Planned Development to allow for the development of multi family residential structures (apartments). The PD zoning process is utilized to ensure that the Property would develop in a manner that meets the City's desired development standards, as well as providing KCP with agreed-upon and negotiated standards consistent with their business objectives.
- 3. As is reflected by the public records of the City, significant discussions and negotiations between representatives of KCP and the City of Waxahachie staff have occurred during various meetings, in an effort to obtain an agreed-upon and negotiated set of zoning and development standards to be reflected in the PD zoning amendment Ordinance No. (TBD) (the "The Fitzgerald Apartments PD Ordinance"), a copy of which is attached hereto as Exhibit A and which contains the negotiated zoning and development standards for The Fitzgerald Apartments.
- 4. This Agreement seeks to incorporate the negotiated and agreed upon zoning and development standards contained in The Fitzgerald Apartments PD Ordinance as contractually-binding obligations between the City of Waxahachie and KCP, and to recognize KCP's reasonable investment-backed expectations in The Fitzgerald Apartments PD Ordinance and the planned development of The Fitzgerald Apartments.
- NOW, THEREFORE, for and in consideration of the above and foregoing premises, the benefits to each of the Parties from this Agreement, and other good and valuable consideration, the sufficiency of which is hereby acknowledged and agreed, the Parties do hereby agree as follows:
- Section 1. <u>Incorporation of Premises</u>. The above and foregoing Recitals are true and correct and are incorporated herein and made a part hereof for all purposes.

(16)

Section 2. <u>Term.</u> This Agreement shall be effective as of the date of execution of this Agreement by the last of the Parties to do so ("<u>Effective Date</u>"). This Agreement shall remain in full force and effect from the Effective Date until terminated by the mutual agreement of all of the Parties in writing ("<u>Term</u>").

Section 3. Agreements. The Parties agree as follows:

Incorporation of Zoning and Recognition of Investment-Backed Expectations: The negotiated and agreed upon zoning and development standards contained in The Fitzgerald Apartments PD Ordinance, which incorporate by reference the general zoning regulations of the City of Waxahachie zoning ordinance, are hereby adopted and incorporated into this Agreement as contractually-binding obligations of the developer.

The Developer agrees to:

- (A) A mutually agreed upon Development Agreement will be required for the property.
- (B) The minimum side yard setback shall be 30ft. along the western boundary of the property. The eastern boundary side yard setback shall be 50ft.
- (C) The minimum rear yard setback shall be 30ft.
- (D) A minimum of 69 attached enclosed garages, 69 carports, and 138 surface area parking spaces shall be provided for the development.
- (E) The minimum roof pitch shall be 4:12.
- (F) A 6ft. ornamental iron fence with masonry columns spaced every 30ft. shall be constructed adjacent to Single Family and Multi Family zoning properties (side(s) and rear).
- (G) Every multi-family dwelling unit shall be located within 330 ft.
- (H) The maximum unit count shall be 184 units.
- (I) The maximum density shall be 14.30 dwelling units per acre.
- (J) The exterior of the project shall consist of 70% stucco and 30% stone.
- (K) The Site Plan shall conform as approved by the City Council under case number ZDC-159-2020.
- (L) A detailed Site Plan packet shall be administratively reviewed and approved in accordance with the Site/Concept Plan.

(M) The development shall maintain compliance with all Federal, State and Local regulations; including, but not necessarily limited to, all applicable standards and regulations of the City of Waxahachie Municipal Code and City of Waxahachie Zoning Ordinance.

In consideration of KCP's agreement in this regard, the City of Waxahachie agrees that KCP has reasonable investment-backed expectations in The Fitzgerald Apartments PD Ordinance, and that the City of Waxahachie may not unilaterally change the zoning and development standards contained in The Fitzgerald Apartments PD Ordinance without impacting KCP's reasonable investment-backed expectations.

Section 4. Miscellaneous

- A. This Agreement and any dispute arising out of or relating to this Agreement shall be governed by and construed in accordance with the laws of the State of Texas, without reference to its conflict of law rules. In the event of any dispute or action under this Agreement, venue for any and all disputes or actions shall be instituted and maintained in Ellis County, Texas.
- B. It is acknowledged and agreed by the Parties that the terms hereof are not intended to and shall not be deemed to create a partnership, joint venture, joint enterprise, or other relationship between or among the Parties.
- C. In the event any one or more of the provisions contained in this Agreement shall for any reason be held to be invalid, illegal, or unenforceable in any respect, such invalidity, illegality, or unenforceability shall not affect other provisions, and it is the intention of the Parties to this Agreement that in lieu of each provision that is found to be illegal, invalid, or unenforceable, a provision shall be added to this Agreement which is legal, valid and enforceable and is as similar in terms as possible to the provision found to be illegal, invalid or unenforceable.
- D. The rights and remedies provided by this Agreement are cumulative and the use of any one right or remedy by either Party shall not preclude or waive its right to use any or all other remedies. Said rights and remedies are given in addition to any other rights the Parties may have by law statute, ordinance, or otherwise. The failure by any Party to exercise any right, power, or option given to it by this Agreement, or to insist upon strict compliance with the terms of this Agreement, shall not constitute a waiver of the terms and conditions of this Agreement with respect to any other or subsequent breach thereof, nor a waiver by such Party of its rights at any time thereafter to require exact and strict compliance with all the terms hereof. Any rights and remedies any Party may have with respect to the other arising out of this Agreement shall survive the cancellation, expiration or termination of this Agreement, except as otherwise expressly set forth herein.
- E. All exhibits to this Agreement are incorporated herein by reference for all purposes wherever reference is made to the same.
- F. Any of the representations, warranties, covenants, and obligations of the Parties, as well as any rights and benefits of the parties, pertaining to a period of time following the termination or expiration of this Agreement shall survive termination or expiration.

(31)

- G. This Agreement is made subject to the existing provisions of the City of Waxahachie, its present rules, regulations, procedures and ordinances, and all applicable laws, rules, and regulations of the State of Texas and the United States.
- H. The undersigned officers and/or agents of the Parties hereto are the properly authorized persons and have the necessary authority to execute this Agreement on behalf of the Parties hereto.
- I. This Agreement may be only amended or altered by written instrument signed by the Parties.
- J. The headings and captions used in this Agreement are for the convenience of the Parties only and shall not in any way define, limit or describe the scope or intent of any provisions of this Agreement.
- K. This Agreement is the entire agreement between the Parties with respect to the subject matters covered in this Agreement. There are no other collateral oral or written agreements between the Parties that in any manner relates to the subject matter of this Agreement, except as provided or referenced in this Agreement.
- L. This Agreement shall be recorded in the real property records of Ellis County, Texas. This Agreement and all of its terms, conditions, and provisions is and shall constitute a restriction and condition upon the development of the Property and all portions thereof and a covenant running with the Property and all portions thereof, and is and shall be binding upon KCP and all heirs, successors, and assigns and the future owners of the Property and any portion thereof; provided, however, this Agreement shall not constitute an obligation of or be deemed a restriction or encumbrance with respect to any platted residential lot upon which a completed structure has been constructed.

{Signature Pages Follow}

(pl)

CITY OF WAXAHACHIE, TEXAS

EXECUTED by the Parties on the dates set forth below, to be effective as of the date first written above.

	Ву:		
	By: Michael Scott, City Manager		
	Date:		
	ATTEST:		
	By:City Secretary		
	City Secretary		
: Clint Nolen (Applicant)			
By:			
Date:			
: Kalterra Capital Partners, LLC (Owner)			
Ву:			
Date:			

STATE OF TEXAS	§ §		
COUNTY OF ELLIS	§ §		
personally appeared MICH known to me to be the pe	AEL SCOTT, Corson whose name	day ofday ofdity Manager of the City of Waxah in e is subscribed to the foregoing in same for the purposes and consider	achie, Texas, strument and
[Seal]		By:Notary Public, State of	Texas
		My Commission Expires:	
STATE OF TEXAS COUNTY OF ELLIS	<i>6</i> 6 6 6 6 6 6 6 6 6 6 6 6 6 6 6 6 6 6		
known to me to be the pe	erson whose nam	representative of Kalterra Capital Pare is subscribed to the foregoing in same for the purposes and consider	artners, LLC, strument and
[Seal]		By:Notary Public, State of	Texas
		My Commission Expires:	

EXHIBIT A

The Fitzgerald Apartments PD Ordinance

ORDINANCE NO.	
---------------	--

AN ORDINANCE AUTHORIZING A ZONING CHANGE FROM MULTI FAMILY-2 (MF2) TO PLANNED DEVELOPMENT-MUTI FAMILY-2 (PD-MF2), LOCATED AT THE SOUTHWEST CORNER OF PARK PLACE BLVD AND GARDEN VALLEY PKWY, IN THE CITY OF WAXAHACHIE, ELLIS COUNTY, TEXAS, BEING 13.17 ACRES KNOWN AS A PORTION OF PROPERTY ID 275563 OF ABSTRACT 5 OF THE JB AND A ADAMS SURVEY, AND ORDERING THE CHANGING OF THE ZONING MAP THEREOF IN ACCORDANCE WITH SAID CHANGE.

BE IT ORDAINED BY THE CITY COUNCIL OF THE CITY OF WAXAHACHIE, TEXAS:

WHEREAS, the City Council of the City of Waxahachie having heretofore adopted a zoning ordinance and map showing the classification of the various property located within the city limits of said City; and

WHEREAS, a proper application for a PD, with Concept Plan has been made in accordance with the zoning ordinances in the City of Waxahachie and said application has been assigned case number ZDC-159-2020. Said application, having been referred to the Planning and Zoning (P&Z) Commission for their final report, was recommended by the P&Z Commission for zoning change approval of the subject property from MF2 to PD-MF2, with Concept Plan; and

WHEREAS, proper notification has been published for the time and in the manner as prescribed by the city ordinance of the City of Waxahachie for a public hearing thereon; and

WHEREAS, a proper hearing was held as required by law and the Council having heard all arguments for and against said zoning amendment;

NOW, THEREFORE, this property is rezoned from MF2 to PD-MF2, with Concept Plan in order to facilitate development of the subject property in a manner that allows multi family residential (apartments) structures on the following property: a portion of Property ID 275563 of Abstract 5 of the JB and A Adams Survey, which is shown on Exhibit A, and Planned Development Packet shown as Exhibit B.

PLANNED DEVELOPMENT

Purpose and Intent

The purpose of this planned development to create a multi family residential (apartments) development, and to establish appropriate restrictions and development controls necessary to ensure predictable land development, safe and efficient vehicular and pedestrian circulation, compatible uses of land and compliance with appropriate design standards.

Development Standards

All development on land located within the boundaries of this Planned Development District shall adhere to the rules and regulations set forth in this ordinance. The locations of buildings, driveways, parking areas, amenity areas, trails, fencing, and other common areas shall substantially conform to the locations shown on the approved Planned Development Regulations (Exhibit B).

Development Regulations

- 1. A mutually agreed upon Development Agreement will be required for the property.
- 2. The minimum side yard setback shall be 30ft. along the western boundary of the property. The eastern boundary side yard setback shall be 50ft.
- 3. The minimum rear yard setback shall be 30ft.
- 4. A minimum of 69 attached enclosed garages, 69 carports, and 138 surface area parking spaces shall be provided for the development.
- 5. The minimum roof pitch shall be 4:12.
- 6. A 6ft. ornamental iron fence with masonry columns spaced every 30ft. shall be constructed adjacent to Single Family and Multi Family zoning properties (side(s) and rear).
- 7. Every multi-family dwelling unit shall be located within 330 ft.
- 8. The maximum unit count shall be 184 units.
- 9. The maximum density shall be 14.30 dwelling units per acre.
- 10. The exterior of the project shall consist of 70% stucco and 30% stone.
- 11. The Site Plan shall conform as approved by the City Council under case number ZDC-159-2020.
- 12. Any zoning, land use requirement, or restriction not contained within this zoning ordinance or Development Agreement shall conform to those requirements and/or standards prescribed in Exhibits B Planned Development Packet. Where regulations are not specified in Exhibits B or in this ordinance, the regulations of Multi Family-2 zoning of the City of Waxahachie Zoning Ordinance shall apply to this development.
- 13. A detailed Site Plan packet shall be administratively reviewed and approved in accordance with the Site/Concept Plan.
- 14. The development shall maintain compliance with all Federal, State and Local regulations; including, but not necessarily limited to, all applicable standards and regulations of the City of Waxahachie Municipal Code and City of Waxahachie Zoning Ordinance.

An emergency is declared to exist in that needed and approved improvements will be unnecessarily delayed if this ordinance is not effective upon passage and this ordinance is to be effective upon passage.

The zoning map of the City of Waxahachie is hereby authorized and directed to be demarked in accordance therewith.

PASSED, APPROVED,	AND AD	OPTED on this	19th day	y of January,	2021
-------------------	--------	---------------	----------	---------------	------

	MAYOR	
ATTEST:		
City Secretary		



Introduction

This PD request seeks to modify zoning on the subject property for the development of a conventional, multifamily residential community on approximately 12.7 acres. The subject property is located on Park Place Boulevard and Garden Valley Parkway.

Proposed Uses

The proposed Planned Development would be for high density multifamily as the property is currently zoned, however the Planned Development would provide some variances to the current MF-2 standards as outlined below.

Proposed Yard, Lot, and Space Regulations

The proposed project would decrease the minimum rear yard and side yard setbacks in accordance with Exhibit A – Concept Site Plan.

Standard	MF-2 Standards	Proposed PD
Minimum Side Yard	Adjacent to SF - 50'. 75' if over two stories. Adjacent to MF or Nonresidential - 25'. 100' if over 2 stories	50' at the east corner of Building 2 (as shown in the concept plan). 30' at the west side of Building 4 (as shown in the concept plan). All other side yard setbacks to comply with MF-2 Standards.
Minimum Rear Yard	Adjacent to residential; 50', over two story is 75'	Adjacent to residential; 30', over two story is 30'

Building Elevations

See Exhibit B - Representative Building Elevation:

Standard	MF-2 Standards	Proposed PD
Roof Pitch	7:12	4:12
Percent Masonry	90%	90%

Parking

Current MF-2 standards require that "at least one-half of the required minimum off-street spaces shall be provided in attached fully enclosed garages". Due to recent experience with the recently completed and fully occupied adjacent multifamily property, this requirement has proven excessive and has not been utilized by the residents. Due to the inefficiency and the negative impact on design flexibility, the proposed development requests a reduction in the percentage of fully enclosed garages from 50% to 25% of overall parking. Additionally, the proposed development will provide an additional 25% of the overall parking via car ports.

Access

In accordance with Exhibit A – Concept Site Plan, access to the property will be limited to two driveways on Park Place Blvd and a connection to the pedestrian path will be provided with gated access.

Landscaping and screening

Landscaping and screening will be provided in accordance with Exhibit C – Concept Landscape Design. Any deviation from Exhibit C shall require the approval of the City of Waxahachie Planning Department.

Accessory buildings

Accessory buildings are not anticipated at this time, as the clubhouse and leasing facilities are anticipated to be incorporated into the larger central structure on the site; however, any accessory structure will comply with the requirements as set forth in the City of Waxahachie Zoning Ordinance.

Signs

All signage will comply with the City of Waxahachie Zoning Ordinance.

Lighting

All lighting will comply with the City of Waxahachie Zoning Ordinance.

Project Phasing or scheduling

The project is anticipated to be constructed in a single phase, with construction expected to commence approximately one year from zoning approval. Construction is expected to take approximately 18 months upon commencement.

Management associations

No management association has been identified for the project at this time. Professional leasing and management of the facility is expected.

Other Issues

Refuse Facilities: A waiver to the minimum distance to a trash facility is also requested to reduce resident trips to refuse facilities, and this waiver will allow for greater flexibility in placement to reduce impact on

the pedestrian path located on the south side of the property. No waiver is requested to the minimum number of facilities needed or required screening.

Open Space requirements: A credit of one-third of the usable open space requirement is requested due to adjacency to the City's pedestrian network and Sports Complex, as well as credit for the swimming pool area and patio (approximately 2,500 sf)

Exhibit A - Concept Site Plan

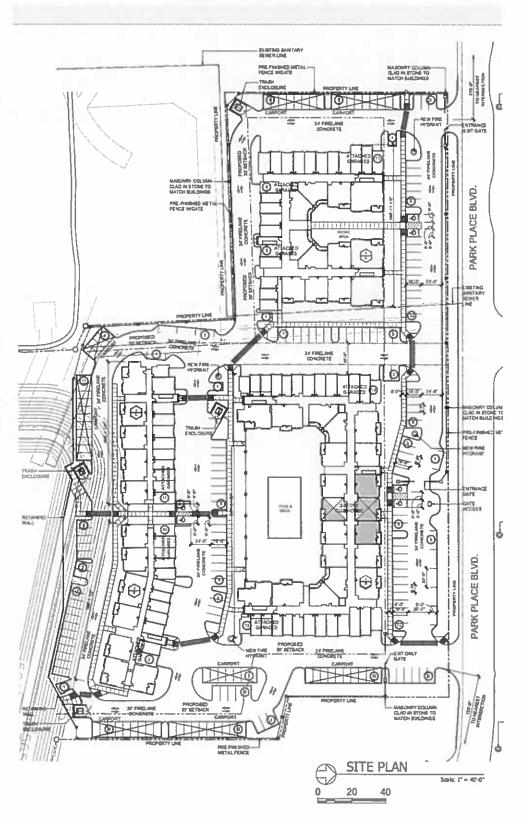


Exhibit B - Representative Building Elevation



Exhibit C - Concept Landscape Design





Memorandum

To: Honorable Mayor and City Council

From: Tommy Ludwig, Assistant City Manager

Thru: Michael Scott, City Manage

Date: January 15, 2021

Re: Bid Award - Code Enforcement Abatement - Mowing and Cleanup Services

On Tuesday January 19, 2021, a bid award associated with a three year service agreement, with two one year renewal options, with Holland Right of Way, LLC for code enforcement related abatement mowing and general cleanup services will appear before City Council for consideration in the amount of \$89,675. Holland Right of Way, LLC was the lowest responsive bidder of four, with a submission that was \$16,905 below the next lower bidder.

Specifically this item authorizes Holland Right of Way, LLC to mow developed and undeveloped lots with unabated code violations, remove trash and debris from illegal dump sites, to secure abandoned substandard structure from illegal entry, and to perform other miscellaneous services on an as needed basis as authorized by staff. This item is within budget and staff recommends approval.

I am available at your convenience should you need any additional information.

Tommy Ludwig

AN ORDINANCE ORDERING AN ELECTION TO BE HELD FOR THE PURPOSE OF ELECTING AT-LARGE COUNCIL MEMBER PLACES 4 & 5; PROVIDING FOR A CONTRACT FOR ELECTION SERVICES WITH ELLIS COUNTY ELECTIONS ADMINISTRATION; DECLARING AN EMERGENCY AND SETTING AN EFFECTIVE DATE

BE IT ORDAINED BY THE CITY COUNCIL OF THE CITY OF WAXAHACHIE, TEXAS:

SECTION 1. That an election be held on the 1st Saturday of May 2021, being May 1, 2021, under and by virtue of the provisions of the City Charter of the City of Waxahachie, for the purpose of electing At-Large Council Member Places 4 & 5 to fill the regular terms from May 2021 to May 2023.

SECTION 2. City of Waxahachie city officials are authorized and directed to contract with Ellis County Elections Administrator hereinafter referred to as "Contracting Officer" for Election Services.

SECTION 3. Contracting Officer shall be responsible for performing duties and shall furnish services and equipment as outlined in Exhibits "A", "B", "C", and "D" and in accordance with the Texas Election Code.

SECTION 4. The deadline for filing an application for a place on the ballot is Friday, February 12, 2021 at 5:00 p.m.

SECTION 5. The election shall be conducted with bilingual (English and Spanish) election materials and methods, in accordance with the Federal Voting Rights Act.

SECTION 6. The Council finds that an emergency involving the efficient daily operation of the City is involved, and that this ordinance will become effective immediately.

PASSED, APPROVED, AND ADOPTED on this the 19th day of January, 2021.

ATTEST:	MAYOR		
City Secretary			

(23)



May 1, 2021 Joint Election Contract for Election Services




Table of Contents

IDuties	and Services of County Election Officer
IIDuties and Service	ces of Participating Political Subdivisions
III	Cost of Election
IV	General Provisions
	<u>Exhibits</u>
Exhibit A	Early Voting Schedule and Location
Exhibit B	Election Day Polling Locations
Exhibit C	Cost of Services
Exhibit DList o	f Political Subdivision Races on Ballot



THE STATE OF TEXAS § JOINT CONTRACT FOR

ELLIS COUNTY § ELECTION SERVICES

BY THE TERMS OF THIS CONTRACT made and entered into by and between the following AS OF January 7, 2021 subject to cancelation of an election:

CITY OF ALMA

CITY OF BARDWELL

CITY OF CEDAR HILL

CITY OF ENNIS

CITY OF FERRIS

CITY OF GARRETT

CITY OF GRAND PRAIRIE

CITY OF ITALY

CITY OF MANSFIELD

CITY OF MAYPEARL

CITY OF MIDLOTHIAN

CITY OF MILFORD

CITY OF OAK LEAF

CITY OF OVILLA (INCLUDES DALLAS COUNTY PORTION)

CITY OF PALMER

CITY OF PECAN HILL

CITY OF RED OAK

CITY OF VENUS

CITY OF WAXAHACHIE

ENNIS INDEPENDENT SCHOOL DISTRICT (INCLUDES NAVARRO COUNTY PORTION)
FERRIS INDEPENDENT SCHOOL DISTRICT (INCLUDES DALLAS COUNTY PORTION)

ITALY INDEPENDENT SCHOOL DISTRICT

MAYPEARL INDEPENDENT SCHOOL DISTRICT

MIDLOTHIAN INDEPENDENT SCHOOL DISTRICT

MILFORD INDEPENDENT SCHOOL DISTRICT (INCLUDES HILL COUNTY PORTION)

PALMER INDEPENDENT SCHOOL DISTRICT

RED OAK INDEPENDENT SCHOOL DISTRICT

WAXAHACHIE INDEPENDENT SCHOOL DISTRICT

hereinafter referred to as "Participating Political Subdivisions" and JANA ONYON, Elections Administrator of Ellis County, Texas, hereinafter referred to as "County Election Officer", pursuant to the authority in Subchapter D, Section 31.092, of Chapter 31, of the Texas Election Code, agree to the following particulars in regard to coordination, supervision and running of the May 1, 2021 Joint Election.



THIS AGREEMENT is entered into in consideration of the mutual covenants and promises hereinafter set out. IT IS AGREED AS FOLLOWS:

- I. **DUTIES AND SERVICES OF COUNTY ELECTION OFFICER.** The County Election Officer shall be responsible for performing the following duties and shall furnish the following services and equipment:
- A. The County Election Officer shall arrange for notification (including writ of election), training and compensation of all presiding judges, alternate judges, clerks for the polling site, Central Counting Station and early voting ballot board.
 - a. The County Election Officer shall be responsible for notification of each Election Day and Early Voting presiding judge and alternate judge, Central Counting Station and Ballot Board of his or her appointment. The presiding election judge of each polling place, will use his/her discretion to determine when additional manpower is needed during peak voting hours and notify the County Election Officer. The recommendations of the Participating Political Subdivisions will be the accepted guidelines for the number of clerks to work in each polling place. Election judges and early voting personnel shall be secured by the County Election Officer using the recommended names provided by the Participating Political Subdivisions by February 12, 2021. Any open positions will be filled using regular county election workers.
 - b. Election judges, Alternate judges, Clerks and Student Clerks shall all attend the County Election Officer's school of instruction. (Date and location to be determined)
 - c. Election judges shall be responsible for picking up from and returning election supplies to the County Election Officer. (Date to be determined). Compensation for this pickup and delivery of supplies will be \$25.00.
 - d. The County Election Officer shall compensate each election judge and election worker. Compensation will be based on what the county pays and has been approved in Commissioner's Court unless arranged otherwise. Early voting presiding officer shall receive \$10.50 per hour and clerks shall receive \$9.00 per hour for services. Each election day judge shall receive \$10.50 per hour for services rendered; each alternate judge shall receive \$9.50 per hour for services; and clerk shall receive \$9.00 per hour for services. Ballot Board, Central Counting Station Presiding judge and alternate shall receive the same as for Election Day judge and alternate for services.



Each worker that attends training class shall receive up to 2 hours of pay. Overtime will be paid to each person working over 40 hours per week. All other required and additional expenses by law shall be paid. (ie: FICA, Medicaid, etc.)

- B. The County Election Officer shall procure, prepare, and distribute voting machines, election kits and election supplies.
 - a. Each Participating Political Subdivisions agrees that voting at the Joint Election will be by use of Election Systems and Software ExpressVote marking devices and DS200 Precinct Scanner/Tabulators voting system approved by the Secretary of State in accordance with the Texas Election Code. Procedures will be in accordance with the Texas Election Code and decided by the County Election Officer.
 - b. The County Election Officer shall secure election kits which include the legal documentation required to hold an election.
 - c. The County Election Officer shall secure all tables and chairs required to hold an election.
 - d. The County Election Officer shall provide all lists of registered voters for use on Election Day and for the early voting period as mandated by law. Laptop computers will be used to qualify voters for the early voting period and on Election Day. A second laptop computer with the list of registered voters will be provided as back-up in each Early Voting and Election Day polling place.
 - e. The County Election Officer shall procure and arrange for the distribution of all election equipment and supplies required to hold an election.
 - Equipment includes the DS200 voting machines (1 per site), ADA
 ExpressVote marking devices (5 or more per site), ballot box, voting signs, carts and laptop computers.
 - 2. Supplies include election forms, ballots, labels, extension cords, pens, tape, markers, ballot pens, required signage, totem display poles, name tags, etc.
- C. The County Election Officer, Jana Onyon, shall be appointed the Early Voting Clerk by the Participating Political Subdivisions.
 - a. The County Election Officer shall supervise and conduct Early Voting by mail and in



person.

- b. Early Voting by personal appearance for the said Election shall be conducted during the time period and at the locations listed in Exhibit "A", attached and incorporated by reference into this contract. Cities are required to have 2 days of 12 hour voting and those will be the last 2 days of early voting.
- any of the Early Voting locations within Ellis County. Elections Office 204 E

 Jefferson Street, Waxahachie, TX 75165 serves as the Main Location.
- d. Some Participating Political Subdivisions have requested additional Early Voting sites pending their participation, therefore Exhibit "A" is subject to change if any of the Participating Political Subdivisions cancel their election.
- e. All applications for an Early Voting mail ballot shall be received and processed by the Ellis County Elections Administration Office.
 - Application for mail ballots erroneously mailed to the Participating Political Subdivisions shall immediately be faxed to the County Election Officer for timely processing. The original application shall then be forwarded by mail to the County Election Officer for proper retention.
 - 2. Absentee Application (Regular or Federal Postcard) for ballot by mail shall be mailed to:

Jana Onyon, Early Voting Clerk,
204 E Jefferson Street, Waxahachie, Tx 75165
or faxed to 972-923-5194
or email a scanned copy of signed application to elections@co.ellis.tx.us

(If faxed or emailed, then we must receive original application within 4 days)

Application for ballot by mail must be received no later than close of business on Tuesday, April 20, 2021.

- All Federal Post Card Applicants (FPCA) and Annual Mail
 Ballot Applicants will be sent a mail ballot with required notices.
- f. All Early Voting ballots (those cast by mail/absentee) shall be prepared for count by the Early Voting Ballot Board in accordance with Section 87.000 of the Texas



Election Code. The presiding judge of this Board shall be appointed in the same manner as election workers according to this contract.

- D. The County Election Officer shall arrange for the use of all Election Day and Early Voting Vote Center polling places.
 - a. The Participating Political Subdivisions shall assume the responsibility of remitting the shared cost of all employee services required to provide access, provide security or provide custodial services for the polling locations.
 - b. The Early Voting Vote Center polling locations are listed in Exhibit "A", attached and incorporated by reference into this contract.
 - c. The Election Day Vote Center polling locations are listed in Exhibit "B", attached and incorporated by reference into this contract.
 - d. Some Participating Political Subdivisions have requested additional Vote Centers pending their participation, therefore Exhibit "A" and "B" is subject to change if any of the Participating Political Subdivisions cancel their election.
 - e. Any qualified voter for the said Election may vote during Early Voting or Election

 Day by personal appearance at any of the Vote Center locations within Ellis County.
 - f. If a Runoff Election is needed, the Participating Political Subdivisions will work together to choose the Early Voting and Election Day Vote Center locations to best serve their voters in their territory according to the Election Code and/or this contract.
- E. The County Election Officer shall be responsible for establishing and overseeing the tabulation of the early voting and election day voted ballots by the Central Counting Station Personnel. Ballots shall be tabulated in accordance with Section 127.001 of the Texas Election Code and of this agreement.
 - a. The County Election Officer shall prepare, test and run the county's tabulation system in accordance with statutory requirements and policies. The tabulation system will be used on Election Night at the Elections Office.
 - b. The Public Logic and Accuracy Test (L&A) of the electronic voting system shall be



conducted. County Election Officer will publish required notice in local newspaper of time and place as required by the election code.

- c. Election night reports will be available to the Participating Political Subdivisions at 7pm on election night on the Ellis County website (www.co.ellis.tx.us/elections). Provisional ballots will be tabulated after election night in accordance with law.
- d. The County Election Officer shall prepare the unofficial canvass report after all precincts have been counted for election day, provisional ballots, and any overseas ballots that will be tallied after the final deadline to count ballots. This report will be sent to the Participating Political Subdivisions for their canvass.
- e. The County Election Officer shall be appointed the custodian of the voted ballots and shall retain all election material for a period of 22 months.
 - 1. Pending no litigation and as prescribed by law, the voted ballots shall be shredded 22 months after the election.
 - 2. The Participating Political Subdivisions can obtain the list of registered voters from the Elections Administration Office after this retention period. Pending no litigation and if the Participating Political Subdivisions does not request the lists, the County Election Officer shall destroy them.
- f. The County Election Officer shall conduct a manual partial recount as prescribed by Section 127.201 of the Texas Election Code and submit a written report to the Participating Political Subdivisions in a timely manner. The Secretary of State may waive this requirement. If applicable, a written report shall be submitted to the Secretary of State as required by Section 127.201(E) of the aforementioned code.
- F. The County Election Officer shall post the publication of a "Joint Election Notice" by publishing the notice at least once between the 30th day and the 10th day before the election the proper methods with the proper media in accordance with the Texas Election Code (Sec. 4.003(a)(1)). Newspapers will be agreed upon by the Participating Political Subdivisions based on current publishing customs by each Participating Political Subdivisions. The Participating Political Subdivisions shall send the publication of the "Election Notice" to the Contracting Office to place it on the Elections website in accordance to the Texas Election Code (Sec. 4.008)



II. DUTIES AND SERVICES OF THE PARTICIPATING POLITICAL SUBDIVISIONS. The Participating Political Subdivisions shall assume the following responsibilities:

- A. The Participating Political Subdivisions shall prepare the election orders resolutions, notices, justice department submissions (if required), official canvass and other pertinent documents for adoption by the appropriate office or body. The Participating Political Subdivisions shall handle the candidate filing process and packets that are required by law. The Participating Political Subdivisions assume the responsibility of posting required notices and likewise promoting the schedules for Early Voting and Election Day.
- B. The Participating Political Subdivisions if recent changes have been made, shall provide the County Election Officer with an updated map and street index of their jurisdiction in an electronic or printed format as soon as possible but no later than Monday, February 1, 2021, if any changes have occurred since the last election the county has held for your entity.
- C. The Participating Political Subdivisions shall procure and provide the County Election Officer with the ballot layout and Spanish interpretation in an electronic format (word.doc preferred).
 - 1. The Participating Political Subdivisions shall deliver to the County Election Officer as soon as possible after the election has been ordered any proposition wording in English and Spanish. Candidate names should be given after the drawing. Should receive all information no later than Wednesday, February 17, 2021.
 - 2. Exhibit "D" is provided with a listing of races and/or propositions on the ballot for each Participating Political Subdivisions pending any additions, cancellations, or withdrawals.
 - 3. The Participating Political Subdivisions shall approve the "blue line" ballot format prior to printing.
- D. The Participating Political Subdivisions shall post the publication of the "Election Order" and "Election Notice" by the proper methods with the proper media in accordance with the Texas Election Code. Additional publications would be handled by the Political Subdivisions to meet any special posting requirements during special elections. (See Section I part F of this contract)



- E. The Participating Political Subdivisions shall compensate the County Election Officer for any additional verified cost incurred in the process of running this election or for a manual recount this election may require, or for a required runoff election consistent with charges and hourly rates shown on Exhibit "C" for required services.
- F. The Participating Political Subdivisions shall submit this signed contract and pay the County Election Officer a deposit of 80% of the estimated cost to run the said election prior to Friday, March 26, 2021. The County Election Officer shall place the funds in a "contract fund" as prescribed by Section 31.100 of the Texas Election Code.

The Deposit should be delivered within the mandatory time frame to:

Ellis County Treasurer Att. Cheryl Chambers 109 S. Jackson Street Waxahachie, Texas 75165

Made payable to: "Ellis County Treasurer" with the note "for election services" included with check documentation.

The signed contract should be delivered or mailed to:

Ellis County Elections Attn: Jana Onyon 204 E Jefferson Street Waxahachie, Texas 75165

G. The Participating Political Subdivisions shall pay any additional cost and/or remaining final cost of conducting said election or any required runoff elections pursuant to the Texas Election Code, Section 31.100, within 30 days from the date the final billing was received.

III. COST OF SERVICES. See Exhibit "C."

A. All actual shared cost incurred in the conduct of the election will be divided by the Participating Political Subdivisions contracting with the County Election Officer to hold the said election. If one of the Participating Political Subdivisions cancels their election, the full cost of the election will be the responsibility of the remaining Participating Political Subdivisions.



- B. An addendum of Exhibit "C" to the contract shall be provided to the remaining participating Political Subdivisions no later than five (5) business days after receipt of any Political Subdivisions notification of intent to withdraw in writing by Ellis County.
- C. If a Runoff Election is required, all cost will be billed to the Participating Political Subdivisions. Runoff Election will be held on Saturday, June 5, 2021 (subject to changes), if required.

IV. GENERAL PROVISIONS.

- A. Nothing contained in this contract shall authorize or permit a change in the officer with whom or the place at which any document or record relating to the said Election is to be filed or the place at which any function is to be carried out, or any nontransferable functions specified under Section 31.096 of the Texas Election Code.
- B. Upon request, the County Election Officer will provide copies of all invoices and other charges received in the process of running said election for the Participating Political Subdivisions.
- C. If a Participating Political Subdivision cancels an election pursuant to the Texas Election Code, they will not be liable for any further costs incurred by the County Election Officer in conducting the said Election. Notice of a cancelled election should be provided to the County Election Officer as soon as the Participating Political Subdivision has approved it in council meeting.
- D. If any provision of this joint election contract and election services agreement is construed to be illegal or invalid, this will not affect the legality or validity of any of the other provisions. The illegal or invalid provision will be deemed stricken and deleted, but all other provisions shall continue and be given effect as if the illegal or invalid provisions had never been incorporated.
- E. The Elections Administrator of Ellis County, Texas and all of the contracting authorities of all of the participating political subdivisions listed in this joint election contract and election services agreement represent that each has the full right, power and authority to enter and perform this Contract in accordance with all of the terms and conditions, and that the execution and delivery of this Contract has been made by authorized representatives of the parties to validly and legally bind the parties to all terms, performances and provisions set forth in this Contract.



- F. The County Election Officer shall file copies of this contract with the County Auditor and the County Treasurer of Ellis County, Texas (Sec. 31.099).
- G. Neither party shall be deemed to have breached any provision of this contract as a result of any delay, failure in performance, or interruption of service resulting directly or indirectly from acts of God, network failures, acts of civil or military authorities, civil disturbances, wars, energy crises, fires, transportation contingencies, interruptions in third-party telecommunications or Internet equipment or service, other catastrophes, or any other occurrences which are reasonably beyond any party's control. The parties are required to use due caution and preventive measures to protect against the effects of a force majeure event, and the burden of proving that a force majeure event has occurred shall rest on the party seeking relief under this provision. The party seeking relief due to force majeure is required to promptly notify the other parties in writing, citing the details of the force majeure event and relief sought, and shall resume performance immediately after the obstacles to performance caused by a force majeure event have been removed, provided the Contract has not been terminated. Delay or failure of performance, by either party to this Contract, caused solely by a force majeure event, shall be excused for the period of delay caused solely by the force majeure event.
- H. Due to recent concerns, if it is determined by the Ellis County Elections Administrator and the Commissioners Court of Ellis County that the health and safety of the Ellis County employees, poll workers, volunteers, and other people involved in conducting an election would be placed in danger by conducting an election according to the terms of this agreement, then the Ellis County Elections Administrator and Commissioners Court of Ellis Court, at their sole discretion, may elect not to conduct an election for the political subdivision. If Ellis County elects not handle the election of a local subdivision due to health and safety concerns, then Ellis County will provide written notice to the political subdivision with sufficient time for the political subdivision to comply with the Election Code.

 Furthermore, Ellis County will rent the voting equipment, for a reasonable price, to said political subdivision if it chooses to move forward with the election.
- A. All parties agree to comply with Section 2270.002 and Section 2252.152 of the Texas Government Code.



WITNESS BY MY HAND THIS THE _	DAY OF	2021
	Jana Onyon, CERA Elections Administrator Ellis County, Texas	
WITNESS BY MY HAND THIS THE	DAY OF	2021
By:Signature	Printed Name and Title	
Political Subdivision Name: Printed		

Exhibit A



Ellis County, Texas Condado de Ellis, Texas Joint General and Special Elections Elecciónes General y Especial Conjunta May 1, 2021 01 de mayo de 2021 Early Voting Vote Centers Centros de votación adelantada

The below listed Early Voting Vote Centers will be established for any qualified voter with an effective date of registration on or before May 1, 2021. A voter may vote at any of the Early Voting Vote Centers for the Joint General and Special Elections.

Las ubicaciones para centros de votacion anticipada que se enumeran a continuación se establecerán para cualquier votante calificado con una fecha efectiva de registro en o antes del 01 de mayo de 2021. Un votante puede votar en cualquiera de los lugares de votación anticipada para las Elecciónes General y Especial Conjunta.

Early Voting Location Dates and Times:

Ubicación, fechas, y horarios de la votación anticipada:

1. Elections Office (Main Location) 204 E. Jefferson Street Waxahachie, TX 75165

2. Midlothian Conference Ctr (Foyer) 1 Community Circle Dr. Midlothian, TX 76065

3. Palmer ISD Annex Bldg (Portable Bldg) 303 Bulldog Way Palmer, TX 75152
4. Ellis County Sub-Courthouse (Foyer) 207 S. Sonoma Trail Ennis, TX 75119

5. Red Oak Municipal Center (Pitts Rm) 200 Lakeview Pkwy Red Oak, TX 75154

6. *Waxahachie ISD Admin Bldg (BoardRm) 411 N. Gibson Wax., TX 75165 (WISD)

7. *Mt Gilead Baptist Church (Fellowship Hall) 106 Harris St. Italy, TX 76651 (Italy/Milford)

Monday, April 19, 2021 throug lunes, 19 de abril de 2021 hasta	h Friday, April 23, 2021 viernes, 23 de abril de 2021	8:00 AM - 5:00 PM 8:00 AM - 5:00 PM
Saturday, April 24, 2021 sábado, 24 de abril de 2021	MIL	8:00 AM - 4:00 PM 8:00 AM - 4:00 PM
Monday, April 26, 2021 and lunes, 26 de obril de 2021 y	Tuesday, April 27, 2021 martes, 27 de abril de 2021	7:00 AM - 7:00 PM 7:00 AM - 7:00 PM

Last day to register to vote for the Joint General and Special Elections is: Thursday, April 01, 2021.

Último día para registrarse para votar en la Elecciónes General y Especial Conjunta es: jueves, 01 de abril de 2021.

Last day for the Election's Office to receive a Regular or FPCA Ballot by Mail Application: Tuesday, April 20, 2021.

El Último día para que la Oficina de Elecciones reciba una solicitud regular o una solicitud de tarjeta postal federal para votar por correo (FPCA-por sus siglas en inglés) es; martes, 20 de abril de 2021.

Absentee Application (Regular or Federal Postcard) for ballot by mail shall be mailed to:

Early Voting Clerk, 204 E Jefferson Street, Waxahachie, Texas 75165

Or email a scanned copy of signed application to elections@co.ellis.tx.us

Or faxed to 972-923-5194 (If faxed or emailed, then must receive original application within 4 days)

Las solicitudes (Regular o FPCA) de boletas electorales por correo deben enviarse por correo a:

Secretaria de la Votación Adelantada 204 E. Jefferson Street Waxahachie, TX 75165

O por correo eletronico una copia e su aplicación firmada a elections@co.ellis.tx.us

O por fax al 972-923-5194 (Si se envía por fax o correo electrónico, debe recibir la solicitud original dentro de los cuatro días)

**Locations #6-#7 pending if any of the listed Political Subdivisions cancel their Election.

Exhibit B



Ellis County, Texas Condado de Ellis, Texas Joint General and Special Elections Elecciónes General y Especial Conjunta May 1, 2021 01 de mayo de 2021 Election Day Vote Centers Centros de votación el día de las elecciones

Polls open from 7:00 am to 7:00 pm

Horario de votación estarán abiertos de 7:00 am a 7:00 pm

The below listed Election Day Vote Centers will be established for any qualified voter with an effective date of registration on or before May 1, 2020. A voter may vote at any of the Election Day Vote Centers for the Joint General and Special Elections.

Las ubicaciones para centros de voto de dias de votacion se establecerán para cualquier votante calificado con una fecha efectiva de registro en o antes del 01 de mayo de 2021. Un votante puede votar en cualquiera de los centros de votación de dia de las elecciones para las Elecciónes General y Especial Conjunta.

1	ELLIS COUNTY SUB-COURTHOUSE (Foyer) 207 S SONOMA TRAIL	ENNIS, TX 75119
2	ENNIS PUBLIC LIBRARY (Learning Center) 501 W. ENNIS AVE	ENNIS, TX 75119
3	FAITH ASSEMBLY OF GOD CHURCH (Fellowship Hall) 1810 W BALDRIDGE ST.	ENNIS, TX 75119
4	FERRIS PUBLIC LIBRARY (Trussell Mtg Rm) 301 E 10TH STREET	FERRIS, TX 75125
5	MT GILEAD BAPTIST CHURCH (Cafeteria) 106 HARRIS ST.	ITALY, TX 76651
6	FIRST BAPTIST CHURCH-MAYPEARL (Cafeteria) 5744 FM 66	MAYPEARL, TX 76064
7	MIDLOTHIAN CHURCH OF CHRIST (Rear Foyer) 1627 N HWY 67	MIDLOTHIAN, TX 76065
8	MIDLOTHIAN CONFERENCE CTR (Ballroom) 1 COMMUNITY GIRCLE DR	MIDLOTHIAN, TX 76065
9	MOUNTAIN PEAK COMMUNITY CHURCH (Sanctuary) 751 W. FM 875	MIDLOTHIAN, TX 76065
10	GRACE CHURCH OF OVILLA (Flex Room) 519 WESTMORELAND RD	OVILLA, TX 75154
11	PALMER ISD ANNEX BUILDING (Portable Bidg), 303 BULLDOG WAY	PALMER, TX 75152
12	EASTRIDGE BAPTIST CHURCH (Gym), 732 E OVILLA RD	RED OAK, TX 75154
13	RED OAK MUNICIPAL CENTER (Pitts Room) 200 LAKEVIEW PKWY	RED OAK, TX 75154
14	ELLIS COUNTY WOMANS BUILDING (Main Room) 407 W JEFFERSON ST.	WAXAHACHIE, TX 75165
15	FARLEY STREET BAPTIST CHURCH (GYM) 1116 BROWN ST.	WAXAHACHIE, TX 75165
16	PARK MEADOWS BAPTIST CHURCH (Foyer) 3350 N HWY 77	WAXAHACHIE, TX 75165
17	SALVATION ARMY OF ELLIS COUNTY (Cafeteria) 620 FARLEY ST.	WAXAHACHIE, TX 75165
12	* MILEORD COMMUNITY CENTER 109 S MAIN STREET MILEORD TY 76670 (N	Ailford ISD/City/

- 18 * MILFORD COMMUNITY CENTER 109 S. MAIN STREET MILFORD, TX 76670 (Milford ISD/City)
- 19 * ALMA COMMUNITY CENTER 104 INTERURBAN RD ENNIS, TX 75119 (Alma)
- * LIFEPOINT COMMUNITY 201 LOUISE RITTER RD RED OAK, TX 75154 (Pecan Hill)
- 21 * MARVIN ELEMENTARY SCHOOL (CAFETERIA) 110 BROWN STREET WAXAHACHIE, TX 75165 (WISD)

Last day to register to vote for the Joint General and Special Elections is: Thursday, April 01, 2021.

Último día para registrarse para votar en la Elecciónes General y Especial Conjunta es: jueves, 01 de abril de 2021.

Last day for the Election's Office to receive a Regular or FPCA Ballot by Mail Application: Tuesday, April 20, 2021.

El Último día para que la Oficina de Elecciones reciba una solicitud regular o una solicitud de tarjeta postal federal para votar por correo (FPCApor sus siglas en inglés) es: martes, 20 de abril de 2021.

For More Information: Website at www.co.ellis.tx.us/Elections

- OR Contact us at Elections Office 204 E Jefferson Waxahachie, TX 75165 972-825-5195
- OR Facebook.com/EllisCountyElections

^{**}Locations #18-#21 pending if any of the listed Political Subdivisions cancel their Election.

Estimated Cost for May 1, 2021 Joint Election with 28 Political Subdivisions (Estimated Cost Before Cancellations)

Item	Estimated Total Invoiced Cost of Election
Election Day Locations	2
Early voting Locations Election Systems & Software (ES&S) Ballots Cost Estimated	\$1,900.00
Election Systems & Software (ES&S) Ballot Layout Charges Estimated	
	\$3,300.00
Election Systems & Software (ES&S) Ballot Audio Charges Estimated	\$8,200.00
Election Systems & Software (ES&S) Electonic Voting system programing Estimated	\$8,500.00
Election Systems & Software (ES&S) Testing and Coding Ballots Estimated	\$1,350.00
Newspaper Public Notice of Testing of Electronic Voting System	\$400.00
Newspaper Public Notice of Joint Election	\$4,300.0
Precinct Kits for Early Voting and Election Day: Labels, paper, envelopes, supplies, pens, tape, copies for precinct packets and training packets, signs for posting of state required information at polling place	\$1,500.00
Rental of County voting equipment DS200 Machines at \$57.50 each	\$1,897.50
Rental of County voting equipment ExpressVote Terminal Marking Device (ADA) at \$33.25 each	\$5,818.79
Movers Transportation of Voting Equipment 30 Early Voting and Election Day locations Dropped off and picked up after election	\$3,200.00
Voting Places Rental Charges locations	\$2,180.00
Election Day # of Poll workers	8
Election Day: Judges at \$10.50, Alternate Judges at \$9.50, Clerks at \$9.00 Estimated 21 Polling Location on Election day Estimated 87 poll workers, 15 hours on ED, 2 hours training, Judge pickup rees \$25	\$15,550.00
Early voting # of Poll workers	2
Early Voting: Judges at \$10.50, Clerks at \$9.00 at 9 Early Voting Locations Estimated 27 Poll Workers 68reg hours, 3 overtime hours, 2 hours training, Judge pickup fees \$25, Fica, Medicare	\$19,500.00
Absentee Mail Ballots Request	150
Cost for Early Voting mail Ballots for postage and materials for each for ballot mailed	\$3,285.0
Early Voting Ballot Board and Cental Counting Station Workers	\$300.0
WiFi for Early voting and Election Day Laptops	\$860.0
Additional Office Personnel to assist before/during/after the Election and technichians for Early Voting and Election Day, and Election employee accrual overtime hours	\$8,000.0
Technichians Mileage for Early Voting and Election Day Support at polling sites	\$155.0
Estimated Cost of Election Expenses	\$90,196.2
Estimated Election Services Contract 10% Admin Fee	\$9,019.63
Estimated Total Cost of Joint Election	\$99,215.8

(13)

Political Subdivisions estimated cost of contracting with the Elections Department for May 1, 2021 Joint Election (Estimated Cost Before Cancellations)

ENTITY	Voters 1/2021	Estimated Cost
GRAND PRAIRIE	23	\$1,450.00
VENUS	189	\$1,450.00
GARRETT	254	\$2,500.00
ALMA	271	\$2,500.00
MANSFIELD	287	\$2,500.00
BARDWELL	291	\$2,500.00
MILFORD	468	\$2,500.00
PECAN HILL	502	\$2,500.00
CEDAR HILL	526	\$2,5 <u>0</u> 0.00
MAYPEARL	557	\$2,500.00
MILFORD ISD (Includes Hill County)	674	\$2,500.00
OAK LEAF	1161	\$2,500.00
ITALY	1219	\$2,500.00
PALMER	1396	\$2,500,00
FERRIS	1568	\$2,500.00
ITALYISD	1991	\$2,500.00
OVILLA (Includes Dallas County)	3163	\$2,500.00
PALMER ISD	3963	\$2,500.00
MAYPEARL ISD	3984	\$2,500.00
FERRIS ISD (Includes Dallas County)	5799	\$3,400.00
RED OAK	8972	\$4,000.00
ENNIS	10264	\$4,300.00
ENNIS ISD (Includes Navarro County)	15585	\$5,500.00
RED OAK ISD	20774	\$5,900.00
MIDLOTHIAN	23758	\$6,700.00
WAXAHACHIE	25320	\$7,100.00
MIDLOTHIAN ISD	33953	\$9,500.00
WAXAHACHIE ISD	35594	\$9,900.00

As of 1/7/2021 Subject to changes after Politicial Subdivison withdrawal and/or cancel the Election. Revised report with deposit amount and invoice will be given after the deadline to cancel an election has past.



Ellis County, Texas (Condado de Ellis, Texas)

Exhibit D

The following Political Subdivisions will be having an Election on May 1, 2021. Entities will be contracting with the Election's Department to conduct their Election.

City of Alma General Election for the purpose of electing a Mayor and two At-Large Council Members - Vote for 2 City of Bardwell General Election for the purpose of electing a Mayor and two At-Large Council Members – Vote for 2 City of Cedar Hill General Election for the purpose of electing At-Large Council Member Places 1 & 4 City of Ennis General Election for the purpose of electing a Mayor and Commissioner Ward District 1 City of Ferris General Election for the purpose of electing At-Large Alderman Places 2, 3 & 5 City of Garrett General Election for the purpose of electing a Mayor and At-Large Council Member Places 1 & 2 City of Grand Prairie General Election for the purpose of electing At-Large Council Member Place 8 & District 6 City of Italy General Election for the purpose of electing a Mayor and two At-Large Council Members - Vote for 2 City of Mansfield General Election for the purpose of electing At-Large Council Member Places 3, 4 & 5 City of Maypearl General Election for the purpose of electing a Mayor and three At-Large Council Members - Vote for 3 City of Midlothian General Election for the purpose of electing At-Large Council Member Places 5 & 6 City of Milford General Election for the purpose of electing two At-Large Council Members – Vote for 2 City of Oak Leaf General Election for the purpose of electing At-Large Council Member Places 1, 2 & 3 City of Ovilla General Election for the purpose of electing a Mayor and At-Large Council Member Places 2 & 4 City of Palmer General Election for the purpose of electing a Mayor and two At-Large Council Members - Vote for 2 City of Pecan Hill General Election for the purpose of electing At-Large Council Member Places 3.4 & 5. City of Red Oak General Election for the purpose of electing a Mayor and At-Large Council Member Places 1 & 3 City of Venus General Election for the purpose of electing a Mayor and At-Large Council Member Places 1 & 2 City of Waxahachie General Election for the purpose of electing At-Large Council Member Places 4 & 5

Ennis ISD General Election for the purpose of electing At-Large Member of Board of Trustees Places 3, 4 & 5
Ferris ISD General Election for the purpose of electing At-Large Member of Board of Trustees Places 1, 2 & 3
Italy ISD General Election for the purpose of electing two At-Large Member of Board of Trustees – Vote for 2
Maypearl ISD General Election for the purpose of electing three At-Large Member of Board of Trustees – Vote for 3
Midlothlan ISD General Election for the purpose of electing At-Large Member of Board of Trustees – Vote for 3
Milford ISD General Election for the purpose of electing three At-Large Member of Board of Trustees – Vote for 3
Palmer ISD General Election for the purpose of electing three At-Large Member of Board of Trustees – Vote for 3
Red Oak ISD General Election for the purpose of electing At-Large Member of Board of Trustees Places 6 & 7
Waxahachle ISD General Election for the purpose of electing At-Large Member of Board of Trustees Places 3, 4, & 5